TRANSYLVANIAN REVIEW OF SYSTEMATICAL AND ECOLOGICAL RESEARCH

11

The Upper Tisa River Basin

Sibiu - Romania - European Union

2011

TRANSYLVANIAN REVIEW OF SYSTEMATICAL AND ECOLOGICAL RESEARCH

11

The Upper Tisa River Basin

Editors

Doru Bănăduc Bohdan Prots Angela Curtean-Bănăduc

"Lucian Blaga" University of Sibiu, Faculty of Sciences, Department of Ecology and Environment Protection





Ecotur Sibiu N.G.O., Romania

State Museum of Natural History, Lviv, Ukraine



"Lucian Blaga" University of Sibiu, Romania



WWF Danube-Carpathian Programme



Maramureş Museum, Romania



Carpathian Biosphere Reserve, Rachiv, Ukraine

Sibiu - Romania - European Union

2011

Scientifical Reviewers:

John Robert AKEROYD Sherkin Island Marine Station. Sherkin Island - Ireland. Doru BĂNĂDUC "Lucian Blaga" University of Sibiu, Sibiu - Romania. Dragomir COPREAN "Ovidius" University, Constanța - Romania. Angela CURTEAN-BĂNĂDUC "Lucian Blaga" University of Sibiu, Sibiu - Romania. Peter GLÖER Heltingen, Germany. Marian-Traian GOMOIU Romanian Academy, "Ovidius" University, Constanța - Romania. **Oriana IRIMIA-HURDUGAN** "Alexandru Ioan Cuza" University of Iaşi, Iași - Romania. Harald KUTZENBERGER International Association for Danube Research, Wilhering - Austria. Mirjana LENHARDT Institute for Biological Research of Belgrade, Belgrade - Serbia. Peter MANKO Prešov University, Prešov - Slovakia. Letiția OPREAN "Lucian Blaga" University of Sibiu, Sibiu - Romania. **Bohdan PROTS** State Museum of Natural History, National Academy of Science of Ukraine and WWF, Lviv - Ukraine. Erika SCHNEIDER-BINDER University of Land Baden-Württemberg, Rastatt - Germany. Ioan SÎRBU "Lucian Blaga" University of Sibiu, Sibiu - Romania. Viera STRAŠKRÁBOVÁ Slovak Academy of Sciences, Institute of Hidrobiology, České Budějovice - Slovakia. **Teodora TRICHOVA** Bulgarian Academy of Sciences, Institute of Zoology, Sofia - Bulgaria.

Editorial Assistants:

Mihaela ACHIM "Grigore Antipa" National Natural History Museum, Bucharest - Romania. Timur Vasile CHIS Maramureş Museum, Sighetul-Marmației, Romania. Claudiu IUŞAN Rodnei Mountains National Park. Rodna - Romania. Gabriele KUTZENBERGER International Association for Danube Research, Wilhering - Austria. Horea OLOSUTEAN "Lucian Blaga" University of Sibiu, Sibiu - Romania. **Octavian PACIOGLU** Leibnitz-Institute of Freshwater Ecology and Inland Fisheries, Neuglobsow - Germany. Nathaniel PAGE Agricultural Development and Environmental Protection in Transylvania Foundation, East Knoyle - United Kingdom. Vasyl POKYNCHEREDA Carpathian Biosphere Reserve, Rachiv - Ukraine. **Bohdan PROTS** State Museum of Natural History, National Academy of Science of Ukraine and WWF, Lviv - Ukraine. **Eckbert SCHNEIDER** WWF - Auen Institut, *Rastatt - Germany* Nicolae SERBAN-PÂRÂU NGO Ecotur Sibiu, Bucharest - Romania. Cătălina TRIF The Maramures Mountains Nature Park, Vișeu de Sus - Romania. **Editorial Office:**

"Lucian Blaga" University of Sibiu, Faculty of Sciences, Department of Ecology and Environment Protection, Dr. Ioan Rațiu Street 5-7, Sibiu, Sibiu County, Romania, RO-550012, Angela Curtean-Bănăduc (banaduc@yahoo.com, angela.banaduc@ulbsibiu.ro)

ISSN 1841 - 7051

The responsability for the published data belong to the authors. All rights reserved. No part of this publication may be reproduced or transmitted in any form or by any means, electronic or mechanical, including photocopying, recording or by any information storage and retrieval system, without permission in writing from the Editors of *Transylv. Rev. Syst. Ecol. Res.*

IN MEMORIAM

Teodor Nalbant (1933 - 2011)

Born on 18th December 1933 in Constanța, Romania, *Teodor Nalbant* fell in love with the creatures of the sea, due to his father, on the beaches of Mamaia and Constanța. After his family moved in 1939 to Tulcea, he followed the Black Sea with the acquaintance and continuous attraction of the Danube Delta.

His general and college studies took place in the capital city of Bucharest, at the "Titu Maiorescu" Highschool, at Nucet, at the Average Technical School of Fishery, as well as in Târgu Mures at the "Papiu Ilarian" Highschool.

Although his family wished that he follow a medical career, *Teodor Nalbant* preferred to attend the classes of the Biology Faculty at Babeş-Bolyai University, Cluj-Napoca, under the guidance of Sergiu Cărăuşu and Eugen A. Pora among others. His biology studies were completed in 1958 at the Biology Faculty of Bucharest University.

In 1953 he met the greatest ever Romanian ichthyologist, Academician Petru Mihai Bănărescu, who would decisively influence his ichthyologist career. In tandem, this valuable pair wrote more than 40 scientific works over 50 years.

Gifted with a fine sense of comparative observation, *Teodor Nalbant* dedicated himself especially to the study of the taxonomy, systematics, phylogeny and zoogeography of fishes (especially Gobioninae and Cobitidae), obtaining well-deserved national and international recognition in these fields.

After his 1958 graduation, he worked at the Institute of Hydrotechnical Studies and Research, than at the Fishery Research Institute, followed by a period at the National Museum of Natural Sciences Grigore Antipa of Bucharest, and finally at the Romanian Academy Biology Institute of Bucharest.

From 1956, *Teodor Nalbant* published more than 150 scientific works, focusing on marine as well as freshwater fish, both Romanian and exotic species. His contributions regarding the Romanian ichthyofauna were linked to some particulars of the taxonomy, systematics and zoogeography of the Petromyzonidae, Clupeidae, Cyprinidae, Cobotidae and Gobiidae groups. Especially interesting and detailed were also the works regarding the *Sabanejewia* and *Cobitis* groups.

One of his great successes as a researcher was the discovery, in 1965, of a unique phenomenon of migration in the species *Caspialosa pontica*, one that takes place only once every 10–20 years. He remained a prominent researcher on the northern and central Pacific, of the Atlantic and Indian Oceans, as well as of the rivers of Central Africa, Afghanistan, Himalayas, India, Iran, Turkey, Cuba, etc.

From his personal research and co-operation with other fish specialists, he discovered and described numerous new taxa from 24 genera, and 43 species and subspecies.

Among his most important publications one should cite: Fishes of the North-eastern Atlantic and Mediterranean (1984–88), The Catalogue in Four Languages of the Main Fish species of North Atlantic Ocean (1971), The Catalogue in Four Languages of the Fish of Romania (1971), etc.

The name of the genus *Nalbatichthys* dedicated by the American ichthyologist Leonard Schultz in 1967, the subgenus *Nalbantius* described by Maugé and Bauchot (1984), and the species *Schistura nalbanti* described by Mîrza and Bănărescu (1984) represent perhaps the quintessence of the recognition of the professional value of a great Romanian ichthyologist, a professional value maybe surpassed only by his particular need of independence.

CONTENTS

Preface

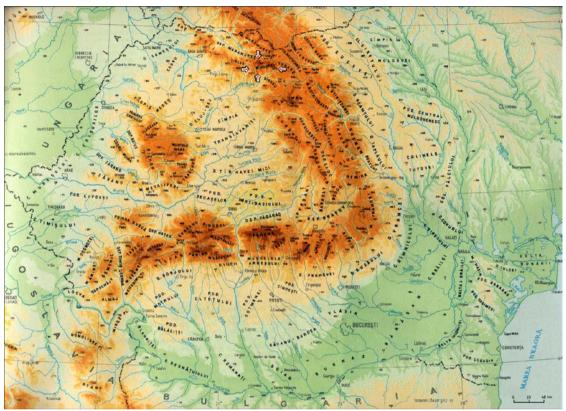
The Editors

Geographical introductary characterization of the upper Tisa River basin (Romania-Ukraine);	
Vasile Timur CHIŞ and Sorin KOSINSZKI	1.
The geological structure of the Maramureş Depression (Maramureş, Romania); Dumitru IŞTVAN	15
Geology and karst geomorphology of the Izvorul Izei area (Maramureş, Romania); <i>Tudor TĂMAŞ, Bogdan MUREŞAN, Diana SAHY, Traian</i> <i>MINGHIRAŞ, Alexandru MUREŞAN</i> and <i>Iuliana VIŞAN</i>	25
Hydrochemical status of streams and rivers of the upper Tysa River basin in the Ukrainian Carpathians; <i>Petro PAPARYHA, Ludmyla PIPASH, Vasyl SHMILO</i> and <i>Anatoly VEKLYUK</i>	47
Ecological and geochemical features of the Rakhiv-Tysianska tectonic zone of the Ukrainian Carpathians; <i>Petro PAPARYHA, Ivan DIORDIAY</i> and <i>Mykola TATSIUK</i>	53
Influence of the alluvial deposits on the soil properties of the floodplain of the foothill current of the river Tysa; Oleg ORLOV and Oksana VOVK	59
The contributions of the botanists Artur Coman and Adám Boros to the knowledge of Maramureş (Romania) area bryophytes - II; Marta BÉRES	65
Peculiarities of ex situ cultivation of <i>Gentiana lutea</i> L. in the Ukrainian Carpathians; Bohdana MOSKALIUK	81

Distribution of endemic and rare vascular plant species in the upper Tysa	
Basin; Tetiana ANTOSYAK and Alla KOZURAK	85.
Habitats suitability of highly invasive plants species in Ukrainian part of the Upper Tysa basin; Bohdan PROTS and Maria SIMPSON	95.
Tendencies of <i>Rhododendron myrtifolium</i> Schott et Kotschy community dynamics in the Ukrainean Carpathian alpine areas; <i>Mykola VOLOSHCHUK</i>	109.
Highland forests of the Carpathian Biosphere Reserve; Myroslav KABAL and Dmytro SUKHARYUK	115.
Primeval forests of the Carpathian Biosphere Reserve: diversity and action plan for their conservation; Dmytro SUKHARYUK	121.
Data on the freshwater molluscs from Romanian tributaries of the Upper Tisa River Basin; Ioan SÎRBU, Zoltan FEHÉR, Peter GLÖER and Monica SÎRBU	127.
Data on terrestrial gastropods from the Vişeu River basin (Upper Tisa River basin, Romania); Voichița GHEOCA	137.
Ecogeographic structure of the Moth fauna (Lepidoptera, Drepanoidea, Bombycoidea, Noctuoidea) in upper Tisa River basin and adjacent areas (Ukraine); <i>Yurii KANARSKYI, Yurii GERYAK</i> and <i>Eugeny LYASHENKO</i>	143.
Autumn diet and trophic relations of juvenile Brown Trout (<i>Salmo trutta</i>), Rainbow Trout (<i>Oncorhynchus mykiss</i>) and European Grayling (<i>Thymallus</i> <i>thymallus</i>) in the Shipot River (Ukraine); <i>Svitlana KRUZHYLINA</i> and <i>Alexander DIDENKO</i>	169.
Ecotopical preferences in brown bear's distribution in the territory of the Carpathian Biosphere Reserve (Ukraine); Yaroslav DOVHANYCH	183.
Maramuresh/Maramureş region stakeholders for nature conservation management: strategic planning (Ukraine-Romania); Bohdan PROTS, Phyllis RACHLER and Taras YAMELYNETS	191.

Preface

Rodna Mountains/Munții Rodnei (47,975 ha) is located in the north of the Romanian Carpathians, in Transylvania-Maramureș regions area, in alpine bioregion. It overlaps the Rodna Mountains National Park, Pietrosu Mare Biosphere Reserve and two Natura 2000 sites ROSCI0125 Rodnei Mountains and ROSPA0085 Rodnei Mountains.



Location of the Rodna Moutains National Park (Badea et al., 1983 - modified).

The importance of this protected area lies in its geology, geomorphology, and numerous endemic or glacial relicts of flora and fauna, natural ecosystems at altitudes between 500 - 2,303 m.

Owing to its remarkable biodiversity and wildlife, the Rodna Mountains area was designated as a Special Area of Conservation (SAC) under the Habitats Directive and also, Special Protection Area (SPA) under Birds Directive, hosting 27 habitats and 25 species of community importance (six of which are priority species: *Ursus arctos, Canis lupus, Callimorpha quadripunctaria, Rosalia alpina, Campanula serrata* and *Pesudogaurotina excellens*), and five habitats are priority habitats: Bushes with Pinus mugo and Rhododendron myrtifolium - 4070*, Species-rich Nardus grasslands, in siliceous substrates in mountain areas - 6230*, Alluvial forest with Alnus glutinosa and Fraxinus excelsior (Alno-Padion, Alnion incanae, Salicion albae) - 91E0*, Active raised bogs - 7110*, Petrifying springs with tufa formations - Cratoneurion - 7220*, and Alpine pioneer formations of the Caricion bicoloris-atrofuscae 7240*).

These mountains harbour more than 7,200 species of flora and fauna, 270 of which are included on Rodna Mountains Red List. The most important nature values (endangered species, ecosystems) are included in four scientific reserves: Pietrosu Mare, Piatra Rea, Corongiş and Bila-Lala (in declaration process). Some vulnerable species which are spreading in Rodna Mountains are valuable species for biodiversity conservation, including brown bear (*Ursus artcos*), lynx (*Lynx lynx*), wolf (*Canis lupus*), Tatra pine vole (*Microtus tatricus -* in Romania present only in Rodna and Maramureş mountains), Carpathian newt (*Triturus montandoni*), *Carabus zawadszkii* (present only in Rodna and Maramureş Mountains), *Cucujus cinnaberinus* (rare in Romania), *Poa granitica disparilis* (present only in Rodna and Făgăraş, Rodna), *Carabus hampei* (present only in Făgăraş, Maramureş and Rodna mountains, and in Someşul Rece), *Hieraaetus pennatus* (rare in Romania), and *Silene nivalis* or Rodna Mountains rush-light (endemic species).

The Rodna Mountains appear as a horst of crystalline layers delimited by deep faults: Dragoş Vodă (to north) and Rodna (to south). There are three crystalline layers: Bretila, Repedea and Rebra. To south, some new volcanic rocks are to be found in the high hills located along the Someşul Mare River.

Sedimentary rocks (Cretaceous and Paleocene) surrounding the massif have been affected by tectonic movements and have stamped the landscape with some particular features. The mountain chain keeps the best traces of Quaternary glaciers. Glacial landscape is well developed on the northern slope where some glacial circuses can be found (Pietrosu, Buhăescu, Negoescu and so on). On the southern slope, the glacial landscape is less impressive: some suspended glacial circuses and snow niches. In the south, the limestone bedrock has made up a karst landscape, with some remarkable caves, such as Izvorul Tăuşoarelor (18 km), Jgheabul lui Zalion, Baia lui Schneider, Cobăşel, Grota Zânelor, and Izbucul Albastru al Izei. There are 26 mountain peaks higher than 2,000 m in the massif.

Different biological studies demonstrate the relevance of the Rodna Mountains from biodiversity point of view, especially by including the Pietrosu Mare site on the tentative list of UNESCO World Heritage Sites for Nature. The process of declaring as a full UNESCO site is ongoing, by collection of data in order to prove that the area is equivalent to an endemogenetic centre for an important constellation of flora and fauna species.

Inspired by the value of the area, the *Transylvanian Review of Systematical* and *Ecological Research* editors, with the support of the Rodna Mountains National Park Administration, have dedicated a first volume of this series to the Rodna Mountains National Park. This scientific volume represents an important step for promoting the nature values of this area, highlighting the relevance of the protected areas as biodiversity hotspots, and invites more and more naturalists to study and discover the mysteries of this wild area.

There is no doubt that these new data will develop knowledge and understanding of the ecological status of this special area, and that they will continue to evolve.

Acknowledgements

The editors would like to express their gratitude to the authors and the scientific reviewers whose work made the appearance of this volume possible, and to the Rodna Mountains National Park Administration, which supported a part of the field work on which a part of the necessary research was based, and also a part of the printing costs of this volume.

GEOGRAPHICAL INTRODUCTARY CHARACTERIZATION OF THE UPPER TISA RIVER BASIN (ROMANIA-UKRAINE)

Vasile Timur CHIŞ * and Sorin KOSINSZKI **

* Maramureș Museum, Natural Sciences Department, Piața Libertății 15, Sighetu Marmației, Maramureș County, Romania, RO-435500, timurcvt@yahoo.com

** Babeş-Bolyai University, Faculty of Geography, Avram Iancu Street 6, Cluj-Napoca, Cluj County, Romania, RO-400089, kosinszki.sorin@gmail.com

KEYWORDS: Romania, Ukraine, upper Tisa/Tysa River basin, demarcation, relief, hydrology, climate, protected areas.

ABSTRACT

The upper Tisa River basin is situated in north-western Romania, Maramureş County, in the Maramureş Depression, and in south-eastern Ukraine, the Transcarpathia Region, in Rakhiv, Tiachiv, Khust and Mizhgiria counties. It thus occupies the largest depression of the Carpathian Mountain range. The surface of the catchment area is approximately 10,354 km², of which 3,381 km² are in Romania and 6,973 km² in Ukraine.

The present work refers to a clearly defined territory, geographically speaking, surrounded by mountains and characterised by a varied landscape, from river flood plains to mountain ridges. The lowest altitude is 157 m above sea level, at the Tisa's exit from the depression, and the highest point is situated in the Rodna Mountains, where the peak of Pietrosul Rodnei is 2,303 m above sea level.

This article presents a brief description of the situation, the delimitation, the landscape, the hydrography, the climate and the protected areas of the upper Tisa River basin.

RÉSUMÉ: Caractérisation géographique introductive du bassin supérieur de la rivière de Tissa (Roumanie-Ukraine).

Le bassin supérieur de la rivière de Tissa est situé au nord-ouest de la Roumanie, dans le département de Maramureş, se superposant sur la Dépression de Maramureş, ainsi que, respectivement, dans le sud-est de l'Ukraine, sur la Région Transcarpatie, le département de Rahiv, Tiaciv, Hust et Mijgiria, donc il se superpose sur la plus grande dépression de la chaîne des Carpates. La surface du bassin est de près de 10.354 km², desquels 3.381 km² se trouvent en Roumanie et 6.973 km² en Ukraine.

L'œuvre ici-bas décrit un territoire nettement individualisé de point de vue physicogéographique, entouré par des montagnes et caractérisé par un relief varié, des plaines basses des rivières aux crêtes montagneuses: le point le plus bas se trouve à 157 m, à la sortie de la rivière de Tissa de la dépression, pendant que le point le plus haut se trouve dans les montagnes de Rodna, le Pic de Pietrosul Rodnei, 2.303 m de hauteur.

Cette œuvre présente une courte description de la position, les limites, le relief, l'hydrographie, le climat et les zones protégées du bassin supérieur de la rivière de Tissa.

REZUMAT: Caracterizare geografică introductivă a bazinului superior a râului Tisa (România-Ucraina).

Bazinul hidrografic superior al Tisei se află în partea de nord-vest a României, în Județul Maramureș, suprapunându-se practic peste Depresiunea Maramureșului și respectiv în partea de sud-est a Ucrainei, Regiunea Transcarpatia, în raioanele Rahiv, Tiaciv, Hust și Mijgiria și se suprapune peste cea mai mare depresiune din lanțul Munților Carpați.

Suprafața bazinului este de aproximativ 10.354 km², din care 3.381 km² se află în România și 6.973 km² în Ucraina.

Prezenta lucrare se referă la un teritoriu net individualizat sub aspect fizicogeografic, înconjurat de munți și caracterizat printr-un relief variat, de la luncile râurilor până la crestele montane. Altitudinea cea mai coborâtă este de 157 m la ieșirea râului Tisa din depresiune, iar cel mai înalt punct se află în Munții Rodnei, Vârful Pietrosu Rodnei 2.303 m.

Această lucrare prezintă o descriere succintă despre amplasarea, delimitarea, relieful, hidrografia, clima și zonele protejate din zona bazinului superior al râului Tisa.

LOCATION

The Tisa River upper basin (Figs. 1a, b) is located in the north-west of Romania (Maramureş County) in the Maramureş Depression and in the south-east of Ukraine, Transcarpatia Region (Rahiv, Tiaciv, Hust and Mijgiria counties).



Figure 1a: Location of the Upper Tisa River basin.

In the studied area, in the upper Tisa River basin, on the right side of this river, in the Dilove locality of Ukraine, is the geographical center of Europe (Fig. 2).

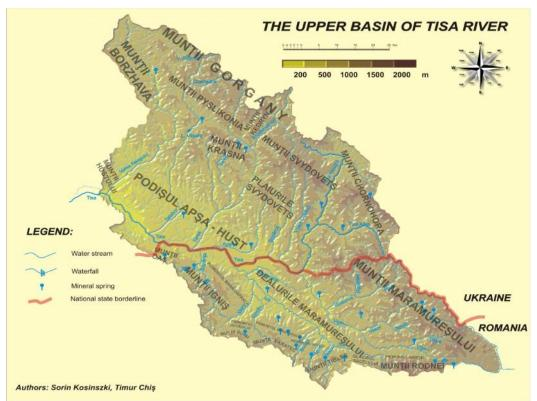


Figure 1b: Location of the Upper Tisa River basin.



Figure 2: The geographical center of Europe.

DEMARCATION

The upper Tisa River basin is bounded from the lowest altitude located on the river Tisa, close to the confluence with Rika, respectively the output zone of the Tisa River from the depression of the Tisa River upper basin, respectively 157 m a.s.l., on the Ukrainian territory. From this point the basin limit follow the watershed limit on the Ukraine territory and climbs in Hustului Mountains (Fig. 3) (Tovsta Peak of 819 m, Tupyi Peak of 878 m), goes down in Lipetk Pass (320 m), here it goes up in Borzhava Mountains (Vodytsia Peak of 1,027 m, Kuk Peak of 1.361 m, Verkh Peak 1.598 m), and goes down in the Volovets'kyi Pass of 974 m, from here the limit rises in the Gorgany Mountains (Hnyla Peak of 981 m, Chorna Ripa Peak of 1,285 m, Vyshkivs'kyi (Toruns'kyi) Pass of 930 m, Mahura Peak of 1,107 m, Vushkivs'kyi Gorgan Peak of 1,439 m, Popadia Peak of 1,740 m, Bert Peak of 1,666 m, Kinets' Gorganu Peak of 1,580 m, Bratkivs'ka Peak of 1,788 m), and goes down in the Yablunyts'kyi Pass of 931 m, from here goes in the Chornohora Mountains (Kukul Peak of 1.539 m. Hoverla Peak of 2.061 m (the highest Ukrainian peak). Turkul Peak of 1.933 m. Chorna Hora Peak of 2,020 m, Vykhid Peak 1,471 m, Stogu/Stih Peak 1,651 m. From Stogu Peak the limit of the basin is separated by the Romanian-Ukrainian actual border and follow the main peak line of the Maramures Mountains (Fig. 4) and of the Civcin/Chyvchyny Mountains through Budescu Mare/Velyca Budyiovs'ka Peak of 1,678 m, Suligu Peak of 1,688 m, Lästun Peak of 1,595 m, Comanu Peak of 1,723 m, Ignăteasa Peak of 1,759 m, and from here the basin limit enters completely on the Romanian national territory, Jupania Peak of 1,853 m, Fântâna Stanchi Peak of 1,725 m, Cornu Nedeii Peak of 1,763 m, Prislop Pass of 1,416 m. From Prislop Pass the basin limit rises on the main crest of the Rodna Mountains (Fig. 5), Știol Peak of 1,611 m, Șaua Gărgălău of 1,907 m, Galațiu Peak of 2,048 m, Laptele Mare Peak of 2,172 m, Negoiasa Mare Peak of 2,041 m, Repede Peak of 2,074 m, Cormaia Peak of 2,033 m, Rebra Peak of 2,119 m, Gropilor Peak of 2,063 m, Bătrâna Peak of 1,710 m, Pietrei Pass of 1,196 m, Muncelul Râios Peak of 1,703 m, Setref Pass of 818 m. From the Setref Pass the limit of the basin is separated by the main crest of the Țibleș Mountains (Fig. 6), Fântânele Peak of 934 m, Ștefăniței Peak of 1,181 m, Pleşcut Peak of 1,039 m, Tibleş Peak of 1,839 m, Arcer Peak of 1,834 m, Stregilor Peak of 1,472 m, Covetelor Peak of 1,227 m, Botiza Pass 980 m, from here the limit follow the main crest of the Lăpuşului Mountains - Măgura Porcului of 1,221 m, Secului Peak of 1,311 m, Văratecului Peak of 1,357 m, Prislop Peak of 1,332 m, Neteda Peak of 1,321 m, Neteda Pass of 1,049 m, from here climb on the main crest of the Gutâi Mountains - Gutâiul Mic Peak of 1,400 m, Gutâi Peak of 1,443 m, Secătura Peak of 1,391 m, Măgura Peak of 1,125 m, Gutâi Pass of 987 m. From the Gutâi Peak the limit follow the main crest of the Igniş Mountains (Fig. 7) - Iezuri Peak of 1,091 m, Vârful lui Ilie Peak of 1,198 m, La Cruce Pass, Breze Peak of 1,253 m, Stedia Pass, Plesca Mare Peak 1,292 m, Stânelor Peak of 1,162 m, Rotunda Peak of 1,240 m, Tribsor Peak of 976 m, Vezeu Peak of 1,027 m, Vârful Mare Peak of 1,044 m, Huta Pass 586 m. From Huta Pass the limit is on the main crest of the Oaşului Mountains, respectively on the national border - Corolea Peak, Piatra Vâscului Peak of 823 m, Geamăna Mare Peak and go down on the Ukrainian territory to Tisa River downstream the confluence with the Rika tributary. (Boar N., 2005; Chiş V. T., 2008, 2010



Figure 3: The Hustului Mountains.



Figure 4: The Maramureşului Mountains; Mihailecu ridge.



Figure 5: The Rodna Mountains; Piatra Albă Peak and Iezer Lake.



Figure 6: The Ţibleş Mountains.



Figure 7: The Igniş Mountains; Brazilor Peak.

RELIEF

The Upper Tisa Basin depression is a clearly individualized territory from the geographical point of view, characterized by a diverse relief, ranging from river meadows to mountain ridges; the lowest altitude is 157 m a.s.l. at the exit of Tisa River from the depression, while the highest lies in the Rodna Mountains, on the Pietrosu Rodnei Peak of 2,303 m (Boar, 2005; Posea et al., 1980; Ardelean et al., 2000). The characteristic relief to the Upper Tisa Basin is extremely diverse, being represented by:

1. Mountains - Maramureş Mountains, Rodna Mountains, Ţibleş Mountains, Lăpuş Mountains, Igniş Mountains, Gutâi Mountains, Oaş Mountains, Hust Mountains, Borzhava Mountains, Gorgany Mountains, Chornohora Mountains, Svydovets Mountains, Krdryn Mountains, Krasna Mountains and Pyslikonia Mountains;

2. Foothills - Borşa Piedmont, Văratec Piedmont, Gutâi Piedmont and Mara-Săpânța Piedmont;

3. Glacises - Săcel Glacis and Vișeu Glacis;

4. Hills - Maramureş Hills (Fig. 8);

5. Plateau - Hust-Apşa;

6. Depressions - Borşa, Vişeu, Ruscova, Bârsana, Vadu Izei, Mara, Rona, Sighet, Yasynia, Chorna, Synevyr Kolochava and Studeniy Mizhgiria;

7. Corridors (Fig. 9) - Vişeu Corridor, Izei Corridor, Tisa Corridor, Shopurka Corridor, Apshytsia Corridor, Teresna Corridor, Tereblia Corridor and Rika Corridor;



Figure 8: Maramureșului Hills.



Figure 9: Tisa Corridor, Plateau - Hust-Apşa, Svydovets Mountains, Gorgany Mountains.

8. Gorges - Vișeu Gorge, Surduc Gorge and Tisa Gorge;

9. Meadows - Tisei Meadow. (Boar, 2005; Chiş, 2008, 2010; Pop, 2000; Posea, Moldovan and Posea, 1980).

HYDROGRAPHY

The Tisa River (Fig. 10) is the main collector and is formed from the union of two rivers - Black Tysa (Chorna Tysa) and White Tysa (Bila Tysa) close to the Rakhiv locality - and drain all the tributaries of the upper Tisa Basin. The most important tributaries of the right side are: Kisva, Shopurka, Apshytsia, Teresva, Tereblia and Rika, and the left side tributaries are Vişeu, Iza and Săpânța (Ujvári, 1972; Bashta and Potish, 2007).



Figure 10: Tisa River.



Figure 11: Tăul Morărenilor Reserve.

The lakes are numerous and are of complex origin.

Glacial: Rodnei Mountains (Iezer Lake, Buhăiescu I, II, III and IV lakes, Repedea Lake); Maramureş Mountains (Tăul Roşu), Chornohora Mountains (Verhne, Mariceika, Nesamovâte, Brebenescul and Breskul), Svydovets Mountains (Apşineț - the bigest (1.2 ha) glacial lake of the area, Dragobratske and Voroseska).

Periglacial: Maramureș Mountains (Vinderel Lake of 0.9 ha), Gutâi Mountains (Tăul Chendroaiei).

Landslide: Tăul Morărenilor (Gutâi Piedmont), Hoteni Lake. (Fig. 11)

Natural dam lake: Gorgany Mountains (Synevyr Lake of 7 ha, is the bigest in the Tisa River upper basin).

Volcanic: Igniș Mountains (Tăul Iezerul Mare).

Anthropical saline lakes: at Ocna Şugatag (Gavrilă, Tăul fără Fund, Roșu), Coștiui and Solotvino.

Carstosaline lakes: at Ocna Şugatag (Vorsing Lake, Alb Lake).

Artificial dam lakes: Runcu Lake, Tereblia Lake.

Lakes formed in place of old meanders or watercourses: are also present on the river Tisa (e.g. Paviscu Pool).

CLIMATE

The climate from the Upper Tisa River Basin is enframed in the moderate temperate continental type, and the relief determines some climate subtypes (mountainous, hilly, depressionary). High mountains protect the region from the cold northern winds, the humid temperate continental climate determining warm summers and mild winters. On winters, thermal inversions may appear, the colder air masses remaining inside the depressions, while on the mountain ridges, the temperature values being slightly more elevated.

The mean annual temperature decreases constantly along with the altitude: Hust (164 m altitude, 8.8°C), Sighetu Marmației (272 m altitude, 8.8°C), Ocna Şugatag (482 m altitude, 6°C), Iasinia (645 m altitude 6.1°C), Borşa (603 m altitude, 6°C), the mountains (up to 1,800 m altitude, 2-0°C, and over 1,800 m altitude, -2°C, on Pietrosul Rodnei).

Rainfall values are high and grow higher with the altitude: in the depressions, multiannual means are 700 mm, increasing to 1,200 mm in Rodna Mountains, Ţibleş Mountains, Igniş Mountains, Gutâi Mountains, Oaş Mountains, Hustului Mountains, Borzhava Mountains, Krdryn Mountains, Krasna Mountains or Pyslikoniaiar Mountains, reaching up to 1,400 mm in Maramureş Mountains, Chornohora Mountains, Svydovets Mountains or Gorgany Mountains.

PROTECTED AREAS

Romania - Maramureş, Maramureş Depression Parks:

Rodna Mountains National Park - Reservation of the Biosphere - 46,339 ha, overlaps a part of the Rodna Mountains. Rodna Mountains National Park belong to Maramureş County (9,798 ha) and Bistrița-Năsăud County (36,541 ha).

Maramureş Mountains Nature Park - 148,850 ha.

Reserves of national interest:

Pietrosul Mare Reserve (Rodna Mountains National Park) - code 2563, mixed, scientific reservation, 3,300 ha, locality Moisei, Borşa, Maramureş County.

Piatra Rea Reserve (Rodna Mountains National Park) - code 2,589, mixed, scientific reservation, 409 ha (in the Law 5/2000 -50 ha), Maramureş County.

Ponorul Izei Reserve (Izvorul Bătrâna) (Rodna Mountains National Park) - code 2562, hydro-geologic, 0.5 ha, locality Moisei, Maramureş County.

Peștera and Izbucul Izei Reserve (Rodna Mountains National Park) - code 2582, speleological, 100 ha, locality Moisei, Săcel.

Vlășinescu Swamp, code 2571, botanical, 3 ha, locality Mara.

Tăul lui Dumitru, code 2572, botanical, 3 ha, locality Baia Mare.

Creasta Cocoșului, code 2577, mixed, 50 ha, locality Mara.

Tătarului Gorges, code 2578, hydro-geological, 15 ha, locality Mara.

Iezerul Mare Swamp, code 2590, botanical, 5 ha, locality Desești.

Cave from Dealul Solovan, code 2593, mixed, 1.02 ha, locality Sighetu Marmației.

Morărenilor Lake, code 2568, mixed, 20 ha, locality Breb-Ocna Şugatag.

Poiana Brazilor Swamp, code 2570, mixed, 3 ha, locality Giulești.

Ronișoara Forest, code 2573, forest, 62 ha, locality Rona de Sus.

Pădurea Crăiască, code 2574, forest, 44 ha, locality Ocna Şugatag.

Pădurea de larice Coștiui, code 2576, forest, 0.71 ha, locality Coștiui.

Cornu Nedeii-Ciungii Bălăsânii, code 2580, mixed, 800 ha, locality Borşa.

Arcer - Ţibleş code 2585, mixed, 150 ha, locality Groșii Tibleşului, Dragomireşti.

Farcău Peak - Vinderel Lake - Mihailecu Peak, code 2586, mixed, 100 ha, locality Repedea, Poienile de Sub Munte.

Poiana cu narcise Tomnatec - Sehleanu, code 2588, mixed, 100 ha, locality Repedea. **Reserves of local interest:**

Tăurile and peat bogs from Hoteni - botanical, 2.51 ha, locality Ocna Şugatag.

Dumbrava Swamp - botanical, 4 ha, locality Dragomirești.

Tăurile Chendroaiei - botanical, 2.46 ha, locality Desești.

Ursoi - geological reservation, locality Vadul Izei.

Mara River - total length 37.6 km, locality Vadu Izei - length 2.4 km, Ocna Şugatag - length 2.9 km, Giuleşti - length 9.4 km, Deseşti - length 22.9 km.

Natura 2000 Sites:

Sites of Community Importance (SCI) – later, will be special areas of conservation (SAC);

Gutâi - Creasta Cocoșului, code ROSCI0089, surface of 693 ha.

Igniş Plateau, code ROSCI0092, surface of 19,602 ha.

Maramureş Mountains, code ROSCI0124, surface of 103,391 ha.

Upper Tisa, code ROSCI0251, surface of 6,392 ha.

Rodna Mountains, code ROSCI0125, surface of 47,965 ha out of which 9,798 ha in the territory of Maramureş County.

Iza Valley and Solovan Hill, code ROSCI0264, surface of 47,684 ha.

Avifaunal Special Protection Area (SPA)

Rodna Mountains, code ROSPA0085, surface of 47,965 ha, out of which 9,798 ha in the territory of Maramureş County.

Ukraine - Transcarpathia Region, Upper Tisa Basin, Rakhiv, Tiachiv, Khust and Mizhgiria counties.

Biosphere Reserves:

Karpats'kyi (Carpathian) Biosphere Reserve, 57,880 ha, consist of the following scattered parts:

- Chornohirs'kyi Masyv
- Svydovets'kyi Masyv
- Marmoros'kyi Masyv
- Kuziys'kyi Masyv
- Uhol's'ko Shyrokoluzhans'kyi Masyv
- Dolyna Nartsysiv (Narcissus Valley)

National Nature Park:

Synevyr National Nature Park, 40,400 ha

Regional Landscape Park:

"Prytysianskyi" Regional Landscape Park (10,331 ha, but only few hundreds hectares within upper Tisa River basin)

Small-scalled Reserve of National Importance:

Apshynets'kyi, 105 ha, hydrological Bradul's'kyi, 1,026 ha, landscape Dibrova, 712 ha, forest Gorgany and Tavpishyrka, 248 ha, botanical Hladyns'kyi, 130 ha, botanical Kamianka Kedryns'kyi, 166 ha, botanical Kernychnyi, 107 ha, botanical Richans'kyi, 2,408 ha, general zoological Stranzul, Zadnia, and Kedryn, 510, botanical Zatinky and Teresianka, 13 ha, botanical

Small-scalled Reserve of Local Importance

Arnika, 9,5 ha, botanical Arshychna, 24.5 ha, botanical Bertianyk, 53.5 ha, botanical Black Tysa (Chorna Tysa), 39 km, ichtiological Chornianskyi derenkovach, 260 ha, botanical Hoverlianka, 2.5 ha, botanical Kantyna Mlaky, 58 ha, botanical Ozirtse Radianski Karpaty, 649 ha, forest Stanislav, 5.3 ha, botanical Ust-Chorna, 13 km, ichtiological Veimutova sosna, 5 ha, forest **Protected Tracts ("zapovidne urochusche")** Dubrovy, 10 ha Mochar, 8 ha

Nature Monuments of National Importance

Dovhyi Potik, 25 ha, botanical Holiatyn Velykyi Yavorets and Obnoha.

Nature Monuments of Local Importance

Andromeda, 6 ha, botanical Apshynets Lake, 2.6 ha, hydrological Big Stone Hill, 5 ha, geological Cave Chertezh, 3 ha, geological Cercis, botanical Gerasheska Lake, 1.35 ha, hydrological Gorodyliv Waterfall, 0.12 ha, hydrological Lypovetske Marime Lake, 0.3 ha, hydrological Menchul-Kvasivskyi, 1.81 ha, botanical Naked Rocks on Tereblia river bank, 5 ha, geological Red Rock, 2 ha, geological Rocks Trostynets, 1.5 ha, geological Rocks, 0,7 ha, geological Rododendron, 2.5 ha, botanical Salty Lakes, 2 ha, hydrological Salty Lakes, 5.2 ha, hydrological Shypit Waterfall Skelia-strimchak, 2.2 ha, geological Stone Salt place, 3 ha, geological Svydovets Rocks, 5 ha, geological Vorozheska Lake, 0.75 ha, hydrological Waterfall Truphanets, 0.37 ha, geological

REFERENCES

- 1. Ardelean G. and Béreş I., 2000 Fauna de vertebrate a Maramureşului, Colecția Universitaria, Ed. Dacia, Cluj-Napoca, România, 378. (in Romanian)
- 2. Boar N., 2005 Regiunea transfrontalieră româno-ucrainiană a Maramureșului, Ed. Presa Universitară Clujeană, România, 294. (in Romanian)
- 3. Bashta A. T. and Potish L. 2007 Mammals of the Transcarpathian region (Ukrain), Lviv, 260.
- Chiş V. T., 2008 Geographical background elements of the Vişeu River basin (Maramureş, Romania), *Transylvanian Review of Systematical and Ecological Research* - The Maramureş Mountains Nature Park, Sibiu, Romania, Curtean-Bănăduc A. et al. (eds.), 5: 1-4.
- Chiş V. T., 2010 Geographical introductary characterization of the Rodna Montains Rodna Montains National Park (Eastern Carpathians, Romania), *Transylvanian Review of Systematical* and Ecological Research - The Rodna Mountains Nature Park, Sibiu, Romania, Curtean-Bănăduc A. et al. (eds.), 9: 1-14.
- 6. Posea G., Moldovan C. and Posea A., 1980 Județul Maramureș, Ed. Academiei Române, București, 1-179. (in Romanian)
- Pop P. G., 2000 Carpații și subcarpații României, Ed. Presa Universitară, Cluj-Napoca, 1-264. (in Romanian)
- 8. Ujvári I., 1972 Geografia apelor României, Ed. Științifică, București, 1- 578. (in Romanian)
- *** The Romanian Law 5/2000 regarding the national territory arrangement section III protected areas, Romania.
- 10. ******* Romanian Urgency Governmental Decree no. 57/2007 regarding the protected natural areas, natural habitats conservation, of the wild flora and fauna, Romania.
- 11. *** The Ukrainian Law regarding the state protected areas, 1999.

THE GEOLOGICAL STRUCTURE OF THE MARAMUREŞ DEPRESSION (MARAMUREŞ, ROMANIA)

Dumitru IŞTVAN *

* "Montana Caving Club", București Boulevard, 28/11, Baia Mare, Maramureș County, Romania RO-430052, montanabm@yahoo.com

KEYWORDS: Romania, Maramureş, Maramureş Depression, geology.

ABSTRACT

This article includes a detailed description of the geological structure of the Maramureş Depression, which is situated in the northern part of the Oriental Carpathians and the first in the depression series forming "The Great Longitudinal Depressionary Alignement" (Sârcu, 1971).

The data in the present work refer to the southern part of the Maramureş Depression (Pienid Unit, Middle Dacides, External Dacides), the post-tectogenetic layer of the Middle Dacides, Miocene molasse deposits (Badenian, Sarmatian, Pannonian) and Miocene volcanic rocks.

ZUSAMMENFASSUNG: Geologische Struktur der Maramuresch Senke (Maramuresch, Rumänien).

Die Arbeit umfasst eine genaue Beschreibung der geologischen Struktur der im nördlichen Teil der Ostkarpaten gelegenen Maramureşch Senke. Sie ist die erste in der Reihe der Senken, im großen, langegestreckten innerkarpatischen Senkengebiet der Ostkarpaten bekannt als "Marele Uluc Depresionar Longitudinal" (Sârcu, 1971).

Die Ausführungen dieser Arbeit befassen sich mit dem südlichen und zwar dem in Rumänien gelegenen Teil der Maramureşch Senke (etwa 30% ihrer Gesamtfläche). Bezug genommen wird dabei auf das Fundament der Maramuresch Senke (Einheit der Pieniden, der mittleren und äußeren Daciden), die posttektonisch-genetische Decke der mittleren Daciden, auf Miocäne Molasse Ablagerungen (Baden, Sarmat, Pannon) sowie die Miocänen, vulkanischen Gesteine.

REZUMAT: Structura geologică a Depresiunii Maramureșului (Maramureș, România).

Lucrarea prezintă o descriere amanunțită a structurii geologice a Depresiunii Maramureșului care este situată în partea de nord a Carpaților Orientali și este prima din seria de depresiuni care alcătuiesc "Marele Uluc Depresionar Longitudinal" (Sârcu, 1971).

Datele din aceasta lucrare se referă la partea sudică a Depresiunii Maramureșului, cea de pe teritoriul României (cca 30% din întreaga suprafață a depresiunii). Aceasta lucrare face referire la fundamentul depresiunii Maramureșului (Unitatea Pienidelor, Dacitele mediane, Dacitele externe), cuvertura post-tectogenetică a Dacitelor mediane, depozite de molasă Miocene (Badenianul, Sarmațianul, Pannonianul) și a rocilor vulcanice Miocene.

INTRODUCTION

The Maramureş Depression, located in the northern part of the Eastern Romanian Carpathians (Sârcu, 1971; Chiş 2008, 2010), is the first of the series of depressions composing "The Great Longitudinal Depressionary Alignement" (Sârcu, 1971).

The data presented deals with the southern part of the Maramureş Depression, on the Romanian territory (around 30% of the entire depression).

The Maramureş Depression is a structural unit that functioned as a active retroarc foreland basin in Upper Cretaceous – Lower Miocene, when the transcarpathic flysch deposits were formed (Zincenco, 1998). Afterwards, Neogene calcareous sandstones were deposited, and then a Neogene island ark calco-alkaline volcanism took place.

MATERIALS AND METHODS

This paper represents the result of over 40 years of geological survey, and it is also based on several papers published on this topic.

RESULTS

1. The basement of the Maramureş Depression

The basement consists of various formations, sometimes outcropping either in the hills and mountains on the border of the depression, or in the neighbouring areas. The Maramureş Depression is crossed by the Tethys Major Suture, which delimits the Internal and the External Carpathians (Săndulescu et al., 1993). The Pienid units are associated with this major suture.

1.1. Pienid Units

The Pienid units include several units assigned to the internal Dacites (Săndulescu et al., 1993).

<u>The Pienid Klippe Belt</u> – the most representative Pienid element, extending from Wien through Slovakia, Poland and Ukraine. In Maramureş the Pienid Klippe Belt passes north of Tisa River to the area north of Sighetu Marmației, where it supposedly leaves Maramureş, crossing south-west on the western ridge of Gutâi Mountains and then south of the mountains, to Poiana Botizii - Strâmbu Băiuț, occurring in the frontal part of the frontal scales of the Botiza Nappe.

<u>*The Botiza Nappe*</u> – crops out in the southern part of the Maramureş Depression, in the Botiza - Dragomireşti area. Two subunits were delimited:

- <u>the frontal scales</u>, with the following complexes individualized: the Puchov Red Marl (Senonian-Paleocene), the Purple Clays (Paleocene - Eocene), the Stripped Clays (Ypresian) and the Secătura Sandstone (Oligocene);

- <u>the main body</u>, containing the Tocila Flysch (Ypresian - Lutetian), the "Hieroglyph Layer" Flysch and the Secu Sandstone (Lutetian - Priabonian). Inside the internal scales of the Botiza Nappe (the Ieud Scale), the stripped clay deposits are also present in the Middle Eocene.

<u>The Kricevo Nappe</u> – is internal to Botiza Nappe and consists of gray clay deposits and interbedded sandstones, marls and limestones of Cretaceous age (Albian - Senonian). It is mostly extended north from Tisa, the only occurrences south from the river being identified by the drilling 4001 at Sarasău (at the depth of 2250 - 2740 m), where it is similar to the findings from drills 4 and 5 from Solotvino (Ukraine) (Săndulescu et al, 1993).

<u>The Băbești - Tiacovo (Teceu) Nappe</u> consists of Triassic and Jurassic limestone sequences associated with ophiolitic alkaline and basic igneous rocks. These rocks are also

supposed to occur under the Săpânța - Teceul Mic area (immediately south of Tiacovo (Ukraine)). These deposits have a more internal position to the Kricevo Nappe and, together with it, are overlapping the metamorphic and sedimentary cover formations assigned to the Bihor unit of the internal Dacites.

The Petrova Nappe is considered the most external unit of the Pienids, corresponding to the Măgura Nappe from the Polish and Slovakian Carpathians (Săndulescu et al., 1993). For a long period it was considered the equivalent of the Botiza Nappe. It consists of three series of flysch deposits:

- the black flysch (Cretaceous-Paleocene) - outcrops at Izvorul Negru (Budești);

- *the Petrova flysch* - "hieroglyph layers" - type flysch with intercalations of red clay (Lutetian - Priabonian) developed between the localities Rona de Sus and Petrova.

- *the Strâmtura sandstone* – sandstone flysch with fluxoturbidity, Priabonian - Lower Oligocene in age, outcropping in the Iza valley and on the ridge separating the Iza and Ronişoara valleys.

The Leordina scale, consisting of the Rozavlea formation (shaly flysch with marls and red clays and black shales (Priabonian - Lower Oligocene)) and of the Voroniciu sandstone (sandstone flysch) of Lower Oligocene age, forms the front of the Petrova Nappe.

1.2. Median Dacites

The Median Dacites are represented by Cretaceous overthrust nappes and basement nappes consisting of several overthrusted units. They occur in large areas in Maramureş and Rodna Mountains and form the basement of the Maramureş depression in the Vişeu valley. From bottom to top, the following units were separated:

1.2.1. <u>The Maramures nappes</u> comprise the following formations:

- <u>Pop Ivan Group</u> (Lower and Middle Precambrian) – consisting of paragneisses, mica and amphibolites, occurs in the Frumuşaua Valley (Crasna Vişeului).

- <u>Bretila Group</u> (Upper Precambrian) – consisting of paragneisses and amphibolites, is known to occur in the Peştilor Valley, Vaser Valley and in the Rodna Mountains (Repedea Valley, Galați Summit, Bistricioara Valley).

- <u>Repedea Group</u> (Ordovician - Lower Carboniferous) – consists of phyllitic and graphite schists with intercalations of black quartzites and crystalline limestone. Includes the epimetamorphic formations from the Rodna Mountains and the Vaser basin.

- <u>Bistra Group</u> (Devonian - Lower Carboniferous) – terrigenous carbonate rocks (dolomites, limestones), sericite - chlorite schists with acidic metatuff intercalations, occurring in the Bistra Valley basin.

- <u>Cimpoiasa Group</u> (Devonian - Lower Carboniferous) consists of sericite - chlorite schists, limestones and dolomites, and occurs in the northern part of Rodna Mountains. It includes several formations (Buhăiescu, Prislopaş, Negoiescu, Gura Fântânii).

- <u>The Permian</u> consists of conglomerates, sandstones and acidic eruptive rocks, and is present on the Repedea Valley (Poleanca) and Mount Pietriceaua (Repedea, Maramureş Mountains).

- <u>The Mesozoic</u> consists of conglomerates, limestones and Triassic dolomites (Pentaia Valley - Repedea, Botizu Valley).

1.2.2. <u>The Sub-Bucovinic nappe</u> consists of the following rock complexes:

- <u>The Vaser Complex</u> (Upper Precambrian - Lower Cambrian) – consisting of micaschists, Gliganu quartzites, manganese quartzites, and intercalations of acidic metavolcanites. It corresponds to the lower part (TG 1) of Tulgheş group and crops out on the median course of the Vaser Valley, downstream of Făina.

- <u>The Cârlibaba - Țibău Group</u> (Lower Carboniferous) – consists of chlorite schists covered by a carbonate complex (limestones and dolomites). It extends from the Țibău Valley through the Vaser source area to Peștilor Valley (Vișeu de Sus).

- <u>The Rebra Unit (Upper Precambrian)</u> – occurs in the Pietrosul Rodnei - Buhăescu Peak area (Rodna mountains), where two formations are separated: *the Inău formation* (at the upper part), consisting of quartz micaschists, graphite quartzites and amphibolites, overlying *the Voşlăbeni formation* (micaschists, quartzites and layers of metamorphic limestones and dolomites).

- <u>The Mesozoic rocks</u> consist of Triassic breccias of Hăghimaş type, sandstones and dolomites (Piciorul Comanului, Piciorul Babei).

1.2.3. <u>The Bucovinic nappe</u> consists of the following structural levels:

- <u>The Tulgheş Group (Cambrian</u>) – composed of three formations: Lower (TG 1) – sericite - chlorite schists; Median (TG 2) – graphitous, with black quartzites, and Upper (TG 3) – vulcanogene - sedimentary, with sulphides. It extends from the upper Țibău basin to the Tâsla Valley (Baia Borsa), Vaser Valley, Bardiu Valley (Poienile de sub Munte).

- <u>Upper Paleozoic</u> – red Permian deposits - purple Verrucano-type quartzitic conglomerates (Repedea Valley, Suligu de Sus Valley).

- <u>Mesozoic</u> – represented by the Lower - Medium Triassic, and possibly Callovian – Oxfordian rocks.

1.3. External Dacites

The external dacites are represented by overthrust nappes consisting of sedimentary formations, mostly flysch-type, associated with alkaline igneous rocks in varying amounts. The External Dacites represent the second suture in the Carpathian area, in addition to the Pienid Unit.

1.3.1. <u>The Black flysch nappe</u> consists of binary black Tithonian - Neocomian flysch (argillaceous shales, sandstone shales, sandstones, limestone breccias, overlying massive ophiolite rocks (pillow basalts, tuffs, dolerites). Two separate formations are associated with the igneous rocks: *the Mihailecu formation* (a sequence of basalts, limestones, jaspers, tuffs and red shales) and *the Vârtop formation* (limestones, limestone breccias, limestones with chlorite intercalations). The Obnuj formation, basically consisting of clays and silts rich in organic matter, was also pointed out.

1.3.2. <u>The Ceahlău nappe</u> has as a characteristic element the Sinaia flysch, the oldest sequence of its kind in the Carpathians. The Ceahlău nappe occurs in the Socol Valley (Poienile de sub Munte) and consists of ternary alternations (sandstones, shales and marls), rarely with intercalations of clays and black marly limestones.

1.3.3. <u>The Corbu formation</u> (Aptian - Albian) consists of sandstones in thick banks and conglomerates with intercalations of marly - argillaceous rocks. At the top of the succession lies a coarse calcareous sandstone with uncharred plant remains (Copilaşu sandstone). The Corbu formation occurs on the slopes of Socol Valley (Corbu, Stogu, Copilaşu) in the Maramureş Mountains.

2. The post - tectogenetic cover of the Median Dacites

The Central - Eastern Carpathian nappes (Median Dacites) are covered in the Maramureş depression by a thick blanket of Paleogene formations which, in some places, overly also the Cretaceous formations.

<u>The Bardău Formation (Vraconian - Cenomanian)</u>, is composed of sandstones, marls, conglomerates and limestone with orbitolines. It occurs in the Pietrosul Bardăului area and along the border with Ukraine, between the upper part of Ștevioara Valley and the upper part of Vaser Valley (Şuligu Mountain, Lostun, Comanu, Ignăteasa).

<u>The Marls with Inoceramus (Turonian - Coniacian)</u> occur in small areas (Zănoaga Hill between Peștilor Valley (Vișeu de Sus) and Cvașnița Valley (Poienile de sub Munte)).

<u>The Vinderelu formation (Barremian - Aptian)</u> is formed by flysch sandstones (feldspathic sandstones, conglomerates, shales) and a characteristic level of conglomerates with Triassic limestones and rocks from the black flysch.

<u>The Cretaceous sandstones and conglomerates (Senonian)</u> are represented by detrital deposits present in the gorges from the lower part of the Vişeu Valley, between Bistra and Valea Vişeului.

<u>The Puchov red marls (Senonian)</u> have a regional extension, from Poland through Slovakia and Ukraine until the Prahova Valley, all along the North - Western and Eastern Carpathians. They occur both in the Carpathian flysch fosse (in the Botiza and Petrova Nappes) and in the post-tectogenetic cover of the Median Dacites (Baia Borşa, between the Novăț and Vișeu valleys, and between the Tâşla and Novăț valleys).

<u>The Paleocene marls</u> are a gray marl and calcareous marl rocks complex with Paleocene microfauna located at the base of the Prislop conglomerates. They occur in the upper part of Vişeu Valley, in the Peştilor Valley (Vişeu de Sus) and Cvaşniţa Valley (Poienile de sub Munte).

<u>The Prislop conglomerates (Lutetian)</u> are conglomerates consisting of metamorphic quartz clasts, micas, limestones and dolomites and even nummulitic limestone blocks. Cretaceous limestone blocks with *Exogyra columba* may also occur. They extend from Vişeu to Poienile de sub Munte (Cvașnița Valley).

<u>The Vişeu formation (Lutetian - Priabonian)</u> consists of marls and gray marly silts with intercalations of nummulitic limestones and microconglomerates. They occur between Vişeu de Sus and Vinului Valley (Vişeu de Mijloc).

<u>The Vaser formation (Priabonian)</u> consists of gray marly silts with rare intercalations of thin calcareous sandstones. Red clays may occur localy. They are located in the area Vişeu de Sus - Bătoaia Valley - Vişeu de Mijloc - Vinului Valley - Cvaşniţa Valley - Bardiu Valley (Poienile de sub Munte). Previously, the Vişeu and Vaser formations were included in a formation called "*The Vaser marls*".

<u>The Valea Carelor formation (Lower Rupelian)</u> consists of clays and clay silts with layers of menilites, disodilic shales, thin sandstones, limestones and calcareous marls. Red clays occur localy. In its northern sector (north of Cvaşniţa Valley), a sandstone complex also occurs in this formation (*The Mentalisa sandstone*). The Valea Carelor formation represents a local and characteristic facies of the Lower Oligocene, its outcrop areas being on the northern Maramureş fosse (the area between Luhei, Bistra and Scorodnei rivers, where poorly laminated black marls occur), in the Poienile de sub Munte - Vişeu area (Cvaşniţa Stream, Peştilor Stream , Vinului Stream, Scrada Stream), and, respectively, in the Baia Borşa – Birţu area (Fântâna stream and Valea Rea Valley from the Cisla basin).

The most typical occurrence of the Valea Carelor formation occupies the upper part of the Iza River (Ișcioara Stream, Repedea Stream, Teilor Stream) and the upper basin of the Bistrița, Valea Largă Valley and Băleasa, left tributaries of the Iza River, with outcrops of black marly clays and disodilic clays, strongly brecciated.

<u>The Birtu Sandstone (Rupelian)</u>, overlaying the Valea Carelor formation, is a sequence of approx. 200 - 600 m thick curbicortical micaceous sandstones and limestones in 0.2 to 2.0 m thick beds, with thin intercalations of clays and marls. It occurs in the upper part of Vişeu Valley, at Borşa, and on the lower part of Valea Morii Valley (Vişeu de Jos).

<u>The Valea Morii formation (Rupelian)</u> is located between the Birţu sandstones and Borşa sandstones and is composed of gray clays and marls, brown or blackish limestones with menilite intercalations and micaceous or calcareous sandstones. It covers large areas in both the Vişeu and Iza river basins.

<u>The Borşa Sandstones (Upper Oligocene - Lower Miocene)</u> consists of a stack of 1,000 - 1,500 m thick massive micaceous sandstones and microconglomeratic varieties. It occupies large areas on Iza Valley (the upper part), Vişeu Valley (from Rădeasa Gorge, between Vişeu de Sus and Moisei and between Vişeu de Jos and Leordina). In the northern part of the basin, they cover the marly and marly-sandstone formations from the Vişeu and Iza river basins (right side). The Borşa Sandstones generally have a uniform development and a relatively monotonous appearance all along their area of occurence. They consist of hard gray sandstones with micas in decimetric and often metric layers, with fine, medium and rarely coarse granulation, with argillaceous and calcareous cement.

The sequence of Paleogene deposits ends with the <u>Upper marly sandstone</u> <u>formation</u>, in sedimentary continuity over the Borşa Sandstones. Based on nannoplancton studies (Dicea et al., 1980) places this formation in the NN_2 zone with *Discoaster druggi*, in the Lower Miocene.

3. Miocene molasse deposits

3.1. Badenian

The Badenian rocks are discordantly overlying Paleogene deposits. They are strongly folded and consist of a sequence of sandstones and marls with intercalations of finer dacitic tuffs at the top and coarser at the base. Within these deposits Antonescu et al. (1979) separated the following formations: a) tuffs and tuffaceous marls with globigerines; b) the breccia formation with salt rock, c) the marly sandstone formation.

a. <u>The formation of tuffs and tuffaceous marls with globigerines</u> (correlated by Antonescu et al. (1979) with the Dej Tuffs), shows quite large variations in thickness and facies in its various areas of occurrence. In the region north of Iza Valley, the formation has a thickness of around 100 m. Good outcrops of this sequence occur in two of the tributaries of Caselor Valley (Bârsana), in Țiganului Creek (Coștiui) and in right side of the Coștiui stream.

South of Iza Valley, the formation of tuffs and tuffaceous marls with globigerines shows variation both in thickness and in lithological constitution.

b. <u>The breccia formation with salt rock</u> is composed of a complex of heterogeneous layers, with frequent directional facies changes and deposits with varied lithology: breccias, marls, sands, sandstones, salt rock, gypsum and tuffs. North from the Iza Valley, a complete sequence can be seen in the Coştiui - Rona de Sus area. Over the open tuff on the left side of the Coştiui Stream are a series of brecciated gray marls with white salt efflorescences, with two small salt rock massifs (in drilling 1,011 C.S.G. Vadu Iza, salt rock is 334 m thick) and some lenticular intercalations of fibrous white gypsum and gypsiferous sandstones. The sequence continues with a series of approx. 175 m of plastic purple marls with extremely

rare limonitic yellow sands and red tuffs in centimetric layers. Towards the top, the marls are hard and compact, often with conchoidal fractures and contain 3 - 5 cm intercalations of gray calcareous sandstones. All the succession contains white salt efflorescences at various levels. The marls are overlain by 50 - 75m of fine greenish and gray tuffs, outcropping on the ridge between Coştiui and the Ronişoara Stream (*Picuiul Tuff*). On top of this is a series of 150 - 175 m thick gray marls, tuffaceous, sandy and sometimes brecciated, with frequent fragments of red and green clays and calcareous sandstones (Eocene age), lenticular layers of coarse yellow tuffs and two decimetric intercalations of yellow limestones with *Litothammnium*.

In the area delimited by the Porcului Valley, Năneşti and Bârsana (Bradova, Cerbova streams, etc.), the breccia formation with salt rock turns laterally into a marly sandstone series 400 m thick, composed of yellow sandstones, micaceous, brittle, with frequent medium hard millimetric coal levels and with intercalations (or alternations) of gray, yellow and purple marls. This sandstone series is covered by the Picuiul Tuff (50 m), which is directionally correlated with the tuffs intercalated in the breccia formation with salt rock from Coştiui and Rona de Sus, respectively with the tuffs from the Hotarului Valley (Bârsana), which are overlain by gray marls with salt efflorescences.

c. <u>The marly sandstone formation (Sasului Valley - Săliştei Valley formation)</u>. The deposits which succeed the last of breccia formations with salt rock do not have the characteristic facies of the shales with radiolarians known in the Carpathian avantfosse area and in the Transylvanian depression. Most authors agree that the shale deposits with radiolarians have their stratigraphical equivalent in the deposits situated immediately above the breccia with salt rocks, in our case the marly sandstone formation.

The base of the marly sandstone formation, studied in very good outcrops, predominantly consists of medium hard yellowish, calcareous and micaceous sandstones in decimetric and rarely in metric banks, with subordinate intercalations of gray - yellow and gray - purple marls in plates. Both marls and especially sandstones often present impressions of uncharred plants, millimetric coal intercalations or even lenses of coal. North from the Iza River, the above described rocks are overlain by a 50 m sequence of fine to medium grained, gray - yellow and greenish tuffs (*the Vârful Ascuțit Tuff*), with lenticular development. The tuffs occur on the left side of the Iza river, at Oncești, towards west and north through Porcului Valley, Sălişte Creek, Vârful Ascuțit and and from here to the east until the left side of the Sălişte Creek (left tributary of Ronişoara Valley), where it thins out.

The second level of the marly sandstone formation is predominantly marly, consisting of plastic gray marls, with cutting edges and thin sandstone intercalations. On the bottom of this level, in the right side of the Sălişte Creek at the confluence with Iza (at Vad), a sandstone packet, 30 to 40 m thick, can be distinguished.

The marly sandstone formation is the lithostratigraphic equivalent of the shales with radiolarians and marls with *Spiralis* from the Subcarpathian area.

3.2. Sarmatian

Sarmatian deposits have a continuity of sedimentation over the Badenian deposits, usually filling some synclines. Within the Sarmatian, Antonescu et. al. (1980) separate by cartographic methods the following formations: a) the marly formation, b) the conglomerate formation, c) the marly sandstone formation.

a.<u>The marly formation</u>. This formation includes an 80 to 100 m succession of plastic gray and yellow sandy marls in plates, with intercalations of sequences of gray calcareous and micaceous sandstones, occurring in 2 - 3 cm thick slabs. The separation of these subjacent Badenian deposits was based on their microfaunistic content, marked by the presence of *Anomalinoides dividens*; based on this, they were assigned to Lower Sarmatian (Volhinian). In the Remeți area, this formation is intercalated with the Remeți Dacitic Tuff, 40 - 50 m thick, with a significant westward extension.

b. <u>The conglomerate formation (The Crăciunești - Văleni conglomerate)</u>. With a maximum thickness of 75 m, it has good outcrops in the Sălişte Creek and in a small left tributary of the Tisa River, south of the railway barrier at Crăciunești. The deposits consist of a sequence of gray conglomerates, yellow sandy marls and yellow sandstones. Conglomerates with well rounded clasts consist of yellow sandstones and coarse tuff fragments with a sandy matrix. Where they occur, these conglomerates are a good lithologic marker.

c. <u>The marly sandstone formation</u>. In its few outcrops located between Rona de Sus and Crăciunești, the formation is composed of soft plastic gray - yellow and yellow marls, with white sulphate efflorescences.

In the area north of the Iza River (Rona de Sus - Crăciunești), the marly sandstone formation covers conglomerates, where they occur, or, in their absence, they lie over the sandstones from the top of the marly sandstone formation (Valea Cosăului formation).

In areas south of the Iza river, the marly sandstone formation consist of an alternation of sandy micaceous purple and gray marls, and yellow sandstones. The marly sandstone formation (Valea Cosăului formation) was also separated in this area. Its best outcrops are on the right side of the Cosău Creek, between Ferești and Călinești, and it represents the lithostratigraphic equivalent of the marly formations and partly of the conglomerates from the Rona de Sus area. It consists of yellow and purple brittle micaceous sandstones and sands with intercalations of gray and purple marl, with cutting edges, in centimetric layers.

3.3. Pannonian

The Pannonian deposits, the last of the Miocene sedimentary cycle, unconformably cover the Sarmatian formations. These variably thick deposits include mostly grayish marls, but also thin sandstone intercalations with bivalve fragments, and sand intercalations with crossed stratification. These deposits occur especially in the marginal area of the Maramureş Depression (at the springs of Mara Valley, Agriş, Botiza).

4. Miocene volcanic rocks

4.1. Miocene dacitic Tuffs

The dacitic tuffs, named "the Bârsana dacitic pyroclastic complex" have a large extension in the Badenian formations that form the molasse filling of the Maramureş Depresion. They are well developed in the localities Ocna Şugatag, Bârsana, Ieud, Săliştea de Sus, Vadu Izei and Coştiui and consist of pyroclastic tuff deposits, secondary flows of ash and pumice, sedimented in a marine environment which favoured the zeolitisation process - especially of the fine tuffs.

In the Sarmatian, the so called "Remeți dacitic pyroclastic complex" is represented in the Remeți area. It consists of lapillic tuffs, coarse and fine tuffs which include clasts of pumice stones and volcanic glass. This complex is almost 8 km long, and has a a thickness of 5 - 25 m.

4.2. The volcanic rocks from Dragomirești - Săliștea de Sus

A volcanic-sedimentary formation was identified between these two localities, on the right slope of the Iza Valley, situated at a distance of around 10 km from the magmatic massives of Văratec-Botiza, Țibleș or Toroiaga. This formation is over 150 m thick in Cetățelul Hill and consists of pyroclastites (lapillic tuffs) alternating with epiclastic rocks. The andesitic rocks occurring in its upper part seem to be the remains of an extended flow. Its elements (lithic lapilli or clasts) consist of andesites with hornblende and biotite, or andesites with hypersthene and augite.

4.3. The Toroiaga-Ţiganu intrusive structure

According to Zincenco (1998), the intrusive rocks from Baia Borşa belong to the oriental arch of post-collisional Upper Miocene magmatites. The intrusive pack consists of the following rock types:

- quartz andesites with biotite and hornblende from Novicior (the oldest);

- andesites with hornblende and biotite from Toroiaga;

- quartz diorites with hornblende ± pyroxene from Secu-Novăţ;

- quartz andesites with biotite and hornblende from Vertic;

- and esites with hornblende \pm biotite \pm pyroxene \pm quartz from Piciorul Caprei.

The subvolcanic structure Toroiaga-Țiganu, oriented NW-SE, is 12 kilometers long and has a width of 4 kilometers in its north-western part and up to 1.5 kilometers in its southern part. South of this massif, the intrusions occur as sills, dykes or small isometric intrusions consisting of pyroxenic andesites "of Arşiţa", which are considered the most recent intrusive rocks from the area.

4.4. The intrusive rocks from **Ţibleş** Mountains

The subvolcanic-plutonic structure from Tibleş is placed on a NW-SE alignment, 6 kilometers long and 2 kilometers wide. The main body predominantly consists of Tibleş quartz monzodiorites - monzogabbros with pyroxenes and hornblende. The basaltic pyroxenic andesites from Arcer form the border of the main body. NW from the main intrusive structure lays the dome of Tomnatec dacites and the dacitic bodies from the springs of Biacului Valley. On the main ridge of the massif (Gropii Peak, Stegioara Peak) and towards the Calului Valley (Baicului Valley affluent) intrusive bodies of diorites and porphyry quartz microdiorites also occur.

4.5. The Neogene eruptive rocks from the northern part of the Lăpu ului Mountains

Between Budești - Glod and Botiza, the main ridge of the Lăpușului Mountains is composed of eruptive rocks belonging to the Cavnic - Jereapăn Pannonian andesitic complex. Inside this effusive complex several rock types were separated: Măgura Mare pyroxenic andesites, Vârfu Dealului pyroxenic andesites, Izvorul Negru microporphyric pyroxenic andesites, Prislop basaltic pyroxenic andesites, Scărișoara Peak - Botiza pyroxenic andesites, Chicera basaltic pyroxenic andesites and Grohote glassy basaltic pyroxenic andesites. In its northern part, the effusive ridge is bordered by numerous intrusions extending from Bude ti, through Glod and Poienile Izei up to Botiza. The rocks have a large petrographic variety: basalts (Oan ei Valley - Bude ti), diorites, microdiorites, basaltic andesites and andesites (Glod - Botiza), quartzitic andesites (Botiza), quartz monzodiorites (Rugului Spring, Gurguiatu - Botiza), microgranodiorites and dacites (Botiza).

4.6. The Neogene eruptive rocks from the Gutâi Mountains

This is the largest area occupied by Neogene eruptive rocks from Maramure . The volcanic products are of Pannonian age and are separated in several complexes.

<u>The andesitic complex of Firiza</u> is only represented by the dacites with hornblende and pyroxenes from Breze.

<u>The andesitic complex of Săpân</u> \Box_a occupies the largest surface. This complex includes the petrographic varieties: Valea Rea basaltic pyroxenic andesites (in the Bradului Peak area), Runcu - Tur pyroxenic andesites, Piatra S pân ei pyroxenic andesites, Vârfu Fe ii (S pân a) pyroxene \pm hornblende and quartz andesites, and Vârfu V carului basaltic pyroxenic andesites. The sill intrusions from the Reme i - Agri area (basaltic andesites with pyroxene \pm olivine), the intrusions of basaltic pyroxene andesites and quartz andesites with pyroxenes and hornblende from Neresen (Reme \Box i) belong to the same complex

<u>The Rotunda - Vârfu Bradului andesitic complex</u> occupies smaller areas at the springs of S pân a Valley and Brazilor Valley and comprises the following petrographic varieties: Ml ci pyroxenic andesites, Brazilor Valley basaltic pyroxenic andesites, Vârfu Stânilor pyroxenic andesites, and Vârfu Bradului pyroxenic andesites with amphiboles.

<u>The Igniş-Mara andesitic complex</u> was formed on the present-day upper course of the Mara river and comprises the following varieties: Pod Cire basaltic pyroxenic andesites, Vârfu Pietrii andesites with pyroxenes \pm hornblende \pm quartz, and Igni -Mara pyroxenic andesites, the most frequent variety.

The volcanic activity ended in this sector with local extrusive manifestations, forming the volcanic domes of Braga (pyroxenic andesites with hornblende, quartz and biotite), Ple ca Mare (dacites with quartz, biotite and pyroxenes) and Gutâi (andesites with pyroxenes, hornblende, biotite and quartz - the youngest eruptive rocks).

ACKNOWLEDGMENTS

We thank the *Transylvanian Review of Systematical and Ecological Research* scientifical series editorial board for the suggestions and the needed translation of this paper in English and for the German abstract translation.

REFERENCES

- 1. Berza, T., Ianc, R. and Bratosin, I., 1984 Andezitele piroxenice de Ar i a un tip distinct de magmatite neogene din regiunea Baia Bor a (Mun ii Maramure ului). *Dări de Seamă ale Inst. de Geologie și Geofizică*, 68 (1): 47-57 (in Romanian).
- 2. Chi , V. T., 2008 Geographical background elements of the Vi eu River basin (Maramure , Romania). *Transylvanian Review of Systematical and Ecological Research*, 5: 1-4.
- Chi, V. T., 2010 Geographical introductary characterization of the Rodna Montains Rodna Montains National Park (Eastern Carpathians, Romania). *Transylvanian Review of* Systematical and Ecological Research, 9: 1-14.
- 4. Dicea, O., Du escu, P., Antonescu, F., Mitrea, G., Botez, R., Donos, I., Lungu, V. and Moro anu, I., 1978 – Contribu ii la cunoa terea stratigrafiei zonei Transcarpatice din Maramure . *Dări de Seamă ale Institutului de geologie şi geofizică*, LXV: 21-85 (in Romanian).
- 5. S ndulescu, M., Visarion, M., St nic, D., St nic, M. and Atanasiu, L., 1993 Deep structure of the inner Carpathians in the Maramure -Tisa zone (East Carpathians). *Romanian Journal of Geophysics*, 16: 67-76.
- 6. Zincenco, D., 1998 Studiul metalogenetic al z c mintelor stratiforme de pirit Zn-Pb-Cu din mun ii Maramure ului. *Teză de doctorat, Universitatea București* (in Romanian).
- 7. S.C. IPEG Maramure and S.C. Prospec iuni S.A., 1999 Sinteza datelor geologice, geochimice i geofizice din aria mun ilor Oa -Gutâi- ible (in Romanian).

GEOLOGY AND KARST GEOMORPHOLOGY OF THE IZVORUL IZEI AREA (MARAMURE, ROMANIA)

Tudor TĂMAȘ*, Bogdan MUREȘAN **, Diana SAHY ***, Traian MINGHIRAȘ *****, Alexandru MUREȘAN **** and Iuliana VIȘAN *

* Department of Geology, Babe -Bolyai University, M. Kog Iniceanu 1, 400084 Cluj-Napoca, Romania, and "Emil Racovi "Institute of Speleology, Clinicilor 5-7, 400006 Cluj-Napoca, Romania, tudor.tamas@ubbcluj.ro, bogdanmontana@yahoo.com, iuliana.visan@iser-cluj.org

** Department of Geology, Babe -Bolyai University, M. Kog Iniceanu 1, 400084 Cluj-Napoca, Romania

*** Department of Geology, University of Leicester & NERC Isotope Geosciences Laboratory, British Geological Survey, Keyworth, Nottingham, NG12 5GG, UK, dihy@bgs.ac.uk

**** North University, Dr. Victor Babe 62A, 430083 Baia Mare, Romania, murialex@gmail.com

***** Montana Caving Club, Prof. Dr. Victor Babe 13/31, 430092, Baia Mare, Romania, montanabm@yahoo.com

KEYWORDS: geology, lithology, contact karst, caves, Izvorul Izei, Rodnei Mountains, Romania.

ABSTRACT

Karst landscape in the Izvorul Izei area (NW Rodnei Mountains) developed on an approximately 40 m thick Upper Eocene limestone succession, which was deposited over the Upper Precambrian crystalline rocks of the Rebra series and is overlain by Oligocene black shales and sandstones. Uplift of the Rodnei Mountains and subsequent erosion have exposed the carbonate rocks over a large part of our study area. However, these extensive exposures of limestone appear to be relatively poor in exokarst landforms, which are restricted to few gorge sectors, cliffs, several isolated occurrences of karren and alignments of karst depressions in the vicinity of lithologic contacts. The presence of impervious rocks above and below the limestones appears to be the main controlling factor behind the distribution of karst landforms in the area. Karst depressions are concentrated along the contact between the carbonate rocks and the overlying Oligocene units and generally drain small allogenic streams. The main underground drainage, the Iza - Izvorul Izei karst system, developed close to the contact between the limestones and the underlying crystalline rocks. It is believed that this underground drainage also collects most of the water drained through the depressions identified at the surface. The upper and lower ends of the Iza - Izvorul Izei system are accessible through two caves that have been the object of intense exploration and surveying during the past 12 years. Their collective length is now over 5 km, however a direct connection between the two caves is yet to be discovered. Izvorul Izei area appears to be a typical contact karst. On one hand, the juxtaposition of permeable and impermeable lithologies has facilitated the development of an extensive underground drainage and corresponding surface landforms, and on the other hand the distribution of karst depressions and the caves themselves provide and ideal opportunity to study tectonic and lithologic features that are otherwise not detectable in the surface outcrops available in the area.

RÉSUMÉ: La géologie et la géomorphologie du karst de la zone Izvorul Izei (Maramure , NO des Monts Rodnei, Roumanie).

Le terrain karstique de la zone Izvorul Izei (Nord-Ouest Monts Rodnei) a été formé sur une séquence calcaire d'âge Eocène supérieur, d'environ 40 m d'épaisseur. Les calcaires sont déposés sur les roches cristallines du Précambrien supérieur de la série de Rebra et sont partiellement couverts par des argiles noires et des grès Oligocène. Bien que des roches carbonatées sont exposés sur une grande superficie de la zone étudiée, les phénomènes exokarstiques sont relativement rares. Ils sont limités à un secteur de gorges et des murs de calcaire, des apparitions sporadiques de lapiés et des alignements de dolines et ponors le long des contacts lithologiques. La présence de roches imperméables près de calcaires est le principal facteur de contrôle de la distribution des phénomènes karstiques. Les dépressions karstiques sont concentrés le long du contact entre les calcaires et les roches Oligocènes, et ils drainent des petits ruisseaux d'eaux allogéniques. Le drainage souterrain principale de la zone, le système karstique Iza - Izvorul Izei, a été formée principalement au niveau du contact entre les calcaires et les roches cristallines du Précambrien supérieur. Même si les deux grottes, situées à l'extrémités du système karstique, explorées et cartographiées les 12 dernières années, ont une longueur totale de plus 5 km, le lien entre eux n'a pas encore été trouvé. Nous supposons que ce système karstique collecte l'eau de ruisseau Sterpu et aussi l'eau infiltrée a travers les dépressions karstiques (ponors et dolines) de la surface du bassin d'alimentation. La zone Izvorul Izei se caractérise par un karst de contact typique. D'une part, le chevauchement des roches karstifiables et roches imperméables a facilité le développement des formes exokarstiques et d'un important drainage souterrain. D'autre part, la localisation et la distribution de dépressions karstiques et des grottes sont idéales pour l'étude des caractéristiques de la structure, la tectonique et la lithologie, qui ne peuvent pas être observés dans les affleurements de surface.

REZUMAT: Geologia i geomorfologia carstului din zona Izvorul Izei (jud. Maramure , NV Mun ilor Rodnei, România).

Relieful carstic din zona Izvorul Izei (NV Mun ilor Rodnei) s-a format pe o secven calcaroas de aproximativ 40 m grosime, de vârst Eocen superioar . Calcarele sunt depuse peste rocile cristaline de vârst Precambrian superioar ale seriei de Rebra i sunt par ial acoperite de argile negre i gresii Oligocene. De i rocile carbonatice sunt expuse la suprafa pe arii extinse din zona studiat, aceasta este relativ s rac în fenomene exocarstice, care se restrâng la un sector de chei i câtiva pere i calcaro i, la apari ii sporadice de lapiezuri i la aliniamente de doline i ponoare de-a lungul contactelor litologice. Prezen a rocilor necarstificabile în apropierea calcarelor este principalul factor de control al distribu iei fenomenelor carstice. Depresiunile carstice se concentreaz de-a lungul contactului dintre calcare i rocile Oligocene i dreneaz mici cursuri de ap alogen . Principalul drenaj subteran al zonei, sistemul carstic Pe tera Iza - Pe tera Izvorul Izei s-a format în mare parte la contactul dintre calcare i rocile cristaline. Cu toate c cele dou pe teri de la capetele sistemului carstic, explorate i cartate în ultimii 12 ani, au o lungime cumulat de peste 5 km, leg tura dintre ele nu a fost înc g sit . Presupunem c acest sistem carstic colecteaz, în afar de apele pârâului Sterpu, i apa infiltrat prin depresiunile carstice (ponoare i doline) de la suprafa a bazinului de alimentare. Zona Izvorul Izei se caracterizeaz printr-un carst de contact tipic. Pe de o parte, suprapunerea rocilor carstificabile i necarstificabile a facilitat dezvoltarea formelor exocarstice i a unui important drenaj subteran. Pe de alt parte, localizarea i distribu ia depresiunilor carstice i a pe terilor sunt ideale pentru studiul unor caracteristici de structur, tectonic i litologie care nu pot fi observate în aflorimentele de la suprafa .

INTRODUCTION

The Rodnei Mountains National Park is the largest national park in the northern Eastern Carpathians. The main purpose of the park is the conservation of natural habitats and biological diversity (APNMR, 2010), but it also includes several isolated karst areas classified as nature reserves. Two of these, the "*Ponorul Izei Nature Reserve*" and the "*Peştera şi Izbucul Izei Nature Reserve*" (APNMR, 2010) are situated in the NW corner of the Rodnei Mountains and include a significant proportion of the karst landscape in our study area. 33 of the ca. 50 caves discovered so far in the Izvorul Izei karst area are included in the two nature reserves.

The karst rocks from the area, consisting mostly of Upper Eocene (Priabonian) limestones, form a continuous band, approximately 10 km long and up to 3 km wide (Fig. 1), oriented SW - NE, from S cel (Maramure county) to the northern slopes of B trâna (1710 m) and Tarni a B trânei (1762 m) summits at the western part of the Rodnei Mountains ridge.

Hydrographically, the whole area is tributary to the Tisa River Basin, through two main water courses: the Iza River, draining most of the karst area, and the Drago Valley, which collects waters from the south-eastern corner of the study area. (Fig. 1). One of the tributaries of the Drago Valley, the Sterpu stream, originates under the B trâna summit and is captured underground at "Ponorul B trânei", the entrance to the Iza Cave (Fig. 1, 2). The water resurfaces at Izvorul Albastru al Izei (*The Blue Spring of Iza*), or shortly Izvorul Izei (*Iza spring*) in the hydrographic basin of the Iza river.

The Iza - Izvorul Izei system is the main underground drainage of the area. The drainage is about 2.2 km long as the crow flies and collects most of the surface water of the studied perimeter through ponors and caves. Two longest caves in the area belong to this underground drainage: Iza Cave (4.4 km), and Izvorul Izei Cave (0.9 km), near the Izvorul Izei spring. So, it is not surprising that previous studies were mostly concerned with exploration, survey and scientific documentation of these two caves (Viehmann et al., 1979; Sârbu, 1985). However, their possible links with the outside morphology, lithology and hydrology were marginally addressed (Viehmann et al., 1979, 1981; Silvestru and Viehmann, 1982; Iurkiewicz, 2010).

The present paper compiles published and unpublished data obtained in the last 12 years on the Izvorul Izei karst and adds a detailed survey of both karst and lithology at the surface and in the caves. At the beginning of our studies, the only maps we were aware of were the one of Viehmann et al. (1979) and the geologic map 1:50000 (Kräutner et al, 1982). We have mapped all karst features (karren, dolines, ponors, gorges, karst tunnels, caves and potholes), and their possible connections with bedrock lithology.

The surface mapping was done during two summer camps, each one week long (2008-2009). The survey, comprising over 600 stations, was done with a Garmin 60 SX GPS and in parallel, when necessary, with the classic method, using compass and clinometer (Tandem Suunto) and fiberglass tape. GPS data were processed with DNR Garmin 5.03, available online at Minnesota Dept. of Natural Resources (*http://www.dnr.state.mn.us/ mis/gis/tools/arcview/ extensions/DNRGarmin/DNRGarmin.html*). The topographic map of the area was developed using Quantum GIS (*http://www.qgis.org/*) based on topographic charts at scale 1:25000 (1984 edition), and the geologic map 1:50000, Pietrosul Rodnei (Kräutner et al., 1982).

Cave survey is an ongoing process: it took so far over 30 trips from 2001 to present, and involved over 40 people. Underground mapping was done using a Bosch DLE 50 laser telemeter with 0.2 mm/50 m precision and a Tandem Suunto optical instrument which includes a compass and a clinometer, with precisions of 0.5 degrees. Field data (geologic contacts, karst phenomena, cave maps) were drawn using Adobe Illustrator.

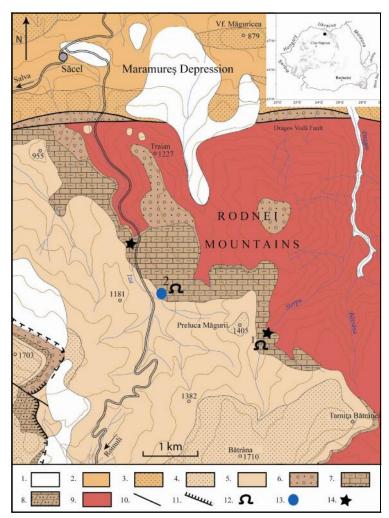


Figure 1: Geological map of the NW part of the Rodnei Mountains (after Kräutner et al., 1982)
1 – Quaternary deposits, 2 – Upper Oligocene flysch, 3 - Bor a sandstone, 4 - Bir u sandstone (Lower Oligocene), 5 - black shales (Valea Carelor Formation, Lower Oligocene, 6 - Lutetian conglomerates, 7 – Priabonian limestone, 8 – Eocene marls, 9 – metamorphic rocks, 10 – fault, 11 – nappe, 12 – entrances to Iza (1) and Izvorul Izei (2) caves, 13 – Izvorul Albastru al Izei, 14 – location of the two limestone profiles studied by Sahy et al (2008).

PREVIOUS WORK

Knowledge of the Iza Cave dates from back in '50s, but the first exploration was done only in 1976 (*Buletin FRTA* - *CCSS*, 1977; Viehmann *et al.*, 1979). The first survey was done in 1977 and the paper describing the cave was published in 1979 by Viehmann *et al.* At that time the explored and mapped length of the cave was 2300 m (-170 m) (Viehmann et al., 1979). Three years later, the cave length reached 2440 m (*Speotelex* 1982). Silvestru and Viehmann (1982) and the Romanian Cave Systematic Catalogue (Goran, 1982) mention a length of 2500 m. A diving trip in 1986 attempted to pass the Iza Cave downstream sump, a

feat that was unsuccessful because the underwater passage was blocked by tree trunks (G. Rajka, *pers. comm.*). Later on, the cave was reported closed at ~300 m from the entrance by a dam of tree trunks. A 10-15 m sump formed on the passage upstream and several Montana Caving Club trip reports mention only visits of the Entrance Passage. After the intense summer drought of 2000, a team from Montana Caving Club re-opened the Entrance Passage of the Iza Cave and reached the larger spaces downstream. A thorough re-survey which included longitudinal sections, profiles and geological mapping, was started in 2001 (T ma et al., 2009). 4.4 km have been mapped and almost 2 km of new passages have been explored in the Iza Cave until now.

The first attempt to pass the sump at Izvorul Albastru al Izei was made in September 1981 by divers who advanced 7 m until an underwater boulder choke, 4 m below the surface (Nicoar, 1982; Halasi, 1984). In 1984, the sump (30 m long, -5 m deep) was passed and a ca. 500 m long aired active passage was discovered and explored, but not mapped (Sârbu, 1985). The last dive attempt we are aware of was in 1996, when I. Rist (Montana Baia Mare) mapped ca. 10 m down to -6 m. As the water flowing through this passage was heard from a small cave upstream of the Iza spring, there were hopes that it could also be reached by digging. Some mentions of digging in the cave are noted in club reports (Patalita, 1984), but apparently these attempts were unsuccessful. The access to the passage beyond the sump at Izvorul Albastru al Izei was gained in 2004, through a 30 m crawl, of which 9 m were dug in sediments. The cave was then surveyed over 450 m to an upstream sump (now, sump 3). After several dives in 2004 and 2009, the active passage was explored and mapped for some 250 m, until sump 5. At the same time, mineralogical and sedimentological studies on the secondary deposits from the cave (Elekes, 2009) provided new directions for future exploration. Two new digs opened the way to the Fossil Passage and at present, Izvorul Izei Cave is ca. 900 m long (T ma, 2011).

GEOLOGY OF THE IZVORUL IZEI KARST AREA

In one of the first informations on the age of the limestones from the Izvorul Izei area published by Kräutner in 1930, all the nummulitic limestones from the Transcarpathian Flysch were considered Lower Eocene (Lutetian) in age. Later on, the limestones were assigned an Upper Eocene age (Priabonian), based on micropalaeontological data and their stratigraphic position (Patrulius et al., 1955, Dicea et al., 1980). The nummulitic limestones have been studied in the Teilor Valley quarry from S cel by Sylvester (1995), who considered their depositional context, and by Vlad (2003), who was concerned with their economic valorification (as construction materials). The study of Sahy et al. (2008) focused on two complete composite sections of the Upper Eocene limestones (Fig. 1): one in the Iza Valley, just south of Preluca Izei, and the second at the Iza Cave entrance, describing their typical facies and depositional environments.

In the Izvorul Izei area the metamorphic basement of the Rodnei Mountains is overlain by Eocene and Oligocene marine sediments. Endo- and exokarst landforms are hosted by a ~ 40 m thick Upper Eocene limestone succession which is under- and overlain by impermeable crystalline and respectively Oligocene sedimentary rocks. The stratigraphic relationship between individual rock units and their relative distribution on the surface is somewhat difficult to trace due to the relative scarcity of surface outcrops. A combination of outcrop scale observations, regional distribution patterns of certain karst landforms such as dolines and ponors, and extensive geological mapping conducted in the caves from the area was used here to paint a more accurate picture of the local geology.

RESULTS AND DISCUSSIONS Crystalline rocks

The crystalline rocks from the Izvorul Izei karst area belong to the Rebra series which along with the Bretila series constitutes the metamorphic basement of the Rodnei Mountains (Kräutner et al., 1982). On a larger scale, these units are part of the Central - East Carpathian nappe system (Mutihac, 1990) and are composed of Precambrian rocks metamorphosed to the amphibolite facies (Balintoni, 1997). According to Kräutner et al. (1982), metamorphic rocks cropping out in the north-eastern corner of the Iza area (Fig. 1, 2) belong to the Ineu Formation of the Rebra series, which is dominated by garnet micaschists with subordinate intercalations of crystalline limestone and dolomite, quartzite and amphibolites (Balintoni, 1997). Our observations of the metamorphic rocks come from surface outcrops and the Iza cave.

i) At the surface, the contact with the Upper Eocene sedimentary rocks is uncovered in the upper part of Uli a de Piatr Valley, where micaschists occur in the valley bottom (Fig. 1, 2). The contact with the Priabonian limestones can be followed almost in straight line to Preluca M gurii and then south to the left side of Sterpu Valley (Fig. 2). The metamorphic rocks (micaschists with quartz bands) also outcrop in the Sterpu Valley bottom, in a small gorge sector 150 m downstream from the Iza Cave entrances, and their contact with the Eocene rocks can be followed to the SE upstream a right hand tributary of Sterpu Valley (Fig. 1, 2). In the northwestern part of the area, metamorphic rocks outcrop in the Iza Valley bottom and then downstream (north) on both sides of the valley. Three dolines identified in an otherwise metamorphic area of the Preluca M gurii glade may indicate the presence of crystalline limestones, but this could not be verified in surface outcrops.

ii) Underground, the passages of the Iza Cave expose micaschists with garnets, quartzites, crystalline limestones and dolomites, and associated mineralization, the latter usually as lenses. Crystalline limestones and dolomites are situated on top of micaschists (Fig. 3, 4). They are either white, forming decimetric "banks" separated by milimetric black stripes, probably graphitic, or consist of alternative centimetric white and gray stripes (Fig. 4). Mineralizations are usually connected with the crystalline carbonate rocks, but were also observed along faults and fractures in the micaschists. They contain pyrite as the main mineral and are probably of Blazna - Gu et type, described by Uduba a (1981) and Uduba a et al. (1983) from the southern Rodnei Mountains.

Sedimentary rocks

In the Izvorul Izei karst area, the sedimentary rocks are mostly Upper Eocene (Lutetian conglomerates, Priabonian limestones) and Oligocene (black shales, sandstones) in age. Quaternary deposits occur on small areas at the surface, in the northern part (Fig. 1), and in caves (Elekes, 2009; T ma et al., 2011). On the left side of the Iza Valley and to the south, toward the main ridge of the Rodnei Mountains, the Eocene rocks are covered by the Lower Oligocene bituminous shales of the *Valea Carelor* formation. The *Birțu* sandstones are the last unit of the Paleogene sedimentary succession to occur in the area and they outcrop on the B trâna summit and at Preluca sub M guri (Patrulius et al., 1955, Dicea et al., 1980).

Conglomerates

The Lutetian conglomerates form a discontinuous layer up to 1 m thick, separating the metamorphic basement from the overlying carbonate rocks. In surface outcrops they consist mainly of rounded quartz pebbles and subordinately micaschist lithoclasts bound by carbonate cement (Sahy et al., 2008). They occur in two small patches, the first situated north from Preluca sub M guri, and the second in the southeastern part of the area (Figs. 1 and 2).

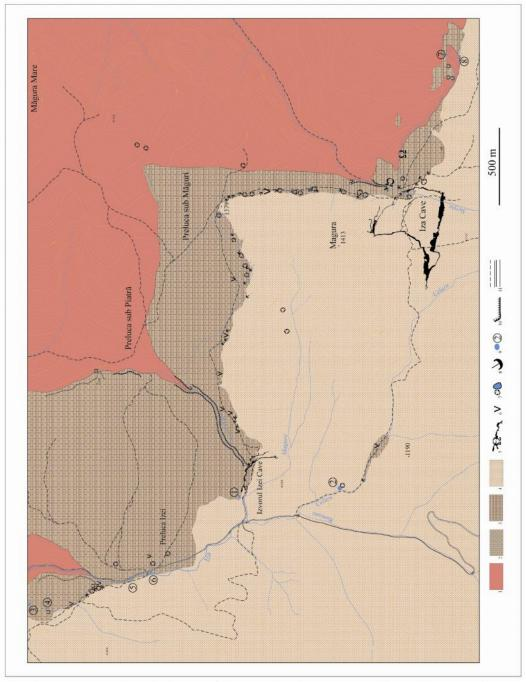


Figure 2: Karst and geologic map of the Izvorul Izei area: 1. crystalline rocks, 2. Lutetian conglomerates, 3. Priabonian limestones, 4. Oligocene rocks, 5. caves, 6. pits, 7. dolines, 8. ponors, 9. springs (1-Izvorul Albastru al Izei, 2-Izvorul Puturos, 3,4-springs in the NW corner, 5,6-springs in Preluca Izei, 7,8-springs on the affluent of the Sterpu Valley), 10. cliffs, gorges, 11. roads.



Figure 3: Contact micaschists - crystalline limestones on the Advancement Passage, Iza Cave.



Figure 4: Mineralized crystalline limestone breccia on the Advancement Passage, Iza Cave.

In the Iza Cave, the contacts between metamorphic rocks, conglomerates and/or limestones can be followed along the walls of the passages for more than 2.5 km. The conglomerates contain varied lithoclasts, sometimes over 30 cm in diameter, consisting of micaschists, quartzites, crystalline limestones, dolomites and oxidized mineralization (Fig. 5). The degree of rounding also varies. It is possible that these conglomerates do not coincide with the base of profile 1 from Sahy et al. (2008), in which the quartz is found in rounded cobbles up to 20 cm in diameter, similar with the ones described by Kräutner (1930), but to represent a lower separate level. When conglomerates are missing from the succession opened by the cave passages, they are replaced by a 0.5 - 1 m level of subangular - subrounded blocks of varying size (up to 1 m long) (Fig. 6) or subrounded or platy decimetric pebbles bound by carbonate cement.



Figure 5: Conglomerate with decimetric micaschist clasts (Iza Cave).



Figure 6: Contact micaschists - Priabonian limestones on the Afluent Passage, Iza Cave; above the contact there is a 0.5 m level of subangular blocks of metamorphic rocks.

Limestones

The Upper Eocene (Priabonian) rocks are nummullitic stratified limestones and massive coral-algal limestones forming a stripe 10 km long and up to 3 km large (Fig. 1). The limestones cover the conglomerates or sometimes directly the crystalline rocks and form a faulted monocline dipping 10-20°W (Kräutner et al, 1982). South from Preluca sub M guri, the limestones form a band ~150 m large, covered to the west and south by Oligocene formations. From the Iza cave entrance, this band expands towards SE along the right tributary

of Sterpu Valley (Fig. 2, 7). On the left slope of the tributary, the limestones are covered by Oligocene formations, while on the right slope two isolated limestone "islands" appear. Another isolated limestone patch occurs in the downstream part of Celaru Valley, uncovered by the erosion of the cover of Oligocene rocks (Fig. 2). The microfacies of these limestones have been studied in detail by Sahy et al. (2008), in two profiles (Fig. 1). Analyzes of these profiles revealed great differences between the southern and the northern area of the ramp where the carbonate rocks had been deposited. The limestones range from open-shelf wackestones and packstones with coral-algal crusts at the cave entrance, to nummulitic sandstones near Izvorul Izei spring (Sahy et al., 2008).



Figure 7: Limestone outcrops in the Izvorul Izei area: a. Cliff in Preluca sub Piatr ; b. Isolated limestone tower above the Iza Cave entrance

Oligocene rocks

The Priabonian carbonate deposits are covered by the Valea Carelor Formation (lower Oligocene), consisting of black shales and sandstone intercalations. These rocks occur on the western side of Iza Valley and mostly in the whole northern part of the area (Fig. 1, 2). In the Iza Cave, the black shales have been identified in some lateral passages from the upper part of the Affluent Series (T ma et al., 2009, 2011). These rocks consist of a series of thin levels dominated by clay material separated by sequences with a slightly higher amount of quartz grains. The fauna from the black shales is scarce, represented by isolated specimens of planktonic foraminifera whose poor preservation did not allow clear identification (Sahy et al., 2008). The sandstones, last in the succession, forms patches on the topographic heights of B trâna peak, Preluca sub M guri and Muncelul Râios (Fig. 1). These sandstones contain well sorted quartz pebbles with subangular to rounded shapes and mica fragments, as well as feldspars and even carbonates.

KARST Exokarst *Karren*

The most common karren in the Izvorul Izei area are *linear karren* (fracturecontrolled) and *rundkarren* (Fig. 8). Other types are *solution pans* (*kamenitze*) and *rinnenkarren* (Fig. 9). Their occurrences are by no means spectacular compared to other karst areas and they are restricted to very few places. All types identified, but especially the former two, are more frequent in the forest road beds and in places where the soil cover was removed by forestry works or torrents (Mure an, 2010).



Figure 8: Linear karren, initially buried.



Figure 9: a. Kamenitza; b. Rinnenkarren

Dolines and ponors

Surface surveys in the area showed 43 ponors and 42 dolines, of which 90% are less than 15 m from the limit between the Priabonian limestones and non-carbonate rocks. Their survey gives a very good approximation of the lithologic contact, especially in the areas with no obvious outcrops. The ponors (Fig. 10a) and the dissolution dolines (Fig. 10b) are the most representative exokarstic forms from the area. They form two main alignments along the limestones - Oligocene rocks contact, one N-S, parallel with the Sterpu Valley downstream the Iza Cave entrance, and the second W-E, between Preluca de sub M guri and Uli a de Piatr Valley (Fig. 2). In addition to these 2 alignments, a few ponors were mapped on the left side of the Iza Valley, downstream Preluca Izei and in the SE corner of the karst area, on the righthand side of the Sterpu Valley (Fig. 2). Ponors drain small streams usually less than 100 m long, sourcing from the Oligocene rocks. Dolines are up to 15 m in diameter and generally 5-6 m deep. Most of them are on the Priabonian limestones; three dolines situated NE from Preluca sub M guri, on crystalline rocks, may mark the presence of metamorphic limestone stripes, whereas two more are developed on Oligocene rocks, probably in an area where these form a thin cover above the Upper Eocene limestones (Mure an, 2010). Two **collapse dolines** occur at the entrances of the Iza Cave, one being the large entrance normally used by cavers. A third one gives access to a 10 m deep pit, located on the W-E alignment of ponors, parallel to the Uli a de Piatr Valley (Fig. 2).



Figure 10: a. Ponor on the contact with non-karst rocks at the end of a short blind valley in Preluca sub M guri; b. Dissolution doline in Preluca sub M guri.

Tunnels and natural bridges

Four karst tunnels have been identified in the Izvorul Izei area, all of them small parts of old cave sectors, eroded and suspended after the deepening of local base level (Bleahu, 1982). The most impressive are the ones from the right side tributary of Sterpu Valley (Fig. 2, 11). Two other smaller tunnels are located on the left side of Iza, downstream from Preluca Izei, in the NW corner of the area.

Gorges

The only important gorge in the Izvorul Izei area is the so-called "Uli a de Piatr" (*Stone Alley*) formed along a small stream sourcing from Preluca sub Piatr (Fig. 2, 12). At the downstream end of the gorge, this stream is partly drained underground through diffuse losses in the streambed and reaches the active passage of Izvorul Izei Cave. The gorge sector is ca. 1 km long and ends 100 m upstream from Izvorul Izei spring. It is 15-35 m wide, with walls 5-15 m high and up to 5-6 m of breakdown on the sides due to accentuated limestone fragmentation (Fig. 12). The gorge is generally developed NE – SW. In their uppermost part the metamorphic rocks outcrop in the valley bed and gradually on the slopes. Morphologically, the gorge sector of Uli a de Piatr continues the limestone cliffs from the eastern side of Preluca sub Piatr (Fig. 2).



Figure 11: Karst tunnel on the affluent of Sterpu Valley, in the SE corner of the karst area.



Figure 12: Uli a de Piatr Gorge.

Karst springs

Eight karst springs, seven permanent and one temporary, have been identified in the Izvorul Izei area. Izvorul Albastru al Izei is the most important, both in terms of drainage length and flowrate. Their locations are shown in Fig. 2.

Izvorul Albastru al Izei (Fig. 13) has a normal flowrate of probably 30 - 40 l/s (Iurkiewicz, 2010), but can exceed $1m^3$ /s during floods and snowmelt. The spring is separated from Izvorul izei Cave by a sump (see Previous Work). The main collector is the Iza Cave, capturing underground the Sterpu Valley and partially its right side affluent, with a total flowrate of 10-15 l/s (Iurkiewicz, 2010) through its entrances and several other diffuse losses, to which are added the two main ponor alignments described previously.

Izbucul Puturos (*Smelly Spring*) is located on the right side of Celaru Valley (Fig. 2), at the contact between limestones and black shales and represents the exit point of water drained through diffuse losses in the valley ca. 200 m upstream of the spring (visual observation in May 2006). Its name comes from the characteristic sulphur odor, probably due to the oxidation of sulphides from the Oligocene black shales. It has a flowrate of about 1 l/s and was the entrance to a small cave, now blocked by breakdown.

In the NW part of the area, two small karst springs are the exit points for water from the nearby ponors (Fig. 2). On the opposite side of the valley, a third, temporary one, located under the forest road, drains the limestone band of Preluca Izei. South-east from the Iza Cave entrance, an isolated limestone block hosts two small karst springs, both located at the limestones/micaschists contact. The first is fed by a stream flowing on metamorphic rocks and conglomerates and sinking underground at the contact with the limestones, with an underground drainage ca. 50 m long. The second, at 3 l/s, is fed by water flowing on black shales and sinking at their contact with the limestones. Its underground drainage is 150 m long.



Figure 13: The stream flowing from Izvorul Albastru al Izei during a flood.

Endokarst

The 33 caves and potholes discovered and explored so far in the Izvorul Izei area are presented in Tab. 1 (C.S. Montana, 2011). Due to particular hydrological and lithological factors, the Iza - Izvorul Izei karst system is the only long underground drainage in the area and roughly 50% of the smaller caves discovered, and probably more than 80% of the ponors from the area are hydrologically connected to it. The two longest caves in the Izvorul Izei area belong to this underground drainage: Iza Cave (4410 m), and Izvorul Izei Cave (900 m). The total length of the two caves at the ends of the system now exceeds 5300 m. The straight line distance between the Iza Cave entrances and the spring is of about 2.2 km for a dislevelment of 225 m, whereas the distance left between the respective terminal sumps of the two caves is 1.2 km, for only 60 m of vertical elevation. The other caves usually do not pass 100 m in length or 25 m in depth and rarely consist of more than a single shaft or subhorizontal passage.

Code	Table 1. The caves explored and ma Name	pped in the Length (m)	e Izvorul Izei Depth (m)	Iza karst	Montana, 2011) Year of exploration
1029/1	Iza Cave (Pe tera Iza)	4410	-181	yes	1976 - present
1029/2	Pe tera din Tab r	12	-3	probably	1977
1029/3	Pe tera cu Lapte	49	3	no	1977
1029/4	Pe tera nr. 2 de la Ponorul M gurii	45	-15	yes	1977, 2007
1029/5	Pe tera nr. 3 de la Ponorul M gurii	11	2	probably	1977
1029/6	Pe tera Izvorul Izei /Pe tera de la Izbuc	900	25 (-7;+18)	yes	1984; 2004 - present
1029/7	Avenul din Preluca de sub B trâna	11	-11	yes	1977
1029/8	Pe tera cu ap din Ponoare	64	-12	no	1977,1996
1029/9	Avenul cu ap din Ponoare	10	-7	no	1977
1029/10	Avenul de sub stâna de la Ponorul Izei	106	-25	probably	1977
1029/22	Avenul cu Fereastr	n	o data	no	'80s
1029/23	Pe tera cu S li	n	o data	no	'80s
1029/24	Pe tera Scurt	n	o data	no	'80s
1029/26	Avenul Scoica	57	-15	no	'80s
1029/27	Pe tera de deasupra Avenului Scoica	9	-1	no	'80s
1029/28	Ponorul Ungurilor	29	-12	no	'80s
1029/29	Pe tera Izvorul Puturos	27	-2	no	'80s
1029/30	Pe tera Ro ie	22	-3	probably	'80s
1029/31	Ponorul din p dure	45	-12	probably	'80s
1029/37	Pe tera Izbucul Izei	10	-6	yes	1984; 1996
1029/38	Pe tera Tunel din Ponoare	15	-1	no	1996
1029/39	Pe tera Ascuns din Ponoare	14	1	no	1996
1029/40	Avenul cu Scar	117	-25	yes	1996-1997
1029/41	Pe tera Mic din Ponoare	10	-3	no	1996
1029/42	Pe tera Diaclazei din Peretele Izei	12	0	no	1996
1029/43	Pe tera Cetatea Izei	26	+19	no	1996
1029/44	Avenul Mare de sub Preluca M gurii	13	-12	probably	2003
1029/45	Avenul cu apa de sub Preluc	11	-8	probably	2003
1029/49	Avenul cu Ecou	8	-8	probably	2006
1029/50	Ponorul cu Zmeur	18	-11	probably	2008
1029/51	Pe tera din Peretele Mare	10	-2	no	2008
1029/52	Avenul f r Ecou	13	-8	probably	2008
1029/53	Avenul de sub Copac	11	-5	probably	2006

*The former or present hydrological connection between the caves and the Iza - Izvorul Izei karst system is assumed based on their location and on surface and underground observations. To our knowledge, no water tracing studies have been done so far (see also Iurkiewicz, 2010).

Iza Cave

The entrances to the Iza Cave are situated in the Sterpu Valley, at the place also known as "Ponorul B trânei", at around 1250 m a.s.l. Descriptions of the cave have been published by Viehmann et al. (1979), T ma (2009) and T ma et al (2009). All 3 entrances are in the Eocene limestones. The main river passage (Entrance Passage - Advancement Passage), about 1.2 km long, crosses the contacts between Priabonian limestones, Lutetian conglomerates, and metamorphic rocks at 50 m from Entrance 2, then deepening into the metamorphic rocks until the Confluence Room (Fig. 14). Shortly after the contact, two waterfalls on micaschists and then a 6 m-high fissure-directed passage lead down to a narrow sector carved between two conglomerate beds, the site of a former sump caused by accumulated tree trunks. After a 90° turn along intersected fissures, the Entrance Passage connects to the Advancement Passage by a 15 m drop where the cave stream falls over an overhanging conglomerate ledge.

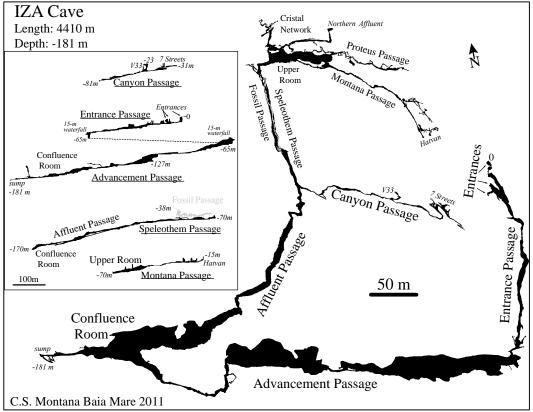


Figure 14: Map of the Iza Cave.

The Advancement Passage (~ 700 m long), has an E-W general direction and three large sectors (up to 15 m high and 50 m width) connected by smaller passages; the floor descends steeply from right to left, following the micaschist dipping. Shifts in the ceiling height along these sectors are caused by SE-NW parallel faults. The first large sector, with the ceiling on conglomerates, ends at -92 m in a narrow hole where the passage crosses the main fault and enters the limestones in its lower left block. After a short canyon carved in limestones, the main fault is reached again. Another large sector on the main fault follows for 120 m, down to -130 m. This ends in a wall of marble breccia and the passage turns S, crossing another fault,

and then NE, parallel to the main fault, down to - 160 m, connecting to the Confluence Room, another very large passage along the main fault, with cross sections similar to the previous two; this shape also extends to the first part of the Affluent Passage. Thick clay deposits cover the passage bottom and a large lake forms here during floods. 50 m downstream the confluence, the final, much smaller Sump Passage is developed in limestones once again (possibly after crossing a transversal fault), and after a further 50 m, the final sump is reached at - 181 m.

The Affluent section accounts for three quarters of the cave length so far (Fig. 14). Its first part, oriented E-W, is developed almost entirely in marble and has similar shapes and sizes with the large parts of the Advancement Passage. The passage gets smaller as it turns NE and enters micaschists again, with the Priabonian limestones occurring only in the ceiling and with no conglomerates in-between. This section, about 300 m long, where the affluent forms several waterfalls, ends in a fracture line parallel to the main fault opened by the Advancement Passage. The Affluent makes two turns at right angles, first W then N. Upstream, the passage gets smaller and is oriented N-S again until the Upper Room, developed W-E (Fig. 14).

The Canyon Passage (~400 m long), a narrow canyon parallel to the faults in the Advancement Passage, has formed in limestones, exposing the contact with the micaschists at its bottom. Most of the water from the Affluent section comes from this passage, which ends very close to the cave entrance, under the Sterpu Valley, being probably fed by diffuse losses upstream from the actual entrance (Figs. 2 and 14).

The Speleothem Passage is almost rectilinear, directed N-S, and is nicely decorated, with the limestone - micaschist contact occurring in the lower part of the walls. At its upper end, a short climb up along a canyon leads to the Fossil Level (~300 m), formed by a complex of narrow canyons and pits and some lateral passages. Several restrictions at the upper end of the Speleothem Passage and a 90° turn E lead to the Upper Room, which, together with the side passages surveyed so far, accounts for 1.5 km (Fig. 14). The lower part of the chamber is rectangular and relatively flat-topped (ceiling on limestone bedding plane), while the upper part forms along a great E-W fissure and ends upstream in a large breakdown covered by sediments and several generations of calcite speleothems. Seven side-passages, some of them interconnected, have already been discovered from the Upper Room (Fig. 14). The longest is the Montana Passage, which accounts for ca. 750 m. Three small streams join the affluent in the Upper Room: the Northern Affluent, a second one along the Montana Passage, and the third from the Proteus Passage. The latest discovery in the Iza Cave is the Cristal Network (150 m mapped so far), a maze of small fossil phreatic passages, at the level of the Upper Room ceiling. The Cristal Network contains the first palaeontological discoveries in the Iza Cave: bear remains and clawmarks, which are now being investigated.

The Iza Cave interior deposits are mostly clastic sediments of various sizes. Clay and silt deposits occur only in the Confluence Room, which during floods was may be filled with water. As a peculiar feature, the cave has very few collapse deposits, in contrast with what one would expect to see in a cave where non-karst rocks account for more than half of the passages. Breakdown consisting of micaschists and a few limestone blocks occur in the largest parts of the Advancement Passage and the Affluent Passage. Classic speleothems, such as stalactites, stalagmites and flowstones are quite rare. Most of them are concentrated along the main fault on the Advancement Passage, in the Speleothem Passage and the Upper Room. Extensive weathering deposits formed on the metamorphic rocks, described by Viehmann et al (1979, 1981), have been reinvestigated by T ma et al. (2011). They consist of gypsum, secondary iron minerals (goethite, jarosite, hematite), illite, and kaolinite.

The morphology of the cave is mainly influenced by the lithology and fractures. Passages generally following the limestone/micaschist contact descend with the same dipping (9-10°). Most passages are guided by fractures, the Advancement Passage being developed along parallel faults. Passages in limestones are labyrinthic, with smaller cross sections, while larger passages in areas with micaschists and marble are usually rectilinear. Iza Cave genesis is probably largely due to vadose inflow at the contact zone with the overlying Oligocene deposits. Floodwater dams up behind constrictions and follows diverted routes or creates mazes, and flows torrentially in larger sectors ("floodwater cave" - Palmer, 1972).

Izvorul Izei Cave

The first survey of the Izvorul Izei Cave has been done in september 2004 and the first description has been published by T ma and Per oiu, in 2005. All the passages in this cave were discovered through either digging or diving. The entrance is a small pit, less than 2 m deep, at ca. 1030 a.s.l, opened on the right side of Uli a de Piatr Valley, 30 m upstream from Izvorul Albastru al Izei. The entrance pit is followed by a 30 m horizontal crawl (of which 9 m were dug in sediments), 4-5 m large and 0.4 m high, developed on bedding planes (Fig. 14). Tunnel 1 connects to a fossil sector parallel to the active passage which reaches very close to the surface. From here on, the passage reaches reasonable size (2x3 m) and is connected to the cave river (Old Passage, ~200m long) by a 3 m drop.

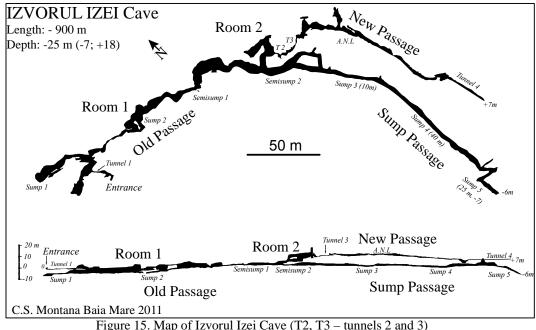


Figure 15. Map of izvolui izer Cave (12, 15 - turners 2 and 5)

The active passage has a shape of a flat-topped canyon, between sump 1 and semisump 1 (Fig. 15). The downstream sump (Sump 1), connecting with Izvorul Albastru al Izei, is reached after 40 m. The Old Passage gets larger upstream towards Room 1 (5-6 m x 2 m) and keeps the flat-topped canyon shape until Semisump 1 (Fig. 15). From Semisump 1 to Room 2, the passage is nearly horizontal and the cross-sections are circular to elliptic. Semisump 2 leads upstream to the Sump Passage (~300 m long), explored through several dives between 2004 and 2009 and ending at -6 m in an underwater sediment fill (sump 5).

Goethite nodules found at several levels inside a 3.5 m high sediment filling from Room 2 were thought to originate from the passages of Iza Cave, which hosts pyrite mineralization as well as large amounts of goethite speleothems. After digging Tunnels 2 (6 m) and 3 (8 m) at the top of the sediments, the fossil level (New Passage, ca. 200 m long), was discovered. The New Passage, parallel to the Sump Passage below, is very similar in shape and size: a succession of fossil sumps, ending with a very long one (from A.N.L. to Tunnel 4, over 70 m, see Fig. 15). Originally 4-5 m high and up to 3 m large, it is now almost completely filled with detrital sediments.

CONCLUSIONS

The lithologic succession in the Izvorul Izei area, studied both in surface outcrops and underground, in the Iza Cave, comprises Upper Precambrian crystalline rocks, Eocene conglomerates and limestones, and Oligocene black shales and sandstones. The crystalline rocks belong to the Ineu Formation of the Rebra series and consist of garnet micaschists with subordinate intercalations of crystalline limestone and dolomite, quartzite, and amphibolites, as well as associated mineralization. The Lutetian conglomerates form a discontinuous layer between the metamorphic basement and the Priabonian carbonate rocks. They contain varied lithoclasts, consisting of micaschists, quartzites, crystalline limestones, dolomites and oxidized mineralization. The limestones range from open-shelf wackestones and packstones with coralalgal crusts at the cave entrance, to nummulitic sandstones near Izvorul Izei spring. They form a faulted monocline dipping 10-20°W and are covered by the Lower Oligocene non-karst rocks.

The contacts between these various rocks play an important role in karst landscape development in the area. Oligocene non-karst rocks are the main source of allogenic water for the ponors formed on the Upper Eocene limestones close to the contact. This allogenic water is more agressive, compared with water resulted from precipitations and recharged through dolines, and has a highly variable discharge (Palmer, 2001).

The development of exokarst in the area is influenced by the lithologic contacts between karst and non-karst rocks, by structural and tectonic factors, and by water availability. Ponors and cave entrances follow precisely the map of the contact between limestones and Oligocene rocks. This geometry may be explained by the difference in aggressivity between the allogenic and autogenic water. The lack of karst depressions away from the contacts may also be due to the monoclinal structure, favouring rapid runoff, and to the fragmentation of the limestones. Water from precipitations flows along the dip of the limestone monocline, infiltrating through small cracks and then along bedding planes, producing very little enlargement through corrosion. On the limestone surface, linear karren, rundkarren, solution pans and rinnenkarren are formed, more commonly under the soil cover. The reasons for the reduced presence of karren may also be the thin bedding and fragmentation of the limestones.

The endokarst in the Izvorul Izei area is represented by a major underground drainage, the Iza - Izvorul Izei karst system. The Iza Cave, at present 4410 m long, collects allogenic water from the Sterpu Valley and one of its affluents, as well as most of the surface streams. Once the water reaches underground, another contact, the one between the Upper Eocene limestones and the underlying crystalline rocks plays a major role in the cave development. The main cave river can transport huge loads of trees and debris, and may possibly swell up to several cubic meters per second. The high volume of water entering the cave during floods flows torrentially, eroding the non-karst bedrock and transporting large amounts of sediments, and is dammed behind restrictions, where diversion routes or small phreatic mazes may develop in the limestones. The hydrological regime is therefore very contrasting between low flow and high flow and points to cave enlargement only during major floods. The allogenic inflow and the fracture-guided character make us think that the Iza - Izvorul Izei karst system genesis is largely due to vadose inflow at the contact zone with the overlying Oligocene deposits, and to epiphreatic outflow at the lowermost possible point. Izvorul Izei Cave, at the downstream end of the system, has a morphology showing a combination of epiphreatic and water-table features. This genetic model greatly contributes to the understanding of the typical contact karst from the area.

ACKNOWLEDGMENTS

The Administration of the Rodnei Mountains National Park is thanked for research and sampling permissions. The help of M. Botez, D. Pitic, M. T ma and fellow cavers from the Montana Caving Club Baia Mare, Proteus Hunedoara and Cristal Oradea is greatly appreciated. G. Rajka and N. Nemes-Nagy dived the sumps in Izvorul Izei Cave. Discussions with P. Häuselmann, I. Viehmann and D. Istvan contributed greatly to the improvement of this study. This paper is the 9th contribution to the *Iza Cave Project*.

REFERENCES

- APNMR (Administra ia Parcului Na ional Mun ii Rodnei) 2010 Planul de management al Parcului Na ional Mun ii Rodnei (rezerva ie a biosferei) (sit Natura 2000). Rodna, 253 p. (in Romanian)
- Balintoni I. 1997 Geotectonica terenurilor metamorfice din România. Editura Carpatica, Cluj -Napoca, 176 p. (in Romanian)
- 3. Bleahu M. 1982 Relieful Carstic. Editura Albatros, Bucure ti, 296 p. (in Romanian)
- 4. C.S. Montana (Clubul de Speologie Montana Baia Mare) 2011 Cadastrul pe terilor i sistematiz ri (1976 prezent). MsExcel document. (in Romanian)
- Dicea O., Du escu P., Antonescu, F., Mitrea, G., Botez, R., Dono, I., Lungu, V., and Moro anu, I. 1980 – Contribu ii la cunoa terea stratigrafiei zonei transcarpatice din Maramure . Dări de seamă ale Institutului de Geologie și Geofizică, LXV, 4, 21-85. (in Romanian)
- Elekes A. 2009. Studiul depozitelor speleice din Pe tera Izvorul Izei. Lucrare de diplom, Facultatea de Biologie i Geologie, Universitatea Babe -Bolyai Cluj-Napoca, 34 p. (in Romanian)
- 7. Goran C. 1982 Catalogul sistematic al pe terilor din România. Editura Consiliului Na ional pentru Educa ie Fizic i Sport, 496 p. (in Romanian)
- 8. Halasi G. 1984 Scurt prezentare a sifoanelor din România. Styx Buletinul Grupului de scufund ri subterane "Transilvania", 1, 21-38. (in Romanian)
- 9. Iurkiewicz, A. 2010 Rodna Mountains. In Or eanu I., Iurkiewicz A., eds (2010): Karst Hydrogeology of Romania, Belvedere, Oradea, p. 29 32.
- Kräutner T. 1930 Studii geologice în Mun ii Rodnei. D ri de seam ale edin elor Institutului Geologic, Bucure ti, XIII, 90 – 113. (in Romanian)
- 11. Kräutner H.G., Kräutner F., and Szasz L. 1982 *Harta geologică 1:50.000, foaia 20a, Pietrosul Rodnei*. Institutul de Geologie i Geofizic Bucure ti. (in Romanian)
- 12. Mure an B. 2010 Harta carstului din bazinul superior al Izei. Lucrare de diplom, Facultatea de Biologie i Geologie, Universitatea Babe -Bolyai Cluj-Napoca, 38 p. (in Romanian)
- 13. Mutihac V. 1990 Structura geologic a teritoriului României. Editura Tehnic Bucure ti, 424p. (in Romanian)
- Nicoar D. 1982 Raport de activitate pe perioada octombrie '80 octombrie '81 al Cercului de Speologie "Emil Racovi " Cluj Napoca". Bul. speologic informativ FRTA-CCSS 6, 305-309. (in Romanian)
- 15. Palmer A.N. 1972 Dynamics of a Sinking Stream System: Onesquethaw Cave, New York. Bulletin of the National Speleological Society, 34, 3, 89-110.
- Palmer A.N. 2001 Dynamics of cave development by allogenic water. Acta Carsologica, 30,2, 13-32.
- 17. Patalita R. 1984 Ac iuni CSER Cluj Napoca. Supliment al revistei Stix, 10-11. (in Romanian)
- Patrulius D., Dimitrescu R. and Bleahu M. 1955 Cercet ri geologice în Valea Vi eului i în împrejurimile S celului (Maramure). D ri de seam ale edin elor Comitetului Geologic, Bucure ti, XXXIX, 96-113. (in Romanian)
- 19. Sahy D., S s ran E. and T ma T. 2008 Microfacies analysis of Upper Eocene shallow-water carbonates from the Rodnei Mountains (N Romania). Studia UBB Geologia, 53, 2, 13-24.
- Sârbu S. 1985 Scurt prezentare a sifoanelor din România (continuare a articolului cu acela i titlu ap rut în nr. 1 al revistei). Styx - Buletinul Grupului de scufund ri subterane "Transilvania", 2, 71-86. (in Romanian)
- Silvestru E. and Viehmann I. 1982 Etude de microtectonique comparée dans le karst des Monts de Rodna (Roumanie). Travaux de l'Institut de Spéologie "Emil Racovitza", XXI, 63–67. (in French)
- Sylvester Z. 1995 Sedimentologia Forma iunii de Prislop (Eocen, Fli ul Transcarpatic). Lucrare de diserta ie, Facultatea de Biologie i Geologie, Universitatea Babe -Bolyai Cluj-Napoca, 56 p. (in Romanian)

- 23. T ma T. 2009 The Iza karst system revisited (1977 2007). Exploration and survey. Proceedings of the 6th Symposium on Karst Protection, Belgrade, Serbia, 35-52.
- 24. T ma T. 2011 The exploration of Izvorul Izei Cave a story of digging and diving. Proceedings of the 7th Symposium on Karst Protection, 21.05., Bela Palanka, Serbia, 26 - 27.
- 25. T ma T. and Per oiu A. 2005 The morphology of the Izvorul Izei Cave, Proceedings of the 14th International Congress of Speleology, Athens Kalamos, Greece, p. 96.
- 26. T ma T., Sahy D., Mure an B., Negrean O., T ma M. and Minghira T. 2009 Pe tera Iza. Povestea unei recart ri. Speomond, 14, 24-30. (in Romanian)
- T ma T., Kristàly F. and Barbu-Tudoran L. 2011 Mineralogy of Iza Cave (Rodnei Mountains, N. Romania). International Journal of Speleology, 40, 2, 171-179.
- Uduba a G. 1981 Lithologic control of Blazna-Gu et stratiform mineralisations from the Rodnei Mountains, Eastern Carpathians. D ri de seam ale edin elor Institutului Geologic al României, Z c minte, 65, 113-130.
- Uduba a G., Nedelcu L., And r A. and And r P. 1983 Stratabound Lead-Zinc Pyrite Ore Deposits in Upper Precambrian Carbonate Rocks, Rodna Mountains, Romania. Mineralium Deposita, 18, 519-528.
- Viehmann I., Silvestru E. and Fabian, C. 1979 La Grotte d'Iza, Monts de Rodna, Roumanie. Travaux de l'Institut de Spéologie "Emil Racovitza", XVIII, 201–207. (in French)
- Viehmann I., Demeter I., Lungu V. and Sarkady. P. 1981 Note préliminaire sur l'argile blanche de la grotte d'Iza (Monts de Rodna, Roumanie). Travaux de l'Institut de Spéologie "Émile Racovitza", XX, 213-215. (in French)
- Vlad P. 2003 Contribu ii privind materialele de construc ie din bazinul v ii Izei, cu referire la zona S cel. Lucrare de licen , Facultatea de Biologie i Geologie, Universitatea Babe -Bolyai Cluj Napoca, 36 p. (in Romanian)
- *** 1977 Buletin FRTA CCSS (Federa ia Român de Turism–Alpinism. Comisia Centrala de Speologie Sportiv) 1, p. 55. (in Romanian)
- 34. *** 1982 Speotelex, tiri interne, p. 13. (in Romanian)

HYDROCHEMICAL STATUS OF STREAMS AND RIVERS OF THE UPPER TYSA RIVER BASIN IN THE UKRAINIAN CARPATHIANS

Petro PAPARYHA *, Ludmyla PIPASH *, Vasyl SHMILO * and Anatoly VEKLYUK *

* Carpathian Biosphere Reserve, Krasne Pleso St. 77, Rakhiv, Ukraine, UA-90600, cbr@rakhiv.net.ua

KEYWORDS: Carpathians, Tisa/Tysa/Tisza River basin, water quality, heavy metals.

ABSTRACT

An ecological evaluation of water quality for streams and rivers of the upper Tysa River basin in the Ukrainian Carpathians is made. Mean monthly data for 2002 - 2010 are provided. Based on the obtained results, it is possible to state that streams and rivers of Carpathian Biosphere Reserve (CBR) can be used as reference models on anthropogenically disturbed areas. Content of toxic contaminants is analyzed within the scope (heavy metals in particular). It is determined that heavy metals concentration is conditioned both by natural and anthropogenic drivers. In order to obtain a more detailed picture of the research area's hydrological status it is crucial to widen the hydrological monitoring not only according to the area, but also according to the qualitative hydrological parameters. These include such as: biogenic elements (N, P), heavy metals, radon and other toxic elements. Parallel hydrochemical soil research and biogeochemical research would make it possible to trace the migration of chemical elements according to the system "atmospheric precipitation -> soil -> plant -> animal -> human". Such investigations would allow the study and the accumulation of a considerable amount of data obtained from continuous measurements, allowing a timely implementation of necessary measures on stabilization and mitigation of probable ecological problems in the local economical development, thus avoiding negative pressure on the biota and on people in particular.

RÉSUMÉ: L'état hydrochimique des ruisseaux et des rivières du bassin supérieur de Tisa dans les Carpates Ukrainiens.

Une évaluation écologique de la qualité de l'eau dans les rivières et les ruisseaux du bassin supérieur de Tisa dans les Carpates Ukrainiens est décrite dans cet article. Sont présentées des données mensuelles moyennes pour la période 2002-2010. En base des résultats obtenus, il est possible d'affirmer que les ruisseaux et les rivières de Réserve de la Biosphère des Carpates (RBC) peuvent être utilisées en tant que modèles de référence pour les régions affectées par des activités anthropiques. Le contenu des contaminants toxiques est analyse a ce but (particulièrement les métaux lourds). Nous avons déterminé que la concentration des métaux lourds est conditionnée par des mécanismes naturels ainsi que des mécanismes anthropiques. Afin d'obtenir une image plus détaillée de l'état hydrochimique de la zone étudiée, l'élargissement du monitoring hydrologique, non seulement concernant la zone quadrillée, mais également les paramètres hydrologiques qualitatifs s'impose. Celles-ci sont: les éléments biogéniques (N, P), métaux lourds, radon et autres éléments toxiques. La recherche hydrochimique du sol ainsi que la recherche biogéochimique pourraient rendre possible le suivi de la migration des éléments chimiques selon le système "précipitations atmosphériques -> sol -> plante -> animal -> homme". Tels investigations permettront l'étude et l'accumulation d'une grande quantité de données obtenues a partir des mesures continues, ce qui permettrait l'implémentation plus rapide des mesures nécessaires sur la stabilisation et le combat des problèmes écologiques probables dans le développement économique local, sans mettre une pression négative sur le vivant et les gens plus particulièrement.

REZUMAT: Starea hidrochimic a pâraielor i râurilor din bazinul superior al Tisei în Carpații Ucrainieni.

S-a efectuat o evaluare ecologic a calit ii apei din pâraiele i râurile din bazinul superior al Tisei din Carpa ii Ucrainieni. Sunt furnizate date medii lunare pentru perioada 2002-2010. Pe baza rezultatelor ob inute, este posibil s se afirme c pâraiele i râurile din Rezerva ia Biosferei Carpa ilor (RBC) pot fi folosite ca modele de referin pentru zonele antropizate. În acest scop s-a analizat concentra ia de substan e toxice (în special metale grele). S-a descoperit c atât factorii naturali, cât i cei antropogeni influen eaz concentra ia metalelor grele. Pentru a ob ine o imagine mai detaliat a st rii hidrologice a zonei cercetate se impune o l rgire a monitoriz rii hidrologice, nu numai din punct de vedere al zonei studiate cât i a parametrilor hidrologici calitativi investiga i. Ace tia sunt: elemente biogene (N, P), metale grele, radon i alte elemente toxice. Studii pedologice de hidrochimie i biogeochimie ar putea de asemenea face posibil urm rirea migra iei elementelor chimice în sistemul "precipita ii atmosferice -> sol -> plant -> animal -> om". Asemenea cercet ri ar permite studierea i acumularea unui mare volum de date prin m sur tori continue, ceea ce ar duce eventual la o implementare mai rapid a m surilor necesare de stabilizare i abordare a unor probleme ecologice probabile în dezvoltarea economic local, ceea ce nu ar mai exercita o presiune negativ asupra viului i a popula iei în particular.

INTRODUCTION

The Carpathian Biosphere Reserve (CBR) is a nature protection, research and ecoeducation institution, which aims for flora and fauna conservation in general, as well as their particular species and communities, both typical and unique ecosystems. It belongs to the World Network of UNESCO biosphere reserves, thus contributing to the global ecomonitoring, identifying main changes of ecosystems. Hydrochemical indexes (ingredients) of water bodies illustrate these changes in the best way, because they play an important role in physiological, bio- and geochemical processes, which occur is soils, water and plants. They define optimal living conditions for organisms and condition their biological productivity. Research of contaminators' distribution patterns allows getting a reliable picture of area's pollution parameters. The hydrochemical investigations, being a part of general monitoring, have been held at CBR since 2002.

The largest tributary of the Danube - the Tysa river - is made by confluence of the Chorna (Black) and the Bila (White) Tysa rivers in 4 km to the north of Rakhiv.

The Chorna Tysa starts on the northeastern slope of the Svydovets ridge at Okoly Mt. on the altitude of 1400 m a.s.l. It is 49 km long, catchment area is 567 km²; the river's basin totally lays in mountainous area, which defines its mountain regime and the structure of the valley. The valley is deep and slightly winding. A riverbed's width elevates from 10 to 25-50 m. Depth in midsummer period is -0.5-2.0 m; in flood season is raises up to 4-6 m. A stream speed in midsummer time if 1.0-1.5 m/s. Mean water flow is 12.3 m³/sec (Yatsyk et. al., 1991) (Bilyn village). Close to Yasinia on the left side the Lazeschyna river flows into the Chorna Tysa.

The Bila (White) Tysa starts on the western slope of the Chornohora massif in Korbul tract at around 1600 m a.s.kl. it flows from the east to west, separating the Chronohora range from Rakhiv mountains with its riverbed. This is a typical mountain river with great elevations (10 /), and deep, narrow valley, slightly winding, with steep forested slopes, which often hang over the river with their cliffs. The river is 19 km long, catchment area - 489 km² (Yatsyk et. al., 1991). Mean speed of flow is 2-3 m/sec, mean runoff – 13,5 m³/sec (Roztoky village).

Total length of the Tysa river constitutes 966 km, 209 km of which stretches in Ukraine. Partially it flows along the state border with Romania and Hungary. From its well and down the Ukrainian-Romanian border it stretched in the southwestern direction along the narrow valley with high slopes. Starting from the state border it takes a sudden turn westwards. On this section a Romanian river Viseu tributes into it (on the left).

This segment of the catchment area is the most humid in Ukraine with the densest river net (from 2,0 to 2,8 km/km²). It belongs to the Chornohora zone of the Maramure crystalline massif of the Carpathian folded region (Paparyha, 2010). The Chornohora zone with a great number of scales is represented by chalk Paleogene deposits. Chalk deposits are mostly concentrated on the north. Here belong Shypot, Yalovets, Chornohora and Stryi overcoats. There are four complexes in the Paleogene flysch: Paleocene massive Yamna sandstones and argillites of Maniave, Vyhoda, Popelska and Bystrytsia overcats; black non-limestone menilite schist; dark limestone argillites and sandstones of Polianytsia overcoat and Krosna series. On the surface along the northeastern edge of the Chornohora there are rocks of Skupicska, Hnyletska, Topilchanska, Probiynenkivska and Veretska overcoats (Paparyha, 2010). The most popular landmark of the area is the Chornohora massif with the highest peak of Ukraine – Hoverla Mt., which raises on the altitude of 2061 m a.s.l. next to it there are five more Carpathian mountain tops reaching over 2000 m.a.s.l.: Petros, Rebra, Brebeneskul, Pip-Ivan, Hutyn-Tomnatyk.

The Maramure crystalline massif is composed of Ptototersoi-Paleogene formations. Elevation here is 750 - 1940 m a.s.l.; the main mountain here is Pip Ivan of Maramure (1940 m). The mountain range is made up of hard crystalline rocks, which conditions a characteristic relief and specific soil cover, flora and vegetation (Paparyha, 2010). The Maramure ' relief is characterized by deep mountain valleys, numerous crests and peaks. The Kvasnyi stream catchment is located within the massif, which is the right tributary of the White Tysa. Great part of its area belongs to the Carpathian Biosphere Reserve.

MATERIAL AND METHODS

Water samples are analyzed in a chemical laboratory; we identified content of basic ions of salt composition: $SO_4^{2^-}$, HCO_3^- , CI^- , Ca^{2+} , Mg^{2+} , $Na^+ + K^+$, iron and nitrates in mg/dm³, overall liquid, and alkalinity in mg-equ/dm³ according to standard methodologies. The Ph indicator was identifies with an electrometric method by means of a device -150. All the devices used for the analysis were correspondingly verified.

To characterize the hydrochemical peculiarities of waters under study we used O. Alyokin classification, where a water class was defined by dominating acid ions, a group – by dominating cations, and a water type – by correlation between ions in equivalents (Kharchenko et. al., 1999).

The ecological evaluation of water quality was made according to the 'Methodology of water quality evaluation for surface waters by corresponding categories" (Kharchenko et. al., 1999).

RESULTS

Results of investigation for the period from 2002 to 2010 are given in the table 1.

Indexes of mineralization and ion water compositions, sums of ions, hydrogen ions concentration and some other ingredients are common for all water ecosystems. Their concentration can vary due to living organisms' and human activities, and natural factors (Paparyha et. al., 2010).

The domination in ion composition is as following: among anions - $_3$, the content of which fluctuates from 13,3 to 159,0 mg/dm³; among cations - $^{2+}$ (2,6 -46,1 mg/dm³) depending on the degree of mineralization; within the subalpine-alpine belt (Bilyi strem) Na⁺ can sometimes dominate. So, the water was mostly characterized as hydrocarbonate-calcium, and rarely – hydrocarbonate-natrium of the 1st, 2nd and sometimes 3rd types.

Ion $SO_4^{2^-}$ takes the second place after HCO₃⁻. Its minim content is 2,6 mg/dm³ (8,9 % of the overall mineralization) registered in water sample taken from Bilyi stream. The same place showed increase of sulphate content to 4,7 mg/dm³ (15,9 % of the overall mineralization) after heavy rains. It could be caused by acid rains, as feeding of the given stream is done by means of precipitation. In a snow melting period the sulphate content sometimes becomes higher – up to 26,5 mg/dm³ in the Tysa river close to the CBR headquarters (minimal value – 9,1 mg/dm³).

By the contamination with components of salt composition all waters belong to category 1 (Cl < 20 mg/dm³, SO_4^{2-} < 50 mg/dm³). The water of researched rivers and streams is fresh (ultra-fresh in alpine areas). The sum of ions was 29 – 240 mg/dm³ correspondingly: minimal – in the alpine areas with gradual increase downstream. Maxim values were found in the rivers: Tysa, Chorna Tysa, Kvasnyi stream. The least mineralization values are observed in snow melting season, and also in warmer period of the year when intensive rainfalls occur.

Table 1. Dynamics of hydrochemical composition of water in the upper Tysa basin (Ukrainian part)* (Rachiv, 2002 - 2010); *- a numerator stands for minimal and maximal meanings for analysis results, and a denominator stands for mean meaning

Ingredient	Bilyi Stream, waterfall, alt. 1550 m <u>5.84- 7,46</u> 6,49	Hoverla river, Ust- Hoverla <u>7,20-7,52</u> 7,36	Bohdan river, Lavka tract <u>6,40-7,70</u> 7,09	Kvaskyi stream, Holovach tract <u>6,38-7,75</u> 6,92	Bila Tysa river, Ust Hoverla <u>7.08- 8,05</u> 7,57	Chorna Tysa, Keveliv tract <u>6,17-7,40</u> 6,99	Tysa river, Piddil tract <u>6,69-8,68</u> 7,9
Hardness,	<u>0,18-0,37</u>	<u>0,56-1,30</u>	<u>1,17-1,80</u>	<u>0,82-0,2,2</u>	<u>1,14-1,15</u>	<u>1,44-2,35</u>	<u>1,37-2,80</u>
mg-	0,26	0,93	1,54	1,51	1,15	2,13	2,10
equ/dm ³							
mg/dm ³	<u>2,6-7,0</u>	<u>9,4 -18,0</u>	<u>17,3-28,1</u>	<u>13,8-38,6</u>	<u>17,4 -20,7</u>	<u>21,2-40,1</u>	<u>24,0-46,1</u>
	4,2	13,7	24,1	25,8	19,1	32,9	33,6
$Mg^{2+},$	<u>0,2 -0,9</u>	<u>1,1 -4,9</u>	<u>1,3 -7,3</u>	<u>1,6-3,3</u>	<u>1,2 –3,4</u>	<u>1,8-7,9</u>	<u>2,0-9,8</u>
mg/dm^3	0,6	3,0	4,1	2,7	2,3	5,5	5,3
$Na^{+}+K^{+}$,	<u>3,0-5,4</u>	<u>3,8 -5,9</u>	<u>2,3-9,3</u>	<u>4,2-8,4</u>	<u>4,4 -20,1</u>	<u>1,5-12,0</u>	<u>1,0-12,2</u>
mg/dm ³	4,5	4,9	5,6	6,2	12,3	5,8	7,5
HCO_3^- , mg/dm^3	<u>13,3 -22,2</u> 17,1	<u>34,9 -61,0</u> 48,0	<u>68,5-110,0</u> 86,6	<u>46,3-126,9</u> 85 4	<u>65,3 -91,5</u> 78,4	<u>76,1-130,0</u> 113,9	<u>73,0-159,0</u> 118,4
Cl, ⁻ ,	<u>1,6 -4,3</u>	<u>48,0</u> <u>3,5-4,7</u>	2,2 -3,6	85,4 <u>2,0 -3,2</u>	<u>3,5-3,6</u>	2,1-7,9	<u>2,1-10,4</u>
mg/dm ³	<u>1,0 -4,5</u> 3,1	4,1	4,0	<u>2,0-3,2</u> 2,7	<u>3,5-3,0</u> 3,6	$\frac{2,1-7,9}{4,7}$	$\frac{2,1-10,4}{4,7}$
SO_4^{2-} ,	2,6-4,7	4,5 -17	9,3-18,7	11,3-16,5	7,0-17	11,2-25,0	9,1-26,5
mg/dm ³	3,4	$\frac{4,5-17}{10.8}$	12,6	13,1	$\frac{7,0-17}{12,0}$	<u>11,2-25,0</u> 16,9	$\frac{5,1-20,5}{16,8}$
Overall	5,1	10,0	12,0	10,1	12,0	10,9	10,0
mineralizat ion, mg/dm ³	<u>29,0 -39,0</u> 33,0	<u>61 -108</u> 85	<u>108,9-167</u> 136,0	<u>81,1-197,0</u> 135,9	<u>102 -153</u> 128	<u>134-203</u> 180	<u>127 -240</u> 188
NO_3^{-} , mg/dm^3	1,10	<u>0,75-3,0</u> 1,88	<u>1,5-2,45</u> 1,82	1,80	$\frac{1,4-3,0}{2,20}$	2,95	$\frac{0,5-5,6}{2,35}$
Fe, mg/dm ³	0,01-0,02	<u>0,02-0,065</u> 0,042	<u>0,02-0,12</u> 0,07	0,04	0,05	<u>0,008-</u> <u>0,035</u> 0,017	<u>0,01-0,3</u> 0,07
Index	- , Na , I ,		, -			, I	, I

The overall water hardness is conditioned mainly by availability of dissolving compositions of calcium and magnesium and are changing depending on the soil type composing the watershed, as well as on the season (Kharchenko et. al., 1999). With the hardness around 4 mg-equ/m³ water is considered to be soft. The research areas are characterized by a gradual hardness raise if we move downstream: from 0.18 (alpine areas) up to 2.40 mg-equ/m³ (Tysa river). So, the conclusion is that all these waters are soft.

Mean p of the steams researched testifies to the fact that water is mostly characterized by either neutral or weak alkaline reactions. There were declines to slightly acidic pH in the spring that is related to a large number of admission of melt waters in watercourses. Maximum values of this index (over 8.5) indicates the river pollution, which was defined in the River Tysa during floods. In the highlands the water has a slightly acid reaction in most cases. Minimum value - 5.84 determined in a sample selected after undergoing significant precipitation (increase of the sulfate was observed at the same time). Thus, alpine streams are most vulnerable to acidification, as naturally their pH is already slightly acidic. To helps to promote a cross-border transfer of pollutants from atmospheric currents from the industrialized areas. This confirms previous studies (Paparyha et. al., 2010) held by the researchers of CBR.

The content of soluble iron compounds is depending on pH and redox processes occurring in it. MAC for iron < 0.3 mg/dm3. Some Carpathian rivers are characterized by slightly higher iron content because of purely natural causes. According to the chemical analysis, iron content in the investigated waters elevates from 0.008 to 0.3 mg/dm3.

For NO3-(MAC = 40 mg/dm3) - in all cases there was slight increase downstream (0,75 - 5,6 mg/dm3). This proves a very little nitrate injection downstream of watercourses.

Therefore, we highlighted the environmental assessment of water quality by general indicators. But equally important is the assessment of water quality is detection of specific toxic effect of pollutants such as petroleum products, phenols, organochlorine insecticides used in agriculture, heavy metals, surfactants, etc. According to previous research (Kharchenko et. al., 1999) in 1991 the situation of water quality indicators for specific toxic effect on the Ukrainian part of the upper Tysa basin was rather unfavorable. This particularly applies to water pollution with heavy metals that come in these watercourses (Table 2). The concentration of heavy metals occurs due to their appearance both from anthropogenic sources and from natural ones.

River	Cu	Zn	Cr	Fe	Mn	Ni	Cd	Pb
Chorna	7.2-19.3	17.4-	0.0-13.2	30.0-40.0	7.2-4.3	0.0-18.1	1.0-6.0	19.5-40.3
Tysa		171.2						
Bila Tysa	1.6-9.2	18.3-	0.0-6.9	20.0-50.0	7.2-23.7	0.0-19.8	0.0-7.5	11.1-36.0
		224.7						
Shopurka	6.4-33.8	52.3-	0.0-4.5	40.0-60.0	3.6-11.4	0.0-14.4	1.3-5.3	12.6-28.9
		171.4						
Tysa	2.6-86.3	29.9-	0.0-20.8	30.0-	3.9-29.2	0.0-37.8	0.0-10.2	12.2-65.9
		592.1		100.0				

Table 2. Water quality characteristic in the Ukrainian part of the upper Tysa river basin according to toxic elements content dated to 1991 (Kharchenko et. al., 1999).

The concentration of most toxic substances considered in the waters of the mentioned watercourses is higher then general. The main reason for this was definitely a time of intense anthropogenic pressure, which was reinforced by natural factors. It should be noted that the

Carpathians are geochemical provinces with high concentrations of heavy metals (Kharchenko et. al., 1999). The ill-conditioned (too much or lack) content of heavy metals and other toxic elements in soils, waters and plants of the Chornohora massif of CBR and surrounding areas as human-induced and natural genesis indicate studies conducted by CBR researchers in 2005-2009 (Kkriuchenko et. al., 2009; Paparyha, 2010). According to (Kkriuchenko et. al., 2009; Paparyha, 2010) to present data, the situation is much better thanks to polluting enterprises' collapse (factories of artificial fur, pulp and paper plant, condenser plant and its affiliates, and others which dumped waste production in the abovementioned watercourses) and the transfer of large areas within the catchment to the management of CBR.

CONCLUSIONS

Watercourses are major sources of fresh water needed for various human needs and for support plant and animal life. They play a unique role of environmental indicators not only of aquatic ecosystems and the whole area of its water intake from the atmosphere and terrestrial ecosystems. The state of small rivers is defined as the surrounding watershed. In its turn, human health depends on the health of these rivers, as the 80% minerals (calcium, magnesium, sodium, potassium, phosphorus and others) arrive in a living organism with water (Paparyha, 2010). Therefore, especially important is to determine poelementno of chemicals in water.

According to research results, watercourses in the Chornohora massif of CBR can be used as a benchmark during water analysis in anthropogenically-affected areas. It is important to expand the hydrochemical monitoring not only in size but also in quantitative hydrochemical parameters such as: nutrient elements (N, P), heavy metals, radon and other toxic elements. Concurrent studies of soil geochemical and biogeochemical studies would enable to trace the migration of chemical elements in the system to rainfall -> soil -> plant -> animal -> man.

This kind of research will help to explore and accumulate a large number of continuous measurement and control observations, allowing time to take necessary measures to stabilize and help resolve environmental problems within the economic development of the national economy that would not have harmful effects on people. Only in this case it is possible to predict ecological state of the environment for timely removal of natural and anthropogenic factors impact on the health and biota in general.

REFERENCES

- Biogeochemical provinces of the Transcarpathia / N. O. Kkriuchenko, P. S. Paparyha, Y. K. Osadchuk // Expedition and ecological geochemistry. Lviv. 2009, No. 1 (9) – C.55-99. (in Ukrainian)
- Geochemistry of heavy metals in natural habitats of the Crapathian Biospehre Reserve (within Chornogora massive and adjacent areas / P.S. Paparyha // Ph.D. in Geochemistry. Speciality 04.00.02 – Geochemistry. – Lviv 2010. – 113 (in Ukrainian)
- Hydtoecological state of the Tysa river basin / Kharchenko T.A., Liashenko .V., Ovcharenko ..., m Y.V. Kyiv. 1999. 152 (in Ukrainian)
- 4. Studies on chemical content of snow cover of highest peaks in Chornogora and Svydovets massives of the Carpathian Biospehre Reserve / P.S. Paparyha, L.I. Pipash, A.V. Vekliuk // Materials of international scientific conference Yaremche, 2010. (in Ukrainian)
- 5. Chronicles of nature of the Carpathian Biospehre Reserve, Rachiv, 2002 2010. (in Ukrainian)
- 6. Small rivers of Ukraine: Manual / A.V. Yatsyk, L.B. Byshovets and others; editor. A.V. Yatsyk. .: Urozhai Publisher, 1991. 296 p. (in Ukrainian)

ECOLOGICAL AND GEOCHEMICAL FEATURES OF THE RAKHIV-TYSIANSKA TECTONIC ZONE OF THE UKRAINIAN CARPATHIANS

Petro PAPARYHA *, Ivan DYORDYAY ** and Mykola TATSIUK **

* Carpathian Biosphere Reserve, Krasne Pleso St. 77, Rakhiv, Ukraine, UA-90600, cbr@rakhiv.net.ua ** Rahiv Central County Hospital, Karpatska Street 1, Rachiv, Ukraine, UA-90600, ms.diordiay@inbox.ru, cbr@rakhiv.net.ua

KEYWORDS: tectonic zones, chemical content, mineral springs, human health, Ukrainian Carpathians.

ABSTRACT

The article deals with the ecological and geochemical features of the Rakhiv-Tysianskyi transverse fault, and its probable impact on the health of the residents living in the area it affects. An attempt was made to identify cause and effect relationship between increased sickness rate and non-standard content (low or excessive) of elements in the groundwater, which is widely used by the residents as medicinal and drinking water. Particular emphasis is placed on the results of investigations of mineral water with a small water discharge. These springs have no commercial value, but they are all located in the area affected by the above-mentioned fault. Due to the content of toxic elements in the investigated groundwater springs the water cannot be used as drinking water on a daily basis. This water can be recommended (on condition that more research is carried out by physicians) to be used only as medicinal, i.e. only measured amounts of it should be used.

ZUSAMMENFASSUNG: Ökologische und geochemische Kennzeichen des tektonischen Gebietes Rakhiv-Theiß in den Ukrainischen Karpaten.

Der Artikel befasst sich mit den geochemischen und ökologischen Merkmalen der transversalen Rakhiv-Theiß Verwerfung und ihrem wahrscheinlichen Einfluss auf die Gesundheit der im betroffenen Gebiet ansässigen Bevölkerung. Es wurde ein Versuch gemacht, die Beziehung zwischen Ursachen und Auswirkungen einer steigenden Erkrankungsrate und nicht Standard gemäßem Gehalt (niedrig oder übermäßig hoch) von Elementen im Grundwasser zu identifizieren, das von den Ansässigen als Medizinal- und Trinkwasser in hohem Maße genutzt wird. Besonders Schwerpunkt wird auf die Ergebnisse der Untersuchungen von Mineralwasser mit geringem Abfluss gelegt. Diese Quellen haben keine kommerzielle Bedeutung, liegen jedoch alle in dem Gebiet der genannten Verwerfung. Bedingt durch den Gehalt an toxischen Elementen in den untersuchten Grundwasserquellen, kann das Wasser nicht als tägliches Trinkwasser genutzt werden. Dieses Wasser kann - unter der Bedingung weiterer Forschungen durch Physiker - nur zur medizinischen Verwendung, d.h. nur in dosierter Menge empfohlen werden

REZUMAT: Tr s turile ecologice i geochimice ale zonei tectonice Rakiv-Tysianska din Carpa ii ucrainieni.

Lucrarea prezint caracteristicile ecologice i geochimice ale faliei transversale Rakhiv-Tysiansky i posibilul s u impact asupra s n t ii localnicilor din zona afectat de ea. S-a încercat identificarea rela iei cauz - efect dintre rata crescut de îmboln vire i con inutul cu dozaj aleatoriu din pânza freatic, a c rei ap este folosit de localnici pe scar larg ca medicament sau ap potabil. O aten ie deosebit se acord rezultatelor studiului apelor minerale cu un debit mic. Izvoarele nu au nici o valoare comenrcial, dar ele sunt localizate în zona afectat de falia men ionat mai sus. Din cauza con inutului de elemente toxice din izvoarele cercetate apa nu poate fi consumat pentru nevoile zilnice. Aceast ap poate fi recomandat (în condi iile în care se vor face mai multe cercet ri asupra ei de c tre medici) s fie folosit numai ca medicament, adic numai în anumite doze.

INTRODUCTION

Problems of health and its dependence on the ecological and geochemical environment are considered under the condition that trace elements come from various natural and anthropogenic sources. Special attention has been recently paid to the study of the impact of anthropogenic factors on the population health [1].

However, the study of the impact of natural factors on ecological and geochemical environment is limited, so the problem of the influence of natural factors on the environment remains insufficiently studied, especially in tectonically active areas where people live.

In the era of orogenesis, deep-seated strike-slip fault structures were intensively developing within the geosynclinal areas. Among them, according to the movement of mobile belts, there can be distinguished longitudinal, transverse and diagonal deep-seated faults (Khayin, 1964). However, during the early and middle stages of geosynclines longitudinal and diagonal deep-seated faults dominated, while the transverse ones appeared at the final stage of geosynclines development and may be regarded as deep-seated faults that cross not only the geosynclines, but also the neighboring platform.

Rakhiv-Tysianskyi transverse fault (Fig. 2) is the southern part of such a fault that crosses the Carpathian mountain system along the valley of the river Tysa, it further crosses Gorgany and Precarpathian trough near Nadvirna village in the north and reaches the East European platform in the north-northeast. This fault is well seen on the results of geoindicational aero- and space images decoding implemented by O. M. Colodiy.

It is believed [3, 6] that the upper mantle and deep parts of the crust are connected with the surface of the planet through deep and regional faults. The fluids have been coming from the deep horizons to the ground through deep fault structures, volcanic channels or diffuse along the areas of tiny fractures etc. [3, 6]. During the faults activation, preconditions for geophysical, geochemical, biogeochemical, hydrochemical and other abnormalities are created within their zones and areas affected by them.

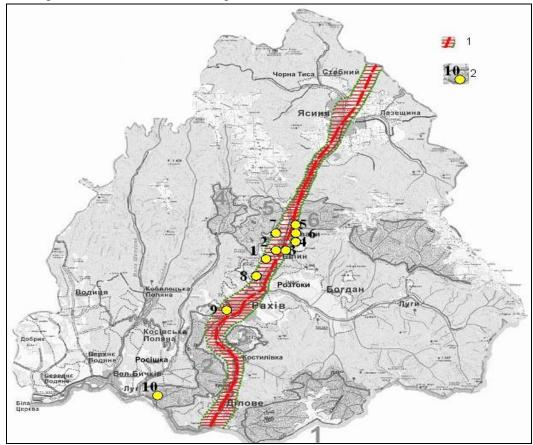
Previous studies [6] have discovered that most settlements are situated along the rivers, whose river beds are controlled by the tectonic faults zones, i.e. are directly situated in the areas affected by deep-seated fault structures.

Such zones of tectonic activation are characterized by a significant intensification of fluids which include chemicals typical for deep hydro geochemical zones. These include heavy metals, radon, fluorine, chlorine, sodium, potassium, lithium, arsenic, mercury and many others [5, 6], which change ecological-geochemical condition of the environment and affect the health of the population.

Some scientific researches which deal with the study of the impact of natural geological factors on the environment [4, 5, 6] directly indicate the presence of such influence. In particular, within the Lviv region, at the junction of the Carpathians, Precarpathian trough and the East European platform there was discovered a direct relationship between residents' health and location of settlements relative to various deep-seated and regional tectonically active faults and fluid permeable faults as well as minerals deposits [6].

Since the human body gets trace elements mainly through drinking water [1], main importance is attached to the study of distribution patterns of heavy metals, lithium, fluorine, arsenic, iodine and other chemical elements in different types of drinking and mineral water.

Heavy metals and other elements appear in groundwater mainly due to "leaching" of the rocks which are enriched with heavy metals [1]. As for lithium, fluorine, iodine, arsenic and some other elements, they come in natural water from deep hydrogeochemical zones in the areas of tectonic activation. This was well illustrated by the study of the fluoride distribution in drinking waters of Ukraine and their impact on endemic disease [1, 2].



Figue 2: Location of the studied mineral springs; 1 - Rakhiv-Tysianskyi transverse fault, 2 - mineral springs and their numbers.

The same dependence of health on a number of natural factors was established in Rakhiv district (Fig. 2), where the impact of Rakhiv-Tysianskyi transverse fault of the Carpathians is of special importance. [4, 5]

On the territory of the investigated area there are ore deposits and many ore and nonmetallic minerals, in particular, the area is rich in groundwater. The numerous springs of fresh and mineral water are widespread throughout the area. A group of researchers [4, 5] has conducted a research on the dependence of residents' health on the location of settlements relative to the tectonically active zone and fluid permeable faults area connected with Rakhiv-Tysianskyi transverse faults of the Carpathians. According to the processed statistical data on sickness rate and mortality for the period of 1992 - 2004 within Rakhiv-Tysianskyi fault and beyond, it has been established that within the area affected by the fault the average sickness rate and mortality indicator in all nosological groups (with the exception of the respiratory system) is significantly higher than that outside the fault area. Mortality rate indicator due to cancer is distinguished especially clearly. (Fig. 1)

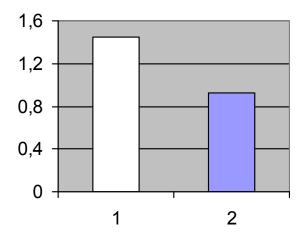


Figure1: Histogram showing the dependence of cancer death rate on the possible impact of the fault; The area affected by Rakhiv-Tysianskyi fault, 2 - outside the area affected by the fault.

In order to establish the cause and effect relationship between increased sickness rate and mortality of the population living in the area affected by Rakhiv-Tysianskyi transverse fault (Fig. 2) and the likely impact of this fault, ecological and geochemical characteristics of mineral water, which is used by the resident as drinking and medicinal water, were identified. The content of trace elements, whose prolonged deficiency or excess leads to metabolic disorders and diseases, was defined with a view to achieving the objective.

MATERIALS AND METHODS

The identification of heavy metals in water was carried out with the help of atomic absorption spectrophotometer C-115 and "Saturn 3"; Li was measured with the help of PAZH-1 using emission flame photometry; nitrates and fluoride, chloride - with the help of potentiometry. Analytical studies were carried out in the laboratory of the M.P. Semenenko Institute of Geochemistry, Mineralogy and Ore Formation, the National Academy of Sciences of Ukraine.

The study covered a total of 10 springs (Fig. 2) used by the residents for drinking. Water temperature in the springs is $6 - 9^0$, except the spring #10 where the water temperature is $23-25^0$ (water has specific hydrosulfide smell). All waters have weak mineralization - up to 0.7 g/liter.

RESULTS AND DISCUSSIONS

The water was collected from the springs so that we could identify NO3-, pH, Eh, Ni, Zn, Fe, Li, Co, Cu and other elements. The table shows the data of several elements, the others are within the MPC. Results of the analytical studies are presented in the table 1.

Spring no.	Ni	Fe	NO ₃	Li	pН	Eh
		mg/dm ³				LII
1	0.10	0.50	0.30	1.87	5.60	250.00
2	0.10	0.50	0.37	15.14	5.60	230.00
3	0.10	0.50	0.37	13.15	5.70	250.00
4	0.10	0.50	0.15	1.87	5.95	265.00
5	0.10	0.50	0.20	2.97	5.20	260.00
6	0.04	8.61	3.75	21.04	5.80	135.00
7	0.06	4.10	0.50	2.97	6.25	120.00
8	0.04	0.50	0.33	1.56	5.90	220.00
9	0.12	0.11	4.25	25.39	6.35	150.00
10	0.10	0.50	0.10	8.22	7.20	215.00
MPC according to Sanitary Rules and Regulations 2.1.4.559-96	0,.1	0.3	45.0	0.03	6.5 - 8	

Table 1: The chemical content of water in mineral springs.

The groundwater is characterized by a high content of lithium, nickel and iron. Given the MPC for drinking water it should be noted that the MPC in some springs was exceeded: Li - by 830 times (springs No. 6 and 9), Fe - by 28 times (spring No. 6).

A significant increase in the content of some chemical elements (Li, Ni, Fe) in natural waters of the springs located in the area of Rakhiv-Tysianskyi transverse fault was identified for the first time. The largest concentration of Li was observed in waters found in the areas where fault structures are crossed (Rakhiv, Kvasy, etc.) which may be a geochemical indicator of the presence of intersection knots of faults with different directions.

The intersection zones of multidirectional tectonic faults, where the groundwater with high content of toxic elements used as medicinal and drinking is discharged, are the areas of environmental risk and need special medical and geochemical studies.

The identified features of toxic elements impact on geochemical environment in the area of Rakhiv-Tysianskyi transverse fault is the basis for developing measures for population health improvement and conducting further research.

CONCLUSIONS

The patterns of toxic elements distribution in groundwater were identified during the geochemical study of groundwater in the area of Rakhiv Tysianskyi transverse fault of the Carpathians. It was found out that MPC was exceeded in the water of some springs: Li – by 830 times (springs No. 6 and 9), Fe – by 28 times (spring No. 6). These springs are located in the area of tectonic faults and what is the most important - this area is densely populated with people, making it the area of environmental risk. Thus, as to the content of toxic elements, the groundwater from the studied springs is not allowed to be used as drinking on a daily basis. This water can be recommended (on condition that more research is carried out by the physicians) to be used only as medicinal, i.e. only measured amounts of it can be used.

Nonstandard content of trace elements (heavy metals, fluorine, iodine, arsenic, lithium, etc.), entering the groundwater along Rakhiv-Tysianskyi fault, is the basis for further comprehensive geochemical studies. Only in this case the prediction of changes in the environment and timely removal of natural and anthropogenic harmful effects on human health is possible.

Setting up the landscape-geochemical monitoring of settlement areas of the Carpathian region and collection of sufficient statistical data through continuous measurement and control observations in the future would enable us to develop the necessary regulatory measures to stabilize and eliminate environmental problems associated with the negative impact of both natural and anthropogenic factors on environment in general and the health of people in particular.

REFERENCES

- Zhovynskyi E. Y., Kuraeva I.V., Kryuchenko N.O. Ecological geochemistry and medicine / / Mineral journal. - 2004. - 26, 2: - P.17 - 24. (in Russian)
- 2. Kryuchenko N.A., Paparyha P.S., Osadchuk J.K. Biogeochemical provinces of Transcarpathia // Search and environmental geochemistry. 2009. 1 (9) P. 53-55. (in Ukrainian)
- Osyka D.H. Fluid regime of seismically active regions / D.H. Osyka. Moscow: Nauka, 1981.
 204 p. (in Russian)
- 4. Popivnyak I.V., Paparyha P.S., Kril S.Y., Tsikhon S.I., Tatsyuk M.M. Sickness rate trends in the area of Rakhiv-Tysianskyi transverse fault of the Carpathians / / Herald of the Lviv National University // Geological Series, 22.-2008.-P.151-163. (in Ukrainian)
- 5. Popivnyak I.V., Paparyha P.S., Kril S.Y., Tatsyuk., M.M.Tsikhon S.I. The urgency of environmental monitoring in the areas affected by active faults of the Carpathians / / Development of Protected Areas in Ukraine and the creation of pan-European Ecological Network / / International Scientific Conference November 11-13, 2008. / / Rakhiv 2008. P.334-340. (in Ukrainian)
- Popivnyak I., Kolody O., Bilinsky B., Loboyko M., Melnyk N., Kolodiy M., Shevchuk V. On the effects of fluid "breathing of the Earth" on human health (according to Lviv region data) // Shevchenko Scientific Society researches, Vol. II, Ecotechnology, 1998. (in Ukrainian)

INFLUENCE OF ALLUVIAL DEPOSITS ON SOIL PROPERTIES OF THE FLOODPLAIN OF THE FOOTHILL CURRENT OF THE RIVER TYSA

Oleg ORLOV * and Oksana VOVK **

* State Museum of Natural History NAS of Ukraine, Teatralna Street 18, Lviv, Ukraine, UA-79008, orlov_oleg@mail.ru

* State Museum of Natural History NAS of Ukraine, Teatralna Street 18, Lviv, Ukraine, UA-79008, oksana@museum.lviv.net

KEYWORDS: floodplain soils, alluvial deposits, human impact, upper Tysa floodplain, Ukrainian Carpathians.

ABSTRACT

The influence of alluvial deposits on the properties of major floodplain soils of the river Tysa's foothill current was studied. It was found that at the channel banks of the floodplain, where sand and sandy alluvial material have been deposited, alluvial turf soils (Haplic Fluvisols (Eutric Arenic)) were formed. The soils of the same type that have been drained have different structure and properties, which has caused a change in their classification (Haplic Arenosols (Eutric)). In the places where levees are absent or are far away from the riverbed, alluvial meadow-bog soils Gleyic Mollic Fluvisols (Eutric Siltic) are formed. Water-physical and physical-chemical properties of soils have deteriorated due to the influence of land reclamation, which causes changes in the direction and intensity of soil formation process and thus cause the change of the type of soil to Protohistic Umbric Gleysols (Distric Siltic). The processes of soil formation and functioning are restructured at the reclaimed areas, which caused the loss of the alluvial properties of the soils and their change of type.

ZUSAMMENFASSUNG: Der Einfluss der alluvialen Ablagerungen auf die Eigenschaften des Auenbodens am Fuß der Terrassen des Theiß-Flusses.

In vorliegender Arbeit werden die Ergebnisse der Untersuchungen über den Einfluss der alluvialen Ablagerungen auf die Bodeneigenschaften im Hochwasserbett der Theiß untersucht. Es wurde festgestellt, dass sich in den Auen am Rande des Flussbettes, wo sich Sand sowie sandige Alluvionen ablagern, alluviale Torfböden bilden. Böden vom gleichen Typus, die drainiert wurden, haben andere Strukturen und Eigenschaften, die Änderungen in ihrer Klassifikation erfordern. In Abschnitten, an denen die Dämme fehlen oder in größerer Entfernung vom Fluss liegen, bilden sich sumpfige Schwemmböden, mollische Gley-Auenböden. Die physischen oder die physikalisch-chemischen Eigenschaften des Wassers werden durch die Kulturlandgewinnung zerstört, da diese Veränderungen in Richtung und Intensität der Bodenbildung verursacht und einen Wechsel des Bodentyps zu einem Protohistisch-umbrischen Gleyboden bewirkt. Die Bodenbildungsprozesse und Funktionen werden in den Gebieten mit Landnutzung umstrukturiert und bestimmen den Verlust der alluvialen Eigenschaften im Boden sowie den Wechsel des Bodentyps. **REZUMAT**: Influen a depozitelor aluviale aspura propriet ilor solului de lunc de la baza teraselor actuale ale râului Tisa.

S-a studiat influen a depozitelor aluviale asupra propriet ilor solului din lunca major a râului Tisa. S-a constatat c pe malurile albiei din lunc , unde nisipul i aluviunile nisipoase sunt depozitate se formneaz soluri de turf aluvial (Haplic Fluvisols (Eutric Arenic)). Solurile de acela i tip care au fost drenate au structuri i propriet i diferite, care genereaz schimb ri în clasificarea lor (Haplic Arenosols (Eutric)). In zonele în care lipsesc digurile sau se afl la o distan mare de albie, se formeaz soluri ml tinoase aluviale, Gleyic Mollic Fluvisols (Eutric Siltic). Propriet ile fizice ale apei sau cele fizico-chimice ale solurilor sunt deteriorate din cauza influen ei îmbun t irilor funciare, care genereaza schimb ri în direc ia i intensitatea form rii solului i deci schimbarea tipului de sol în Protohistic Umbric Gleysols (Distric Siltic). Procesele de formare i func ionare a solurilor sunt restructurate în zonele regenerate , determinând pierderea propriet ilor aluviale în soluri i schimbarea tipului lor.

INTRODUCTION

The Transcarpathian lowland with its mild warm climate and sufficient humidification has been a suitable area for farming for a long time. More than 150 years ago people found a way to transform wetlands and boggy habitats into farming areas by changing their ecological potential completely. Tysa's riverbed and its tributaries adjusting began in the middle of XIX century due to the railways construction. At present reclamation is considered very carefully and critically, but due to continuous drainage unique biotope complexes of plains were lost forever. If the impact of drainage on average river flow indicators is still open to question, the statement that this type of economic activity reduces the flooding of floodplain landscapes is undisputable and even axiomatic. It prevents the natural improvement of soil through inclusion of silt, which is rich in nutrients, in soil formation processes.

The researchers have been paying attention to the problems of floodplain soil formation and economic use of alluvial soil (Williams, 1948, Voronova, 1960, Elenevskyy, 1936, Skvortsov, 1959), but because of the dynamic and multidirectional alluvial soil processes the received data is not always possible to interpolate for the soil of certain landscapes, such as the Transcarpathian Lowland. This is especially connected with the impact of flood waters and silt, which is carried by them, on the properties of soils and changes in their properties and functions after hydro melioration measures.

MATERIALS AND METHODS

The research was conducted throughout 2005-2011 within the foothills of the river Tysa (Tisza, Tisa; Tyachiv and Khust districts of the Transcarpathian region). To determine the changes in the soil properties of the floodplain complexes, a number of research areas in natural and drained parts of the floodplain of the Tysa's upper course were set. Morphological, water-physical and physical-chemical properties of the soils were studied. Laboratory and analytical studies were carried out with the help of conventional methods (Arinushkina, 1970 and Kolos, 1964). Factorial ecological principles developed by O.N. Sokolovsky Research institute for soil science and agrochemistry (Polupan, 1981) and profile-genetic principle adopted for the WRB nomenclature (*, 2007) were used for soils classification.

RESULTS AND DISCUSSIONS

The river Tysa originates in Polonynsko-Chornohorskyi region of the internal anticlinal zone of the Carpathians, which is composed of Cretaceous and Paleogene flysch [9]. However, it crosses the geological structures of all ages on its way - from relict volcanic to the Neogene ones, which determines the diverse composition and properties of alluvium deposited in its floodplain.

The structure of floodplains soil of the main rivers of the Transcarpathian lowland is formed by the soils of three large groups, which differ in terms of genesis and properties, belonging to alluvial, and half-hydromorphic and hydromorphic types (Orlov and Vovk, 2008). However, the specific hydrogeological conditions of the floodplain of the Tysa's foothills caused the dominance of the turf and bog (meadow bog) soil. Actually, these soils are equally prevalent within both natural and drained floodplain.

Due to the high speed of Tysa's current, rubble and sand river deposits are typical for the foothill floodplain of the river. The deposited silt forms channel banks and covers the floodplain with sandy, loamy predeposited rocks. River silt with a high content of physical clay fractions is accumulated only in micro-depressions of central parts and fluvial terraces of the floodplain.

In the channel bank of the floodplain, where sand and sandy alluvial deposits are deposited with weak alkaline soil reaction (pH 6,9-7,0), very low hydrolytic acidity, dominance of absorbing complex of exchange cations Ca and Mg (Vovk and Orlov, 2008), alluvial turf soils (Haplic Fluvisols (Eutric Arenic)) are formed. Alluvial turf soils are azonal soils formed by layers of fresh river alluvium on well drained sandy-pebbles stony deposits. Turf floodplain soils are the only type of alluvial soils with good water filtration. It is facilitated by both alluvium grain size and close location to the riverbed, which is a natural drainage for groundwater, determining the slope of the level of their bedding from the terrace to the riverbed. Given the conditions of formation, alluvial turf soils of the channel banks are heavily layered, but without a clear genetic horizons that are not identified by the majority of morphological characteristics. Definition of the lower limit of the soil profile has always been controversial.

Due to a high content of absorbed bases in the absorbing complex the studied soils are characterized by very low hydrolytic acidity. Its value does not exceed 0.4 mg \cdot equiv per 100 g of soil (Tab. 1) which correlates with the values of this indicator in the silt deposited in the channel banks of the floodplain. Calcium dominates in the absorbing complex of turf soils, due to its significant content in alluvial deposits and lower, compared to Mg and univalent cations, substitution and displacement. Its relative content amounts to 60-70% of the cation exchange capacity and is barely changed in the profile. In general, the studied soils are low in humus, and humin dominates in humus composition, it is the most decomposition resistant group of humus substances.

The drained soils of the same type that are common in the places where there are no dams and have different structure and properties, which changes their classification - Haplic Arenosols (Eutric). The main diagnostic feature that distinguishes drained soils of floodplains from the alluvial ones is the absence of sedimentation. The cumulative balance of the substances, formed by periodic changes of flooding and flood waters dissipation, is replaced by the regime of capillary- soil saturation, and then completes departure of profile from groundwater with the development of flushing (automorphic) soil formation. The soil profile becomes more powerful with better differentiation of genetic horizons. Unlike in alluvial soil

the roots run through humus horizons with a distinct shift to lower horizons. However, without annual inflow of big organic-mineral river material the soils become thickened and destructed. The slowed filtration processes cause a lack of air in the layers full of roots. The increase of acidity in the drained soils is accompanied by the decrease in soil bases (Table 1), which provided the flushing regime is intensified can lead to poor access of nutrients to plants.

Table 1: Properties of turf soils of natural reclaimed floodplains of the foothill part of the river Tysa; Note: pH (H2O) - actual acidity, pH (KCl) - exchange acidity H - hydrolytic acidity; V - degree of saturation by the bases.

Indicator and		Humus, %		Ca	g	V, %				
depth (cm) of	(H_2O)		mg * e	ekv/100 g of	soil					
horizon			υ							
Alluvial turf soil (Haplic Fluvisols (Eutric Arenic)) of the natural floodplain										
, 2-8	6.8	2.48	0.35	12.0	4.8	97.96				
, 8-50	6.9	1.88	0.30	10.0	3.2	97.78				
Turf se	oil (Haplic A	Arenosols (Eu	tric)) of the re	eclaimed flood	plain					
Н, 2-23	6.4	2.41	0.65	9.2	4.1	95.34				
HP, 23-42	6.4	0.81	0.45	8.4	3.0	96.20				
P, 42-59	6.1	1.68	0.83	11.0	6.2	95.40				

In the places where levees are absent or are far away from the riverbed the flood waters carry smaller factions to the heart of the floodplain. Flood water is trapped in the lower places for a longer time compared to other areas of the floodplain, and provides an active accumulation of fine-grained, loamy, and rich in organic and mineral substances river silt on the soil surface. Under these conditions, alluvial meadow-bog soils Gleyic Mollic Fluvisols (Eutric Siltic) are formed. Transformation of plant residues takes place under variable aerobically-anaerobic conditions which intensify humification of organic matter and its accumulation in the form of coarse-grained humus horizon with traces of gleyzation. When it comes to alluvial meadow-bog soils this horizon is well humificated, up to 25 cm with a gradual, not clearly marked transition to lower horizons. According to the grain-size properties the alluvial meadow-bog soils are defined as loamy dusty ones. Similar to other types of alluvial soils, the upper humus horizons of meadow-bog soils are characterized by a correlation of grain-size fractions through participation in river silt soil formation. Among the clay fractions, coarse and fine dust fractions dominate, their share varies from 24% to 32%.

Acidification of the studied soils is a result of intensive development of gleyzation processes when organic compounds with acidic properties are formed. Therefore, humus horizons of alluvial meadow-bog soils are characterized by medium acid reaction of soil solution. Calcium predominates among the cations in the absorbing complex of the studied soil, it accounts for 69-73% of exchange bases (Tab. 2). The dominance of calcium in the absorbing complex is due to the high content of this element in silt and its low ability to leave the absorbed state.

Indicator and depth (cm) of horizon	(H ₂ O)	Humus , %	mg * ekv	g il	V, %						
Alluvial meadow-bog soil (Gleyic Mollic Fluvisols (Eutric Siltic)) of natural floodplain											
Hd, 0-6	5.1	6.25	4.56	23.4	8.9	87.63					
Hgl, 6-22	5.0	4.62	4.50	23.0	9.0	87.67					
Phgl, 22-42	4.3	3.00	5.68	23.0	9.0	84.93					
Meadow-bog soil (Protohistic	Umbric Gley	sols (Distric S	iltic)) of reclai	med fl	oodplain					
H (gl), 7-19	4.0	4.21	12.46	2.8	2.1	28,23					
H gl, 19-42	3.8	3.27	15.65	3.0	2.6	26.35					
Phgl, 42-68	4.0	0.95	10.61	3.6	3.0	38.35					
PGl, 68-85	3.9	0.57	10.76	4.7	3.2	42.34					

Table 2: Properties of meadow-bog soils of natural and reclaimed floodplains of the foothills of the river Tysa.

A significant transformation of soil properties of reclaimed floodplain causes the changes in the direction and intensity of soil formation process and thus the change of the soil type of to Protohistic Umbric Gleysols (Distric Siltic). There is a significant deterioration of water-physical and physical-chemical properties in drained soils due to the cessation of silt flow and gleyzation of entire soil thickness. The processes of primary organic humification are slowed and humus horizons get the traces of turf. Compared with natural floodplain soils, the investigated soils are characterized by significantly higher exchange and hydrolytic acidity, lower content of humus and catastrophic drop in the content of exchange cations in the absorbing complex. Thus, the soils of reclaimed floodplain are characterized by unfavorable conditions for the functioning of most plant communities. High exchange and hydrolytic acidity lead to weakening of microbiological activity, slowing the process of mineralization of organic residues down, worsening of plant nutrients supply. Hence, it has important limitative influence on the development of most vascular plants, because the solubility of aluminum and magnesium compounds to concentrations that are toxic for plants increases under such conditions. Obviously, specific plant communities, where groups of acidophilic species dominate, develop in the studied soils.

On the reclaimed areas, the processes of soil formation and functioning are being changed and sometimes they are irreversible. Investigation of acquired characteristics and diagnostic parameters enable us to talk about the loss of alluvial properties by reclaimed soils and change in their type

CONCLUSIONS

Alluvial deposits (silt) that are annually accumulated in the floodplain of the Tysa river is organic and mineral substance, which is characterized by high heterogeneity, directs the soil formation in the floodplains of rivers and is an important factor in the functioning of floodplain ecosystems. Being sorted by river currents and redeposited in different floodplain areas, they are actively involved in soil formation processes. Optimal and balanced conditions for biota development are formed in such alluvial soils. Large-scale hydro melioration measures violate internal groundwater regimes creating specific obstacles for the soil ecosystem. Soil balance restoration is a long process that is accompanied by the elaboration of

adaptive mechanisms to overcome stress in human altered soil environment by certain groups of biota.

Having compared the properties of alluvial and reclaimed soils, we can estimate the depth of indirect anthropogenic transformation of the latter and determine the natural and anthropogenic soil formation.

REFERENCES

- 1. Arinushkina E.V., 1970. Guidelines on chemical analysis of soils. Moscow: MGU publisher 310 p. (in Russian)
- Williams V.R., 1949 Paedology: selected works in 2 Vol. Moscow: State agriculture publisher - Vol.2, Part 2: Ice deposits of the North of USSR. Tundra zone. The soils of the forest- meadow zone. - 538 p. (in Russian)
- 3. Vovk O., Orlov O., 2008. Alluvial deposits of Transcarpathian lowland rivers and their role in the floodplain soil formation/ / Genesis, geography and ecology of soils. Lviv- 113-120 p. (in Ukrainian)
- Voronova E.P., 1960. Processes of soil formation and classification of floodplain soils of the steppe zone of Central chernozem zone/ / Paedology. - 7. - 43 - 52. (in Russian)
- 5. Elenevskyy R.A., 1936. Floodplains study and reclamation. Moscow: VASHNYL publisher. 100 p. (in Russian)
- Orlov O.L., Vovk O.B., 2008. Classification of floodplain complexes soils (the Transcarpathian lowland) / / Proceedings of the Shevchenko Scientific Society, Vol. XXIII, Environmental collected volume-4. - Lviv. - 86-97 p. (in Ukrainian)
- 7. Polupan N.I. and others K.: Urozhaj, 1981. Field soils identification. 320 p. (in Russian)
- 8. M.: Kolos, 1964. Workshop on paedology / Ed. by I.P. Grechin. 423 p. (in Russian)
- Vushcha shkola, 1981. Nature of the Transcarpathia / Ed. by Herenchuk K.I. Lviv. 156 p. (in Ukrainian)
- * 2007 World reference base for soil resources 2006 / Translated by Polchyna S.M., Nikorych V.A. Chernivtsi: Ruta, 2007. 200 p. (in Ukrainian)
- 11. Skvortsov A.F. River deposits and soils / / Paedology. 1959. 4. P. 16 24. (in Russian)

THE CONTRIBUTIONS OF THE BOTANISTS ARTUR COMAN AND ADÁM BOROS TO THE KNOWLEDGE OF THE BRYOPHYTES OF THE MARAMURE AREA (ROMANIA) - II

Marta BÉRÉS *

* Maramure Museum, Nature Sciences Department, Pia a Libert ii Street 15, Sighetu Marma iei, Maramure County, Romania, RO-435500, martaberes@yahoo.com

KEYWORDS: Upper Tisa Basin, Romania, Maramure , bryophytes, 1947-1970.

ABSTRACT

In this paper we continue the results' presentation of the research upon the bryophytes identified by the two botanists, the travels made together and those gathered by A. Coman and sent for determination to Boros A. from the Maramuresului Depression and the surrounding mountains between 1947 and 1970. This paper refines the bryophytes species published by the author in a paper about Rodnei Mountains (2010) and about Vi eului Defile (2011).

This material includes species, subspecies and varieties, some of which are of great scientifical importance, like: *Aloina rigida, Andreaea rupestris, Aulacomnium palustre, Isopterygium elegans, Polytrichum formosum, Polytrichum ștefureachii, Schistostega pennata, Sphagnum magellanicum and Tortella tortuosa.*

ZUSAMMENFASSUNG: Der Beitrag der Botaniker Artur Coman und Ádam Boros zur Kenntnis der Moosflora der Maramuresch (Rumänien) - II.

In vorliegender Arbeit werden die weiteren Forschungsergebnisse zu den Moosen mitgeteilt, die die beiden genannten Botaniker während gemeinsamer Geländearbeiten zwischen 1947-1970 im Gebiet der Maramuresch Senke und den umgebenden Gebirgen gesammelt haben. Hinzu kommen die Moosbelege, die allein von A. Coman gesammelt und an Á. Boros zur Bestimmung eingesandt wurden. Die Arbeit vervollständigt die Angaben zu den von der Verfasserin über das Rodna-Gebirge (2010) und die Klamm von Vi eu (2011) veröffentlichten Moosarten.

Das Material umfasst Arten, Unterarten und Varietäten, von denen einige eine herausragende wissenschaftliche Bedeutung haben. Zu ihnen gehören: *Aloina rigida, Andreaea rupestris, Aulacomnium palustre, Isopterygium elegans, Polytrichum formosum, Polytrichum ştefureachii, Schistostega pennata, Sphagnum magellanicum* und *Tortella tortuosa*.

REZUMAT: Contribu ia botani tilor Artur Coman i Boros Ádám la cunoa terea brioflorei Maramure ului (România) - II.

În aceast lucrare continu m prezentarea rezultatelor cercet rilor despre briofitele identificate de cei doi botani ti, din deplas rile f cute împreun i a celor adunate de A. Coman trimise pentru determinare lui Á. Boros, din Depresiunea Maramure ului i din mun ii înconjur tori între anii 1947-1970. Lucrarea completeaz specile de briofite publicate de autoare într-o lucrare despre Mun ii Rodnei (2010) i despre Defileul Vi eului (2011).

Acest material cuprinde specii, subspecii i variet i, unele dintre ele au o împortan tiin ific deosebit, cum sunt: Aloina rigida, Andreaea rupestris, Aulacomnium palustre, Isopterygium elegans, Polytrichum formosum, Polytrichum ştefureachii, Schistostega pennata, Sphagnum magellanicum i Tortella tortuosa.

INTRODUCTION

La învita ia lui A. Coman, cei doi botani ti au efectuat timp de doi ani consecutiv deplas ri în Maramure . În anul 1962 între datele de 17 – 20 oct. au efectuat cercet ri briologice în zona vulcanic , pe platoul vulcanic în împrejurimile locurilor Mara, Crivin, Sta iunea Izvoarele, Poana Brazilor, Cheile T tarului, Valea Runcului. La data de 29 iul. 1962 au efectuat cercet ri i în Defileul Râului Vi eu, rezultatele acestora se g sesc într-o lucrare publicat (Béres, 2011).

MATERIAL AND METHODS

În cadrul studiului la aceasta lucrare am folosit urmatoarele materialele i metode dupa cum urmeaz :

- studierea bibliografiei
- inventarierea briofitelor din Muzeul Maramure ului, Sighetu Marma iei
- deplasare la Muzeul Botanic din Budapesta i studierea Herbarului Boros Ádám
- studierea coresponden ei cu A. Coman i jurnalul de teren (manuscris) al briologului maghiar Boros Ádám referitor la Maramure
- elaborarea listei brofitelor în ordinea alfabetic cu nomenclatura original folosit de Boros Á. i cu completarea datelor de la A. Coman referitoare la locul, altitudinea, expozi ia v ii sau a versantului unde au existat aceste date
- abrevia iunile folosite la elaborarea lucr rii: cu aster, în parantez cu anul public rii i pagina ia sunt reprezentate speciile deja publicate de Boros, care au fost colectate în comun de cei doi botani ti, în rest sunt folosite acelea i abrevia iuni ca în prima parte a

comunic rii noastre.

RESULTS AND DISCUSSIONS

În continuare prezint lista briofitelor:

Acrocladium cuspidatum (Hedw.) Lindb.

- S li te, val. Slatinei, 07.06.1961
- S pân a, Poiana S pân ei, 23.05.1963
- Sighetu Marma iei, F get, în loc ml tinos, 19.05.1961
- Giule ti Berbe ti, Bubila, 03.07.1963

Aloina rigida (Hedw.) Kindb.

- Petrova, Chicera, alt. 351 m., 15.11.1959

Amblystegium serpens (Hedw.) Schimp.

- Vi eu de Jos, val. Morii, alt. 505 m., 09.08.1949
- Vi eu de Jos, în comun, alt. 458 m., 05.05.1951
- Amblystegium varium (Hedw.) Lindb.

- Sighetu Marma iei, Agri, alt. 800 m., în p dure de fag, 23.08.1963

Andreaea rupestris Hedw. var. alpestris (Thed.) Scharp.

- Dese ti - Mara, val. Runcului, 18.10.1962

- Anisothecium palustre (Dick.) Hay.
 - Giule ti, mla tina Poiana Brazilor, 18.10.1962

Anomodon attenuatus (Hedw.) Hüben

- Dese ti Mara, val. Runcului, în p dure de fag, 17.10.1962
- S pân a, mla tina Jilerescu, pe mu uroaie, 17.10.1961
- Sighetu Marma iei, sub Mun ii Piatra, în p duri de fag, alt. 850 m., 23.08.1963 Sighetu Marma iei, Agri, alt. 800 m., 23.08.1963
- Vi eu de Jos, Danova, alt. 441 m., exp. N., 05.05.1951

- Vi eu de Jos, val. Porcului, alt. 475 m., exp. E., 01.08.1952

Anomodon viticulosus (Hedw.) Hook. et Teyl.

- Bor a, val. ib ului, în val. Lelici, alt. 1158 m., exp. E., pe calcar, 31.05. – 01.06.1950

- Sighetu Marma iei, Agri, în p duri de fag, alt. 800 m., 23.08.1963

- Vi eu de Jos, val. Li ei, alt. 466 m., exp. E., pe piatr sub carpeni, 12.07.1949 *Atrichum angustatum* (Bruch) Scimp.

- S pân a, în zon , 23.05.1961

Atrichum undulatum (Hedw.) P. Beuw.

Sighetu Marma iei, Dl. Dob ie i, pe p mânt, 16.06.1962

- Sighetu Marma iei, sub Mun ii Piatra, în p duri de fag, alt. 850 m., 23.08.1963 *Aulacomnium palustre* (Hedw.) Schwägr.

- Bor a, val. ib ului, în Codreaua, mla tin , alt. 1096 m., exp. E., 31.05 01.06.1950 i alt. 1097 m., exp. N., 31.05. 01.06.1950
- Dese ti Hoteni, Balta- tinov, 20.08.1960 i 23.05.1961
- Dragomire ti, Dumbrava, alt. 470 m., exp. N., 09.03.1959
- Ieud, val. Slatinei, la gr dina Ro anului, alt. 368 m., exp. SE, 03.06.1953
- S pân a, mla tina Jilerescu, 23.05.1961

Barbula convolute Hedw.

- Ruscova, Chernesschii, alt. 456 m., exp. S., 23.04.1955

Barbula fallax Hedw.

- Petrova, Chicera, alt. 351 m., exp. E., 15.11.1958

Barbula hornschiana Schultz.

- Vi eu de Sus, gura v ii Rea, alt. 536 m., exp. S., pe stânci, 25.04,1950 *Barbula unguiculata* Hedw.

- S li te, lâng râul Iza, în jos de comun, alt. 452 m., exp. N., 21.12.1952 *Bartramia oederi* (Gunn.) Sw.

- Bor a, Mt. Cearc nu, alt. 1656 m., exp., S., 25.06.1950

Bor a, val. ib ului, pe mal, alt. 980 – 1008 m., exp. E., 02.-03.07.1960

Bor a, val. Lelici, Pe stânci calcaroase umede, alt.1101 m., exp. S., 31.05. -

01.06.1950 i alt. 1090 m., exp. S., 02 – 03.07.1960

Bazzania tricrenata (Wahl.) Trev.

- Bor a, val. ib ului, Lelici, pe calcar într-o pe ter umed , alt. 1097m., 31.05.1950

- Vi eu de Jos, Z voiu Mare, alt. 448 m., 15.08.1950

Bazzania trilobata (L.) Gray

- Dese ti - Mara, în sat, 19.10.196

Blasia pusilla L.

- Vi eu de Jos, val. Morii, pe sol argilos, alt. 487 500 m., exp. N.,17.10.1957 * (1967, pp.218)
- Vi eu de Sus, Gurguiata, alt. 602 m., exp. NE., 17.10.1957 * (1967, pp.218) *Blepharostoma trichophyllum* (L.) Dum.

- Bor a – Baia Bor a, pe piatr , alt. 852 m., exp. N., 26.05.1954

Brachytecium populeum (Hedw.) B.S.G.

- Bistra Valea Vi eului, lâng tunel, 21.10.1962
- Vi eu de Sus Vi eu de Mijloc, val. Pupezei, alt. 601 m., exp. NV., 21.09.1948
- Vi eu de Jos, în comun , alt. 458 m., 21.09.1951
- " val. Cuhei, alt. 443 m., exp. V., 05.05.1951

Brachytecium rivulare (Brach) B.S.G.

- Bocicoiu Mare – Satul Tisa, p unea comunal în mla tin , 23.08.1961

- Bude ti, izvorul C linei, în turb , alt. 891 m., exp. N., 16.07.1970

Brachytecium rutabulum (Hedw.) B.S.G.

- Ocna ugatag Hoteni, Balta, mla tin alt. 500 m., 18.04.1950
- Rona de Sus Co tiui, Jidicea, p duri de fag, 25.08.1963
- Ruscova, Vivodni, alt. 956 m., exp. V., 30.04.1955
- S li te, val. G leata, alt. 481 m., exp. N., 21.04.1953
- Vi eu de Sus Vi eu de Mijloc, val. Pupezei, alt. 601 m., exp. NV., 21.09.1948

Vi eu de Sus - Vi eu de Mijloc, val. Morii, alt. 501 m., exp. V., 30.10.1947 *Bryoerythrophyllum recurvirostrum* (Hedw.) Chen

- Vi eu de Jos, val. Liberului, alt. 430 – 455 m., exp. N., 06.07.1949 *Bryum argenteum* Hedw.

- Dragomire ti, izvorul Baicu, la Lespedea lâng pârâu, 10.12.1947

- Sighetu Marma iei, pe piatr , 17.09.1962

- Vi eu de Sus, în ora, alt. 502 m., 10.12.1947
- Bryum Duvalii Voit.
- Vi eu de Sus, Dl. Balmo, alt. 631 m., exp. S., în mla tin, 23-25.04.1950 *Bryum Weigelii* Spreng.

- Vi eu de Sus, Dl. Balmo, alt. 631 m., exp. S., 23 – 25.04.1950 * (1967, pp.239) *Bryum ventricosum* Diks.

- Bor a, Mt. Cearc n, în ap pe roci calcaroase, alt. 1415 m., exp. S., 25.06.1950
- Bude ti Breb, La Seci, sfagnet, alt. 800 m., 25.08.1960
- Vi eu de Sus, la malul râului Vi eu, alt. 581 m., exp. N., 13.05.1953

Calliergon cordifolium (Hedw.) Warnst.

- Dragomire ti, Dumbrava, alt. 462 m., exp. N., 17.06.1953

Calliergon cuspidatum (L.) Kindb.

- Bor a, val. ib u, Codreaua în turb , alt. 1100 m., exp. E., 31.05 01.06.1950
- Petrova, râturi dup dealuri, alt. 397 m., exp. S., 19.05.1953
- S li te, în comun lâng râul Iza, alt. 451 m., exp. N., 21.12.1952
- S li te gura v ii Basarab, în val. Dr guiasa, alt. 468 m., exp. V., 12.09.1953
- Vi eu de Jos, Mociara Mare, alt. 473 m., pe sol, 04.05.1951
- Vi eu de Jos, Z voiu Mare, alt. 443 m., 30.06.1952
- Vi eu de Sus, F get, 1105 m., exp. S., 10-13.09.1948

Calliergon stramineum (Dicks.) Kindb.

- Dese ti Mara, Poiana Izvoarelor, alt. 900 m., 17.10.1963 *(1967, pp.243)
- Giule ti, Poiana Brazilor, pe turb rie, alt. 1100 m., 18.10.1962 *(1967, pp.243)
- Berbe ti, Bubila, *(1967, pp.243)
- Vi eu de Sus Vi eu de Mijloc, val. Pupezei, alt. 601 m., exp. NV., 21.09.1948

Calypogeia neesiana (Mass. Et Car.) Müll. Frib.

Dese ti – Cheile T tarului, pân la Sta iunea Izvoarele, alt. 900 m., 19.10.1962 * (1957, pp. 226)

- Giule ti, Poiana Brazilor, molidet ml tinos, alt. 1100 m., 18.10.1962 *(1967, pp. 226) *Camptothecium sericeum* (L.) Kindb.

- Bor a, Lelici, alt. 1120 m., exp. E., pe stânci calcaroase, 02-03.07.1960
- Petrova, Chicera, E., alt. 351 m., exp. E., 15.11.1958

Catharinea Haussknechtii (Jur. Et Milde) Broth.

- Vi eu de Sus - Vi eu de Mijloc, val. Pupezei, alt.598 m., exp. NV i 602 m., 21.09.1948

Catharinaea undulata (L.) W. et M.

- Dese ti Mara, Pod Cire , 18.10.1962
- Ieud, Muncei, alt. 1056 m., exp. S., 15.05.1958 *(1967, pp. 250)
- Moisei, p durile din val. Rea, alt. 602 m., exp. N., 31.05.1953
- Sighetu Marma iei, Dl. Dob ie i, lâng pârâul Roni oara, 13.05.1960
- Vi eu de Jos, Dealu , alt. 596 m., exp. N., 05.05.1958 *(1967, pp. 250)
- Vi eu de Sus, în ora , Str. Cimitirului, sub cimitirul romano catolic, alt. 543 m., exp. S., 19.10.1953
- Vi eu de Sus, F get, alt. 1297 m., exp. S., pe gol de munte, 10-13.09.1948
- Vi eu de Sus, Vi eu de Mijloc, val. Pupezei, alt. 501 m., exp. NV., 21.09.1948 *(1967, pp.

250)

Ceratodon purpureus (L.) Brid.

- Bor a, Mt. Cearc nu, alt. 1656 m., exp. S., pe stânci calcaroase, 25.06.1950
- Bor a, Codreaua, alt. 1075 m., exp. E., 02-03.07.1960
- Bor a, Baia Bor a, val. F t ciunii, alt. 803 m., exp. NC., 13.06.1959
- Bor a, Baia Bor a, Piatra B i ei, alt.817 m., exp. V., 29.05.1949
- Bor a, Baia Bor a, Sacu, alt., 801 m., exp. SE, 26.05.1954
- Ieud, Muncel, alt. 801 m., exp. NV., 27.06.1955, i var. conicus,
- Moisei, p durile din val. Rea, alt. 602 m., exp. N., 31.05.1953
- Petrova, Burzuc u, alt. 406 m., exp. E., 19.05.1953
- Repedea, Mt. Petriceaua, alt. 1217 m., exp. SV., 17.061957
- Rozavlea, Ra co, alt. 983 m., exp. SV., 21.07.1949
- Ruscova, Dumbrava, alt. 457 m., exp. S., 06.05.1954
- Ruscova, Dealul Lung, alt. 462 m., exp. S., 29.05.1955
- Ruscova, Lujana, alt., 441 m., 23.04.1955
- S li te, Buleasa, alt. 562 m., exp. V., 17.04.1953
- S pân a, Cascada ipot, 23.05.1961
- Sighetu Marma iei, lâng podul Roni orii, 16.05.1961
- Vi eu de Jos, în comun pe lemn putred, alt. 458 m. 03.05.1951
- Vi eu de Jos, în comun pe acoperi ul unei case, alt. 458 m., 26.03.1951
- Vi eu de Jos, val. Liberului, alt. 430 455 m., exp. N., 06.07.1949
- Vi eu de Sus, fa a Alacului, alt. 802 m., exp. S., 15.05.1953
- Vi eu de Sus, în ora, alt. 501 m., pe piatr, 15.05.1953
- Vi eu de Sus, val. Grebenului, alt. 796 m., exp. SE., 13-17.09.1948

Chyloscyphus pallescens (Ehrh.) Dum.

- Vi eu de Jos, val. Liberului, alt. 430 455 m., exp. N., 06.07.1949
- Vi eu de Jos, val. Morii, alt. 501 m., exp. V., 30.10.1947

Chiloscyphus polyanthus (L.) Corda

- Giule ti, T ul Negru tinov, alt. 1100 m., în turbrie, 29.07.1961
 - Saras u, Cioatele lui tern, mla tin cu turb , alt. 450 m., 30.07.1961
- Vi eu de Jos, val. Li ei, alt. 469 m., exp. E., lâng sol pe trunchi de Carpinus sp., 12.07.1949

Chrysohypnum calcareum (Crunw. et Nyholm) Boros

- Vi eu de Jos, val. Li ei, pe piatr de sub un Carpinus sp., alt. 468 m., exp. E., 12.07.1949
- Vi eu de Jos, val. Morii, alt. 499 m., exp. V., 11.10.1949

Chrysohypnum stellatum (Schreb.) Loeske

- Vi eu de Sus Vi eu de Mijloc, val. Vinului, alt. 538 m., exp. V., în loc ml tinos, 11.04.1958
- Vi eu de Jos, val. Li ei, alt.466 m., exp. E., pe piatr sub Carpinus sp., 12.07.1949 *Cinclidotus minor* (L.) Lindb.
 - Vi eu de Sus Valea Vi eului, în apa râului Vi eu abundent mai sus de tunel, 19-21.10.1962. *(1964, pp. 552; 1967, pp. 237)

Cinclidotus nigricans (Brid.) Loeske

- Vi eu de Sus Valea Vi eului, în apa râului Vi eu lâng tunel, alt. 350 m., 21.10.1962 *
- (1964, pp. 552: 1967, pp. 237)

Climacium dendroides Web. et Mohr.

- Bogdan Vod , Dl. Ra chii, alt. 613 m., exp. V., 21.11.1952
- Bor a, val. ib ului pe Codreaua în turb rie, alt. 1097 m., exp. E., 31.05.10.1962
- Bor a, val. ib ului, în p dure, alt. 1002 m., exp. NE., pe stânci umede, 31.05 01.06.1950
- Bor a, Mt. Cearc nu, alt. 1256 m., exp. V., 25.06.1950
- Bor a Baia Bor a, Piatra B i ei, alt. 817 m., exp. V., 29.05.1950 i alt.757 -795 m., exp. V. pe stânci umede 20
- Câmpulung la Tisa, Mociara, 14.05.1962
- Dragomire ti, Preluca, alt. 532 m., exp. E., 27.11.1952
- Leordina, la podul C.F.R., alt. 427 m., 01.04.1954
- S li te, P ltini , alt. 987 m., exp. NE., 17.09.1954
- Vi eu de Jos, val. Preotesei, alt. 453 m., exp. V., 26.10.1955
- Vi eu de Jos, Mt. Maxim, alt. 1131 m., exp.S., pe un fag, 16.09.1949
- Vi eu de Sus, val. Liberului, alt. 430 455, exp. N., 06.07.1949
- Vi eu de Sus, val. Veni ului, alt. 716 m., exp. N., 30.08.1949
- Vi eu de Sus Vi eu de Mijloc, Z voiu Mare, pe prund lâng râul Vi eu, alt. 479 m., 12.07.1949
- Vi eu de Sus Vi eu de Mijloc, val. Pupezei, alt. 605 m., exp. NV., 21.09.1948

- Vi eu de Sus - Vi eu de Mijloc, val. Pe tilor, alt. 603 - 652 m., exp. N., 22.10.1953

Conocephalum conicum (L.) Lindb.

- Bistra, gura v ii Topol u, alt. 633 m., exp. N., 01.12.1958
- S li te, val. G leata, alt. 486 m., exp. N., 21.04.1953 i alt. 512 m., exp. NV.
- Sighetu Marma iei, sub M ii Piatra la cascad , 20.08.1960 i în p duri de fag, alt. 900 m.
- Sighetu Marma iei, în ora în loc umbros, 11.06.1960
- Vi eu de Sus, val. Liberului, alt., 430 455 m., exp. N., 06.07.1949
- Vi eu de Sus, Mt. Greben, alt. 1317 m., exp. S., 07-08.07.1947

Cratoneurum commutatum (Hedw.) Moenk.

- Bor a, Mt. Cearc nu, alt. 1415 m., exp. S., în ap pe roci calcaroase, 20.-25.06.1950
- Bor a, val. Chindric în Priseci, alt. 937 m., exp. N, în ap , 10.06.1950
- Bor a, val. ib ului, în Lelici, alt. 1158 m., exp. E., pe stânci calcaroase, 31.05 01.06.1950
- Dragomire ti, val. Baicu, mai jos de ciuroi, alt. 502 m., exp. S., 14.09.1957
- Poienile de Sub Munte, sub Mt. Paltin în vale, alt. 801 m., exp. S., 07-08.06.1947
- Ruscova, T târlaua, alt. 652 m., exp. S., 30.05.1955

Cratoneurum filicinum (Hedw.) Roth.

- Sighetu Marma iei, Iapa-Cionca, într-un loc ml tinos, 30.07.1961
- Sighetu Marma iei, sub M ii Piatra, alt. 850 m., în p duri de fag, 23.08.1963 *Ctenidium molluscum* (Hedw.) Mitt.

- Ruscova, alt. 467 m., exp. N., 02.05.1955

Dichodontium pellucidum (L.) Schimp.

- Moisei, Lazuri, alt. 933-936 m., exp. N., 23-27.07.1948

- Vi eu de Sus – Vi eu de Mijloc, val. Pupezei, alt. 602 m., exp. NV., 21.09.1949 *Dicranella cerviculata* (Hedw.) Schimp.

- Giule ti, Poiana Brazilor tinov, alt. 1010 m., 18.10.1962 *(1967, pp. 230) *Dicranella palustris* (Dicks.) Crunw.

- Giule ti, val. Brazilor, alt. 900 – 1000 m., 18.10.1962 *(1967, pp. 229)

- Mara, Poiana Izvoarele, alt. 900 m., 17-19.10.1962 *(1967, pp. 229) *Dicranella rubra* Lindb.

- Vi eu de Sus – Vi eu de Mijloc, val. Pe tilor, alt. 676 m., exp. E., 22.10.1953 *Dicranella rufescens* *Dick.(Schimp.

- Dese ti – Mara, val. Runcului, alt. 700 – 800 m., 18-19.10.1962 *(1967, pp.230)

- Vi eu de Sus, Str. Cimitirului, în cimitirul romano-catolic, alt. 545 m., exp. S., 19.10.1953 *Dicranella squarrosa* (Starke) Schimp.

- Giule ti, val. Brazilor, sfagnet, 18.10.1962

Dicranoweisia crispula (Hedw.) Lindb.

- Bor a, Mt. Cearc nu, alt. 1500 m., exp. SV., pe stânci calcaroase, 25.06.1950 *Dicranum fuscescens* Turn.

- Bor a, val. F t ciunii, Preluca lui Holici, alt. 941 m., exp. E., 16 – 19.05.1950 *Dicranum longifolium* Ehrh.

- Bor a – Baia Bor a, Piatr B i ei, alt. 852 m., exp. N., 26.05.1954

- Moisei, Lazuri, alt.927 m., exp. N., 23 – 27.07.1948

- Sighetu Marma iei, sub M ii Piatra, alt.1001 m., exp. NE., 04.08.1958
- Sighetu Marma iei, Lespezi, în p duri de fag, 22.06.1962
- Sighetu Marma iei, Piatra iganului, alt. 1220 m., exp. N., pe stânci, 30.07.1960
- Vi eu de Sus Vi eu de Mijloc, val. Pupezei, alt. 601 m., exp. NV., 21.09.1948

Dicranum Starkei W. et M.

- Bor a, Mt. Cearc nu, alt. 1215 m., exp. S., pe stânci calcaroase, 25.06.1950
- Bor a, Lelici, alt. 1100 m., exp.S., printer stânce rii calcaroase, 02-03.07.1960
- Ieud, în comun, alt. 360 m., exp. NV., lâng biserica de pe deal, 14.06.1955
- Ruscova, alt. 462., exp.N., 03.05.1955
- Sighetu Marma iei, M ii Piatra, alt. 1001 1042 m., exp. NE., 24.08.1958
- Sighetu Marma iei, sub M ii Piatra la Agri, alt. 786 m., exp. E., 24.08.1958

- Vi eu de Jos, val. Li ei, alt.471 m., exp. E., sub un Carpius sp. în p dure pe sol, 12.07.1949 *Distichium inclinatum* (Ehrh.) B.S.G.

 Bor a, Val. ib ului, în val. Lelici, alt. 1100 m., exp. S., în pe ter umed , 03.04 – 01.06. 1950. *(1967, pp.228)

Distichum montanum Hagen

Bor a, val. ib ului – val. Lelici, alt.1097 m., exp. S., în pe ter umed , 31.05 – 01.06. 1950 *(1967, pp. 228)

Bor a, Mt. Cearc nu, alt. 1660 m., exp. S., pe calcar, 25.06.1952

Ditrichum flexicaule (Schleich.) Hpe.

- Bor a, val. ib ului, pe malul stâncos umed, alt. 980 m., exp. E., 02-03.07.1960 Bor a, val. Lelici, pe stânci calcaroase
 - Mt. Cearc nu, alt. 1660 m., exp. S., pe calcar, 25.06.1950

- Sighetu Marma iei, sub M ii Piatra, Agri , alt. 807 m., exp. E., 24.08.1958 *Ditrichum pallidum* (Schreb.) Hpe.

- Ruscova, Cherneschii, alt. 456 m., exp. S., 23.04.1955

Dolichotheca silesiaca (Selign.) Fleisch.

- Vi eu de Sus – Vi eu de Mijloc, val. Pupezei, alt. 600 m., exp. V.,NV., 21.09.1948 *Drepanocladus aduncus* (Hedw.) Moenh.

- Ieud, la Iezer, alt. 368 m., exp. S., 09.06.1955

- Rozavlea, Dumbrava, alt. 458 m., exp. V., în mla tin , 11.10.1952

Drepanocladus fluitans (L.) Warnst.

- Bor a, Cornedei, alt. 1751 – 1753 m., exp. V., 05.07.1958

Encalypta ciliate (Hedv.) Hoffm.

- Bor a, Coasta Plaiului, alt.1256 m., exp. S., 23.04.1955

- Bor a – Baia Bor a, Piatra B i ei, alt. 830 m., exp. V., 29.05.1949 Encalvpta contorta (Wulf.) Lindb.

- Bor a, val. ib ului în Lelici, alt. 1096 m., exp. S., pe stânci, 31.05 – 01.06.1953

- Moisei, p durile din val. Rea, alt. 603 m., exp. N., 31.05.1953

Encalypta vulgaris (Hedw.) Hoffm.

- Bor a, Mt. Cearc nu, alt. 1568 m., exp. NV., 25.06.1950 *Entodon Schreberi* (Willd.) Moenk.

- Bogdan Vod , Dl. Ra chii, alt. 610 m., exp. V., 21.11.1952

Eurhynchium zetterstetii P. Stoermer

- Dese ti – Mara, Pod Cire , 18.10.1962

- Vi eu de Jos, val. Liberului, alt. 430 – 455 m., exp. N., 06.07.1949 *Fissidens dubius* P. Beauv.

- Vi eu de Jos, Dl. H u ului, alt.596 m., exp. SE., 06.09.1952 *Fontinalis antipyretica* Hedw.
 - Bor a, val. Cisla, în ap , exp. S., 18.09.1947 i 16.05.1950
 - Giule ti, Poiana Brazilor, 18.10.1962

Frullania dilatata (L.) Dum.

- Vi eu de Jos, Dl. H u ului, alt.588 m., exp. V., 06.09.1952

Funaria hygrometrica (L.) Sibth.

- Bor a, Cornedei, alt. 1748 1753 m., exp. V., 05.07.1958
- Bor a, val. ib ului, pe Codreaua, pe sol, alt. 1000 m., exp. S., 31.05 01.06.1950
- Bor a, lâng râul Vi eu pe prundi , 02.07.1949 i 02-03.07.1960
- Ocna ugatag Hoteni, Pietrele Albe, alt. 576 m., exp. V., 26.06.1961
- Repedea, Mt. Petriceaua Laba, alt. 1213 m., exp. SV., 17.06.1957
- Rozavlea, Gârbova, alt. 386 m., 15.05.1955
- Rozavlea fundul v ii Branoului, alt. 406 m., exp. S., 06.05.1953
- Ruscova, Dumbrava, alt. 453 m., exp. S., 27.04.1955
- S pân a, Hord u, 23.05.1961
- Sighetu Marma iei, Lazu esului, 21.05.1970,
- Vi eu de Jos, val. Liberului, alt. 430 455 m., exp. N., 06.07.1949
- Vi eu de Jos, Z voiu Mare, alt. 448 m., 15.08.1950
- Vi eu de Sus, fundul v ii Boului, alt. 925 m., exp. N., 23 27.07.1948
- Vi eu de Jos, Gurguiata, alt. 816 m., exp. E., 15.05.1951

Georgia pellucida (L.) Rabenh.

- Moisei, Lazuri, alt. 927-933 m., exp. N., 23 27.07.1948
- S cel, Plai, alt. 856. 27.08.1951

Grimmia alpicola, Sw.

- Dese ti – Mara, Cheile T tarului, alt.700 m., 19.10.1962 *(1967, pp. 237) *Grimmia apocarpa* (L.) Hedw.

- Ocna ugatag - Breb, laz la T u, alt. 600 m., sfagnet, 25.08.1960

- Petrova, Chicera, alt. 351 m., exp. E., 15.09.1958

- Rozavlea, Ra ca, alt. 950 m., 21.08.1949

Gymnocolea inflata (Huds.) Dum.

- Vi eu de Sus, Preluca Mejdii, alt. 1350 m., exp. V., în mla tin în ap, 24.07.1951

Hedwigia albicans (Web.) Lindb.

- Bogdan Voda, val. Preotesei, alt. 702 m., exp. E., pe stânci, 03.08.1949 *Homalia trichomanoides* (Schreb.) B.E.

- Vi eu de Jos, val. Liberului, alt. 430 – 455 m., exp. N., 06.07.1949 *Hygramblystegium irriguum* (Wils.) Loeske

- Petrova, Burzuc u, alt. 407 m., exp. E., 19.05.1953

Hylocomium proliferum (L.) Lindb.

- Bogdan Vod , Dl. Ra chii, alt. 613 m., exp. V., 21.11.1952

- S cel, M gura S celului, alt. 1137 m., exp. V., 21.05.1949

Hypnum cupressiforme Hedw.

- Ocna ugatag Breb, în comun , 25.08.1960
- Ocna ugatag, Hoteni, în comun, 20.08.1960
- Vi eu de Jos, Delu i, alt. 470 m., exp. V., 26.07.1951
- Sighetu Marma iei sub M ii Piatra la Agri, alt. 800 m., în p duri de fag, 23.08.1963
- var. filiforme Brid. Dese ti Mara, Pod Cire , 26.07.1965

Hypnum fertile Sendtn.

- Vi eu de Sus, Dosu Alacului, alt. 963 m., exp. N., 01 03.07.1948 *(1967, pp. 248) *Isopterygium elegans* (Hook.) Lindb.

Dese ti – Mara, Cheile T tarului, pe stânci de andetit în molidi , 19.10.1962 *(1967, pp. 246)

Isothecium myurum Brid.

- Sighetu Marma iei, M ii. Piatra, exp. E., p duri de fag, 30.07.1961 i pe stânci, 22.06.1962 *Lepidozia reptans* (L.) Dum.

- Bor a, val. F t ciunii, Preluca lui Halici, alt.941 m., exp. E., 16-19.05.1950.

- Bor a - Baia Bor a, Piatra B i ei, alt. 852 m., exp. N., 26.05.1954.

Leskella nervosa (Brid.) Loeske

- Dese ti Mara, val. Runcului, 18.10.1962.
- Leucobryum glaucum (L.) Schimp.
 - S li tea, val. F t ciunii, alt. 882 m., exp. N., 21.10.1949.

Leucodon sciuroides Schäegr.

S li te, lâng râul Iza în jos de comun, alt. 451 m., exp. N., 21.12.1952.

Vi eu de Jos, Dl. H u ului, alt. 596-602 m., Exp. SE., 06.09.1952.

- Lophocolea bidentata (L.) Dum.
 - Ieud, Poderei, alt. 383 m., exp. N., 07.04.1955.

- Vi eu de Jos, val. Morii, alt. 487-500 m., exp. N., 09.07.1949.

Madotheca laevigata (Schrad.) Dum.

- Dese ti – Mara, val. Runcului, 18.10.1962,

- Vi eu de Jos, val. Li ei, alt. 469 m., exp. E., pe trunchi de Carpinus betulus, 12.07.1949,
- Vi eu de Jos, Dl. H u ului, alt. 596-602 m., exp. SE., 06.09.1952.

- Vi eu de Jos, val. impurilor, alt. 750 m., exp. S., V., 14.04.1959 *(1967, pp.226) *Madotheca platyphylla* (L.) Dum.

Maaotneca platypnylla (L.) Dum.

- Sighetu Marma iei, sub M ii. Piatra, alt. 890 m., în loc umed, 21., 26.08.1961. Sighetu Marma iei, Cascada Strunga, în mla tin , 23.08.1963,
- Sighetu Marma iei, Agri , alt. 800 m., în p duri de fag, 23.08.1963.
- Vi eu de Jos, val. Li ei, alt. 469 m., exp. E., pe trunchi de carpen, 12.07.1949,
- Vi eu de Jos, Dl. H u ului, alt. 596 m., exp. SE., 06.09.1952,
- Vi eu de Jos, val. impurilor, alt. 750 m., exp. V., S., 14.04.1959.

Marchantia polymorpha L.

- Bistra, val. Bistra, la gura Topol ului, alt. 604 m., exp. V., 03.10.1948,
- Bor a, Mt. Cearc nu, alt.m1405 m., exp. S., pe calcar, 25.06.1950,
- Ieud, Alior, alt. 861 m., exp. N., în mla tin , 13.09.1956,
- Leordina, alt. 398 m., lâng gara C.F.R., în mla tin , 13.05.1950,
- Moisei Izvorul Negru, exp.NE., 21.05.1949,
- Petrova, alt. 372 m., lâng gara C.F.R., 14.01.1961,
- Vi eu de Jos, Z voiu Mare, 15.08.1950.
- Vi eu de Sus Vi eu de Mijloc, fundul v ii Boului, alt.925 m., exp. N., 23-27.07.1948,
- Vi eu de Sus, val. Pupezei, alt. 604 m., exp. NV., 21.09.1948.

var. aquatica Nees:

- Bor a, Mt. Cearc nu, alt. 1256 m., exp. V., 25.06.1950,
- Bor a, val. ib ului, pe Codreanu, alt. 1096 1098 m., exp. E, în turfosis, 31.05. 01.06.1950
 - Bor a, Leordina, alt. 398 m., lâng gara C.F.R., în loc ml tinos, 23.05.1950,
 - Bor a, S pân a, mla tina Jilerescu, în ap , 14. i 24. 07.1961,
 - Bor a, Vi eu de Jos, Z voiu Mare, alt. 448 m., 15.08.1950,

subsp. polymorpha:

- Sighetu Marma iei, sub M ii. Piatra, alt. 900 m., în p duri de fag, 23.08.1963,
- Vi eu de Sus, val. Pupezei, alt. 604 m., exp. NV., 21.09.1948,
- Vi eu de Sus, fundul v ii Boului, alt. 925 m., exp. N., 23-27.07.1948.

Marsupella emarginata (Ehrh.) Dum.

- Dese ti – Mara, Cheile T tarului, alt. 700 m., pe stânci de andezit, 19.09.1962 *Metzgeria conjugata* Lindb.

- Dese ti, - Mara, Cheile T tarului, alt. 700 m., pe stânci de andezit, 19.09.1962. *Metzgeria furcata* (L.) Dum.

- Vi eu de Jos, val. Morii, alt. 517 m., exp. N., 09.07.1949.

- Metzgeria pubescens (Schr.) Rodii
- Moisei, alt. 602 m., exp. N., p duri la izvorul pârâului Rea, 31.05.1953. *Mnium cuspidatum* Hedw.
- Vi eu de Jos, val. Morii, alt. 487-500 m., exp. N., 09.07.1949.

Mnium medium B.S.G.

- Bude ti, Izvorul C linei, alt. 891 m., exp. N., în turb rie, 16.07.1970. *Mnium punctatum* (L.) weiss

- Bor a, Lelici, alt. 1095 m., exp. S., între stânci calcaroase, 02-03.07.1960,
- Bude ti, Izvorul C linei, alt. 889 m., exp. N., în turb , 14-17.07.1961,
- Moisei, Lazuri,, alt.986 m., exp. S., i 1101 m., exp. NE., 23-27.07.1948,
- S pân a, mla tina Jilerescu, alt. 880 m., 14-19.07.1961,

- Sighetu Marma iei, M ii. Piatra, alt. 950 m., liziera p durii de fag, 23.08.1962,

- Vi eu de Sus, Glimboaca Mare, alt. 1101 m., exp. NE., 01-02.09.1948.

Mnium pseudopunctatum Bruch et Schimp.

- Sighetu Marma iei, Dl. Solovan, 10.07.1961.

Mnium rostratum Schrad.

- Bor a, val. ib ului, alt. 980 m., exp. NV., malul râului pe stânci umede, 02-03.07.1960

- Vi eu de Sus, val. Pupezei, alt. 603 m., exp. NV., 02-03.07.1960.

Mnium seligeri Jur.

Bor a, val. ib ului în Codreaua, alt. 1096 m., exp. E., în mla tin , 31.05-01.06.1050.

- Moisei, val. Rea, alt. 606 m., exp. N., 31.05.1953

- Vi eu de Jos, Mociara Mare, alt. 483 m., pe sol, 04.05.1951.

Mnium undulatum Hedw.

- Giule ti – Berbe ti, Bubila, alt. 750 m., exp. NE, 17.07.1961,

- Ocna- ugatag – Hoteni, în sat, 20.08.1960,

- Rona de Sus - Co tiui, Jidicea, p duri de fag, 15.08.1963,

- Ruscova, Str. Mociarului, alt. 455 m., exp. N., 29.04.1955,

- Sighetu Marma iei, Dl. Dob ie i, exp. V., 19.08.1960,

- Sighetu Marma iei, sub M ii. Piatra, în p dure, 27.07.1961,

- Vadul Izei – Valea Stejarului, pe coast , 27.07.1961,

- Vi eu de Jos, Podinoace, alt. 486 m., exp. N., 05.07.1949,

- Vi eu de Jos, val. Morii, alt. 466 m., exp. V., 11.08.1959.

Nardia scalaris Gray.

- Bor a, Cornedei, alt. 1753 m., exp. V., 05.07.1958.

Neckera complanata (Hedw.) Hüb.

Vi eu de Jos, val. Li ei, alt. 468 m., exp. E., pe sol în p dure de carpen, 12.07.1949,

- Vi eu de Jos, val. Morii, alt. 508 m., exp. S., loc umbros, pe scoar a de carpen, 13.07.1949. *Neckera crispa* (L.) Hedw.

- Bor a, val. ib ului, alt. 1008 m., exp. NE., pe stânc umed , 31.09.1950,

- Bor a, Lelici, alt. 1156 m., exp. E., pe roci calcaroase, 31.05. - 01.06.1950,

- Sighetu Marma iei, sub M ii. Piatra, alt. 900 m., în p dure de fag, 23.08.1963. *Neckera pennata* Hedw.

- Sighetu Marma iei, sub M ii. Piatra, alt. 900 m., p duri de fag, 23.08.1963.

Oligotrichum montanum (Hedw.) var. pulvinatum Pleff.

- Dese ti – Mara, Poarta Ro ie, 18.10.1962.

Pellia epiphylla (L.) Lindb.

- Sighetu Marma iei, sub M ii. Piatra, alt. 900 m., p duri de fag, 21.06.1962 i 23.08.1963 *Pellia fabbroniana* Roddi

- Breb, La Seci, alt. 800 m., sfagnet, 25.08.1960,

- Dese ti – H rnice ti, sub M ii. Piatra, în ap , 21.06.1962,

- Petrova, val. Neadr , alt. 414 m., exp. S., 18.08.1959,

S cel, M gura S celului, alt. 1108 m., exp. V., 21.05.1949,

- S pân a, mla tina Jilerescu, 23.05.1961, Vi eu de Jos, val. Porcului, alt. 474 m., exp. E., 01.08.1952,

- Vi eu de Sus, gura v ii Rea, alt. 527 m., exp. E., în ap lin curg toare, 25.04.1950 *Philonotis fontana*, Brid.

- S pân a, Nire , 23.05.1961.

Plagiochila asplenioides (L.) Dum.

- Sighetu Marma iei, sub M ii. Piatra, alt. 900 m., p duri de fag, 23.08.1963,
- Vi eu de Jos, val. Liberului, alt. 430-455 m., exp. N., 06.07.1949,
- Vi eu de Jos, val. Morii, alt. 487-500 m., exp. N., 09.07.1949.

var. *major* Nees

- Vi eu de Jos, val. Liberului, alt. 430-455 m., exp. N., pe sol la umbr , 13.07.1949. *Plagiothecium laetum* B.S.G.

- Petrova, lâng gara C.F.R., 15.03.1957 *(1967, pp. 248)

Plagiothecium platyphyllum Moenk.

- Sighetu Marma iei, M ii. Piatra, exp. E., p duri de fag, 30.07.1961.
- Plagiothecium succulentum (Wils.) Lindb.
- Vi eu de Jos, val. Morii, exp. N., 07.09.1949 *(1967, pp. 247).

Platyhypnidium riparioides (Hedw.) Dixon

- Giule ti, mla tina Poiana Brazilor, 18.09.1962,

- S pân a, mla tina Jilerescu, în ap , 14.08.1961.

Plectocolea hyaline (Lyell) Mitt.

- Moisei, Lazuri, alt. 951 m., exp.N., 23-27.07.1948.

Pogonatum urnigerum (Hedw.) P. Beauv..

- Bocicoiu Mare Satul Tisa, pârâul Tepli a, 11.07.1960 i 21.09.1960
- Bor a, Podul Cearc n, alt, 1410 m., exp. V., 12.06.1959,
- Mosei, Dl. Traian exp. 19.05.1949,
- Vi eu de Jos, Dl. H u ului, alt.596 m., exp.SE., 06.09.1952,
- Vi eu de Jos, val. Li ei, alt. 472 m., exp. E., pe sol în p dure de carpen, 12.07.1949,
- Vi eu de Sus, Ascunsu, alt. 1356 m., exp. SE., 12-13.09.1947,
- Vi eu de Jos, Retiti , alt. 547 m., exp. N., 14.05.1953.

Polytrichum alpinum Hedw.

- Ocna ugatag – Hoteni, la Balt, alt. 600 m., 25.07.1963.

Polytrichum attenuatum Menz.

- Bistra, Poduri, alt. 338 m., exp. S., 19.08.1954,
- Bor a, Codreaua, alt. 1071 m., exp. E., 02-03.07.1960,
- Breb, mla tina T ciuneasa, alt. 500 m., 25.08.1960,
- Moisei, T ul Obcioarei (Fântâna Sferdii), alt. 1026 m., 05.08.1953,
- Moisei, p durile din val. Rea, alt. 603 m., exp. N., 31.05.1053,
- Ruscova, Dumbrava, alt. 462 m., exp. S., 27.04.1958,

- Vi eu de Jos, val. Morii, alt. 487 m., exp. N., 09.07.1949 i alt. 500 m., exp. V.,

Polytrichum commune Hedw.

- Breb, mla tina T ciuneasa, alt. 700 m., 25.08.1960,
- Bude ti, val. C linei, alt. 950 m., exp. N., turb rie, 02.07.1968,
- Giule ti, mla tina Poiana Brazilor, în turb rie, 18.10.1062,
- Moisei, T ul Obcioarei, alt. 1026 m., 05.08.1953,
- Vi eu de Sus, Dosul Ascunsului, alt. 1265 m., exp. V., 24.07.1951.
- var. perigonale (Hedw.) Berg
 - S pân a, mla tina Jilerescu, 23.05.1961.
- Polytrichum formosum Hedw.
 - Câmpulung la Tisa, Busurat, în p dure de carpen, 14.05.1962.

Polytrichum gracile Smith

- Moisei, T ul Obcioarei, alt. 1026 m., 05.08.1953,
- Ocna ugatag Hoteni, la Balt, alt. 500 m., în mla tin, 18.04.1961,

- Vi eu de Jos, alt. 417 m., exp. N., p durile popii, 18.09.1952,
- Vi eu de Sus, Retiti , alt. 546 m., exp. N., 14.05.1953.

Polytrichum juniperinum Willd.

- Bor a, Codreaua, alt. 1060 m., exp. N., 02-03.07.1960,
- Ruscova, Dumbrava, alt. 486 m., exp. S., 23.04.1955,
- Sighetu Marma iei, M ii. Piatra, alt. 1053 m., exp. N., 24.08.1958.

Polytrichum piliferum Schreb

- Bor a, Mt. Cearc nu, alt. 1056 m., exp. S., pe calcar, 25.06.1950
- Ocna ugatag, alt. 508 m., exp. N., p unea comunei pe mu uroaie, 10.06.1948.

Polytrichum strictum Banks.

- Bor a, Cornedei, alt. 1757 m., exp. V., 05.07.1958,
- Breb, T ul S rat, 25.08.1960,
- Dese ti H rnice ti, Iezerul Mare, în mla tin cu turb , 21.06.1962
- Moisei, Fântâna Sferdii, alt. 1026 m., 05.08.1953,
- Moisei, T ul Obcioarei, alt. 1086 m., exp. S., 17.07.1948, Ocna ugatag Hoteni, la Balt , alt. 500 m., în mla tin , 18.04.1961, Poienile de Sub Munte, T ul B i ei, alt. 1407 m., exp. V., 03.09.1948,
- Sighetu Marma iei, T ul Negru, pe mu uroi, 22.06.1962.

Polytrichum x ştefureachii Pl m.

- Bocicoiu Mare Satul Tisa, p unea comunei, 01.05.1961,
- S pân a, Cascada ipot, 14.07.1961.

Pottia intermedia (Turn.) Fürnr.

- Bogdan Vod , alt. 378 m., în comun , 13.11.1952,
- Petrova, Chicera, alt. 351 m., exp. E., 15.11.1958,
- S li tea de Sus, alt. 451 m., exp. N., lâng Iza în jos de comun, 21.12.1952,
- Sighetu Marma iei, l'ng r'ul Iza pe o zid rie de piatr, 18.12.1960,
- Vi eu de Sus Vi eu de Mijloc, alt. 477 m., în comun pe zid de piatr , 31.03.1951 *Preissia quadrata* (Scop.) Nees.
 - Vi eu de Sus, Usoi, alt. 511 m., exp. N., pe piatr umed , 25.04.1950,
 - Vi eu de Sus Vi eu de Mijloc, val. Pe tilor, a602 m., expp. N., 22.10.1953.

Pterygynandrum filiforme (Timm.) Hedw.

- Dese ti Mara, val. Runcului, 17.10.1962,
- Vi eu de Jos, val. Morii, alt. 496 m., exp. V., 07.11.1947.

Ptilium crista – castrensis (Hedw.) De Not

- Dese ti – Mara, Cheile T tarului, 19.10.1962.

Pylaiea polyantha (Schreb.) B.S.G.

- S li te, alt. 451 m., exp. N., lâng râul Iza în jos de sat, 21.12.1952,
- Vi eu de Jos, val. Morii, alt. 487-505 m., exp. N., pe Sambucus nigra, 06.11.1947; 09.07.1949; 23.05.1951,

Vi eu de Jos, Dl. H u ului, alt. 596-602 m., exp. SE., 06.09.1952,

Vi eu de Sus – Vi eu de Mijloc, Z voiu Mare, alt. 479 m., lâng râu pe Salix fragilis, 12.07.1949.

Rhacomitrium cabescens (Hedw.) Brid.

- Bocicoiu Mare Satul Tisa, la pârâul Tepli, 08.06.1960,
- Bogdan Vod , Dl. Ra chii, alt. 613 m., 21.101952,
 - Bogdan Vod, fundul v ii Maz re, alt. 511 m., exp. NE., 31.10.1952,

Bor a, val. Cisla, alt. 679 m., pe sol, 29.05.1949,

- Sighetu Marma iei, Agri , alt. 800-807 m., exp. E., 24.08.1958 i 23.08.1963.

Rhacomitrium heterostichum (Hedw.) Brid. var. gracilens B.S.G.

- Dese ti, val. Runcului, alt. 700-800 m., 18-19.10.1962 *(1967, pp. 238)

Rhacomitrium protensum A. Br. var. gracilens B.S.G.

- Giule ti, val. Brazilor, alt. 900-1000 m., pe stânci de andezit, 18.10.1962 *(1967, pp. 238). *Rhytidiadelphus triqueter* (L.) Warnst.

- Bor a, val. ib ului, în Lelici, alt. 1076 m., exp. S., pe calcar, 31.05-01.06.1950,

- Rozavlea, fundul v ii Branoului, alt. 586 m., exp. V., 06.05.1953,

- Ruscova, Dl. Lung, alt. 501 m., exp. V., 23.04.1955,
- S pân a, la Borcut, 17.05.1962,
- Sighetu Marma iei, Dl. Solovan, val. Scufundoas, 20.08.1961, Vi eu de Jos, Dl. H u ului, alt. 551 m., exp. E., 06.09.1952.

Rhytidium rugosum (Ehrh.) Lindb.

 Bor a, val. ib ului în val. Lelici, alt. 1076 m., exp. S., pe stânci calcaro i, 31.05-01.06.1950,

Bor a, în Codreaua, alt. 1097 m., exp. E., în loc cu turb , 31.05 – 01.06.1950. *Schistostega pennata* (Hedw.) Hook.

- Dese ti – Mara, Cheile T tarului, 19.09.1962.

Scleropodium purum (L.) Limpr.

- Sighetu Marma iei, Dl. Dob ie i, exp. V., 15.08.1960

Vi eu de Jos, val. Morii, alt. 481-510 m., exp. N., 09.07.1949,

- Vi eu de Jos, val. Porcului, alt. 473 m., exp. E., 01.08.1952.

Seligeria setacea (Wulf.) Lindb.

- Petrova, val. Hotarului, alt. 400 m., în apa râului Vi eu *(1967, pp. 228)
- Ruscova, val. Luhei, alt. 389 m., în ap pe piatr , 17.02.1951,
- Vi eu de Jos, val. Liberului, alt. 515 m., exp. N., pe piatr , 09.07.1949 *(1967, pp. 228)
- Vi eu de Jos, val. Morii, alt. 500 m., pe mal abrupt, 09.07.1949 *(1867, pp.228)

Solenostoma sphaerocarpum (Hook.) Steph.

- S cel, Fundu Izei, alt. 780 – 640 m., exp. NV., pe stânc metamorfic umed , 20.05.1950. Solenostoma triste (Nees.) Müll.

- Dese ti – H rnice ti, sub M ii. Piatra, în ap , 21.06.1962.

Sphagnum fuscum (Schimp.) Klingr.

- Dese ti – H rnice ti, Iezeru Mare, în mla tin cu turb , 21.06.1962. *Sphagnum magellanicum* Brid.

- Vi eu de Sus, Preluca Mejdii, alt. 1306 m., exp. NV., în mla tin , 03.09.1948. *Sphagnum nemoreum* Scop.

Giule ti, Poiana Brazilor, în mla tin , 18.10.1062,

- Sighetu Marma iei, mla tina T ul Negru, alt. 1062 m.,

Syntrichia laevipila (Brid.) Schultz.

- S li te, lâng râul Iza în comun, alt. 451 m., exp. N., 21.12.1952,

- Vi eu de Jos, Mt. Maxim, alt. 1131 m., exp. S., pe Fagus sylvatica, 16.09.1940. *Syntrichia ruralis* (L.) Brid.

- Repedea, Mt. Petriceaua, Laba, alt. 1187 m., exp. SV., 17.06.1987,
- Sighetu Marma iei, în ora pe acoperi ul unei cas , 01.08.1960,
- Vi eu de Jos, val. Li ei, alt, 466 m., exp. E., 12.07.1949,

Vi eu de Jos, alt. 478 m., exp. S., lâng osea în partea de jos a localit ii, 16.06.1950,

- Vi eu de Sus – Vi eu de Mijloc, alt. 478 m., exp. E., la marginea oselei aproare de localitate, 16.06.1950.

Syntrichia subulata (L.) W, et M.

- Ruscova, Dumbrava, alt. 453 m., exp. S., 27.04.1955,

S cel, M gura S celeneasc , alt. 1186 m., exp. SV., 20.05.1950. *Thuidium abietinum* (Hedw.) Schimp.

- Bogdan Vod , Dl. Ra chii, alt. 610 m., exp. V., 21.11.1952,
- Vi eu de Jos, val. H u ului, alt. 551 m., exp. V., 06.09.1952,

Thuidium delicatulum (Hedw.) Schimp.

- Sighetu Marma iei, agri , alt. 700 m., 22.08.1063.

Thuidium recognitum (Hedw.) Lindb.

- Vi eu de Jos, val. Morii, alt. 519 m., N., 09.07.1949.

Thuidium tamariscifolium (Neck.) Lindb.

- Vi eu de Jos, Dl. H u ului, alt. 551 m., exp. V., 06.09.1952. *Timmia bavarica* Hessl.

- Bor a, val. ib ului, în val. Lelici, alt. 1097 – 1100 m., 31.05-01.06.1950 *(1967, pp. 241) *Tortella cylindrical* (Brid.) Loeske

- Vi eu de Jos, val. Porcului, alt. 587 590 m., exp. E., 17.09.1952 *(1967, pp. 235). *Tortella tomentella* (Ehrh.) Dum.
 - Giule ti Bubila, alt. 800 650 m., 23.08.1963 *(1967, pp. 218)
 - Sighetu Marma iei, sub M ii. Piatra, alt. 900 m., 23.08.1963.

Tortella tortuosa (L.) Limpr.

- Bor a, Coasta Plaiului, alt. 1286 m., exp. SE., i alt. 1276 m., exp. V., 19.05.1951, Bor a, Cornedei, alt. 1740 m., exp. V., 05.07.1958, Bor a, val. ib ului, în val. Lelici, alt. 1097 m., exp. S., în pe ter umed , 31.05-01.06.1950,
- Bor a, val. ib ului, pe Piatra, alt. 1057 m., exp. S., pe calcar, 31.05-01.06.1950,
- Vi eu de Jos, val. Porcului, alt.476 m., exp. E., 01.08.1952.

Tortula muralis Hedw.

- Sighetu Marma iei, lâng râul Iza, pe zid de piatr , 03.04.1960 i 18.12.1960, var. *aestiva* Hedw.

Sighetu Marma iei, alt. 272 m., pe case, 26.05.1970.

CONCLUSIONS

In urma cercet rilor efectuate de cei doi botanisti, in aceasta lucrare sunt prezentate 165 de specii, 1 subspecie, 6 variet i, 1 hibrid din 452 locuri.

Cele mai insemnate pentru tiin sunt rarit ile i relicte, dintre care subliniem prezen a urm toarelor specii: Aloina rigida, Andreaea rupestris, Aulacomnium palustre, Isopterygium elegans, Polytrichum formosum, Polytrichum x ştefureachii, Schistostega pennata, Sphagnum magellanicum, Tortella tortuosa etc.

REFERENCES

- 1. Boros Á. 1951 Bryologische Beiträge zur Kenntnis der Flora Ungarn und Karpaten. in Acta Biologica, Acad. Scient. Hung. Bpest., pp. 369-409. (in German)
- 2. Boros Á. and Vajda L. 1967 Bryologische Beiträge zur Kenntnis der Flora Transsilvaniens. in Revue Bryologique et Lichénologique, T. 35, Fasc. 1-4, pp. 216-253. (in German)
- Béres M. 2010 The contributions of the botanists Artur Coman and Ádám Boros to the knowledge of the Rodna Mountains bryophytes (Transylvania, Maramure, Romania), Transylvanian Reiew of Systematical and Ecological Research, pp. 39-52. Editura Universit ii Lucian Blaga din Sibiu, România.
- 4. Béres M. 2011 Privire generala asupra Defileului Viseului Flora, pp. 460-470. Acta Musei Maramorosiensis, vol. VIII, Muzeul Maramure ului, Sighetu Marma iei, România. (in Romanian)
- 5. *** Herbarul i manuscrisul lui Boros Ádám.)
- 6. *** Herbarul Artur Coman.
- 7. *** Colec ia de briofite a lui A. Coman din Muzeul Maramure ului Sighetu Marma iei.
- 8. *** Coresponden a între A. Coman i Boros, Á.

PECULIARITIES OF EX SITU CULTIVATION OF *GENTIANA LUTEA* L. IN THE UKRAINIAN CARPATHIANS

Bohdana MOSKALIUK *

* Carpathian Biosphere Reserve, 77, Krasne Pleso Street, Rakhiv, UA-90600, Ukraine, forestry@i.ua

KEYWORDS: Ukrainian Carpathians, *Gentiana lutea* L., ex situ cultivation.

ABSTRACT

This article presents data on the *Gentiana lutea* L. cultivation. It shows features of early stages of species ontogenesis. Particular emphasis is placed on the patterns of formation of vegetative organs in 1-5 years old plants, grown ex situ. The field and laboratory germination of *G. lutea* seed was analyzed. To stimulate seed germination low-temperatures stratification was used. In general, the cultivation results show that the species can be grown in culture. A monthly growth of leaf blades was identified. The formation of *G. lutea* leaf rosettes was shown during the vegetation period and the dynamics of average height growth of *G. lutea* plants, grown ex situ, was reflected. It was noted that the newly formed pairs of leaf rosettes grow perpendicularly to the previous ones. At the end of the second year of cultivation, the old leaf rosette turns yellow, cracks at the base and is replaced by the new ones - one, two, rarely three leaf rosettes. The highest growth of the overground part during the first-third year of cultivation is observed in May and June. The overground part of *G. lutea* dies at the end of the fourth year of cultivation, only buds of about 2 cm high stay. From the age of two years onwards, 2-3% of plants develop 2-3 leaf rosettes on the caudex, and the other plants develop only one.

RÉSUMÉ: Les particularités de la cultivation ex situ de *Gentiana lutea* L. dans les Carpates Ukrainiens.

L'article présente des données sur la cultivation de Gentiana lutea L. Il informe sur les caractéristiques des premiers stages ontogéniques de l'espèce. Un accent particulier est placé sur les modèles de la formation des organes végétaux dans les plantes âgées de 1 à 5 ans cultivées in situ. La germination sur le terrain et dans le laboratoire des graines de G. lutea a été également analysée. Afin de stimuler la germination des graines on a utilisé la stratification à basses températures. Généralement, les résultats de la cultivation montrent que l'espèce est cultivable. A été identifiée aussi une croissance mensuelle des feuilles. La formation des rosettes foliacées chez G. lutea a été analysée pendant la période de végétation et la dynamique de la croissance moyenne en hauteur des plantes de G. lutea, cultivées in situ a été également présentée. On a remarqué le fait que les paires nouvellement formées des rosettes foliacées poussent perpendiculairement sur les précédentes. A la fin de la deuxième année de cultivation, l'ancienne rosette foliacée jaunit, craque à la base et est remplacée par les nouvelles feuilles – une, deux rarement trois rosettes foliacées. La plus grande croissance de la partie supra terraine durant la période comprise entre la première et la troisième année de cultivation a été enregistrée durant les mois de mai à juin. La partie supra terraine de G. lutea meurt à la fin de la quatrième année de cultivation, restant uniquement des bourgeons hauts d'environ 2 cm. A partir de l'âge de deux ans, 2-3% des plantes développent 2-3 rosettes foliacées sur le caudex, pendant que les autres plantes ne développent qu'une seule.

REZUMAT: Particularit i ale cultiv rii ex situ a *Gentiana lutea* L. în Carpa ii Ucrainieni.

Acest articol prezint informa ii despre cultivarea *Gentiana lutea* L. Sunt prezentate caracterele stagiilor timpurii din ontogeneza speciei. Un accent important este pus pe tiparele de formare a organelor vegetative la plante de 1-5 ani, crescute ex-situ. A fost analizat germinarea *G. lutea* în laborator i pe teren. Pentru a stimula germinarea semin elor a fost utilizat stratificarea temperaturilor sc zute.

În general, rezultatele arat c specia poate fi cultivat în regim de cultur . O cre tere lunar a suprafe ei frunzei a fost identificat . A fost prezentat formarea rozetelor de frunze la *G. lutea* în perioada de vegeta ie, precum i dinamica de cre tere medie a în l imii plantelor de *G. lutea*. A fost stabilit c perechile de frunze din rozet nou formate cresc perpendicular pe cele anterioare. La sfâr itul celui de-al doilea an de cultivare, vechea rozet de îng lbene te i se desprinde la baz , fiind înlocuit de cea nou – una, dou , mai rar trei rozete. Cea mai puternic cre tere a p r ilor subp mântene în primii trei ani de cultivare se observ în mai i iunie. P r ile aeriene ale *G. lutea* mor la sfâr itul celui de-al patrulea an de cultivare, r mânând doar muguri de aproximativ 2 cm. Începând de la doi ani, 2-3% dintre plante formeaz 2-3 rozete de frunze pe caudex, pe când celelalte plante formeaz doar una.

INTRODUCTION

Gentiana lutea L. is a valuable medicinal plant which is included into the second edition of the Red Book of Ukraine as a vulnerable species. Due to the constant anthropogenic pressure, in addition to measures aimed at stabilizing the current range and its recovery, we made attempts to introduce the above-mentioned species in order to reintroduce it in natural habitats, facilitating the increase in the number of individuals. This work was carried out on a scientific basis following the principles of population biology.

MATERIAL AND METHODS

The object of the study was alpine species *G. lutea*. Seeds of *G. lutea* were collected on the Rohnyeska meadow (1550 m asl). To stimulate germination of seeds low-temperatures stratification was used. Seed quality sowing was studied in laboratory and field conditions. Our own methodology was used to identify the growth of plants, grown in culture. According to this methodology we selected 25 model plants, labeled them and measured morphoparameters of each pair of leaf rosettes at the beginning and the end of the month during the growth period. The difference between the data obtained at the end and the beginning of the month was the average growth, we calculated the arithmetic mean of the month growth for each pair of leaves. These digital data were processed statistically (Lakin, 1990).

RESULTS AND DISCUSSION

G. lutea is characterized by seed and vegetative reproduction in natural conditions. The seeds of yellow gentian, as well as of other species of *Gentiana* L, have underdeveloped embryo (Izrailson and Halinskaya 1979). Obviously, this feature of the seeds is one of the reasons for depressed seed reproduction in the natural conditions

In 2006, 1000 seeds of *G. lutea* were sowed in the experimental area in the Bohdan village. Soil seed germination amounted to 60% during the autumn sowing. Together with the study in the near-natural conditions, the studies of laboratory germination were conducted. Laboratory germination amounted to 6-8%. Shoots of *G. lutea* appeared in early April, had two cotyledonous leaves, were facing opposite direction, were oval, with a clear central vein and primary root. The average length of the leaf blade was 0.6 cm, width - 0.4 cm. Two months

after germination, the plant had a rosette with three pairs of real leaves. Here we have found a pattern: the leaves grow in pairs and each next pair grows perpendicularly to the previous one.

At the end of the first year of cultivation the rosette's leaves begin to turn yellow, only the fourth, fifth and sixth pairs stay green, the seventh pair begins to form. During this period three veins are clearly visible on the leaves, venation is arcuate. The average plant height is 2.4 cm. The plant stays green during the whole winter.

In the spring next year, after the snowmelt there are *G. lutea* rosettes with three pairs of green leaves that have left since the last year. During the second year of *G. lutea's* life new leaves begin to grow rapidly. In early May, a rosette of seven pairs of leaves is clearly visible. Plants care involves hoeing and weeding between rows and regular watering.

The results of the second year of *G. lutea* cultivation show that the first and the second pair of leaf rosette cease to function in early May and the third pair - in early June. The highest growth of morphoparameters of the vegetative shoots of the fourth couple of leaf rosettes was observed during May. Thus, the average length growth of the leaf blade is 2.6 cm, and the leaf blade width - 1.4 cm. At the beginning of August, the fourth pair of leaf rosette ceases to function. As for the fifth, sixth and seventh pair of leaf rosette, the highest growth is observed in May.

In early September, we observed such a phenomenon: the old leaf rosette of all of plants ceases to function, it cracks in its base and is replaced with the new one, two, rarely three leaf rosettes. In late October, the new rosettes of *G. lutea* have four pairs of leaves. The increase in length and width of the leaf blades of the new leaf rosette was very little during September and October: it ranges respectively from 0.2 to 1.6 cm and from 0.1 to 1.0 cm. At the end of the second and third year of *G. lutea's* life the new leaf rosettes remain green during the winter. The over ground part dies at the end of the fourth and fifth year of cultivation, only buds of about 2 cm high stay.

The interdependence of plants height and age is presented in Figure 1. According to the introduction success the species can be grown in culture. Now we continue to observe the dynamics of plants development in culture.

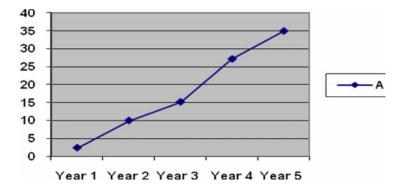


Fig 1. Dynamics of increase in height of *G. lutea* in culture (vertical axis stands for arithmetic mean, cm).

CONCLUSIONS

G. lutea shoots appear in early April. At the end of the first year of cultivation the plant is represented by a rosette of three pairs of leaves, the average height of plant is 2.4 cm.

In early September, the old leaf rosettes of *G. lutea* cease to function; they are replaced by the new ones - one, two, and rarely three leaf rosettes.

At the end of the first, second and third year of *G. lutea* cultivation new leaf rosettes stay green during the winter.

The over ground part of *G. lutea* dies at the end of fourth and fifth year of cultivation, only buds of about 2 cm high stay.

REFERENCES

- 1. Izrailson V.F., Halinskaya V.D. Possibility of introduction of some *Gentianaceae* species of the Altai Mountains in the forest steppe region of Western Siberia // Botany problems (Novosibirsk). 1979. V.14, 2. P.142-148. (in Russian)
- 2. Lakin G.F. Biometry. M.: Vysshaya shkola, 1990. 352 p. (in Russian)

DISTRIBUTION OF ENDEMIC AND RARE VASCULAR PLANT SPECIES IN THE UPPER TYSA BASIN WITHIN THE CARPATHIAN BIOSPHERE RESERVE (UKRAINE)

Tetiana ANTOSYAK * and Alla KOZURAK **

* Carpathian Biosphere Reserve, Botanical Laboratory, Krasne Pleso 77, Rakhiv, Ukraine, UA-90600, cbr-rakhiv@ukr.net

** Carpathian Biosphere Reserve, Botanical Laboratory, Krasne Pleso 77, Rakhiv, Ukraine, UA-90600, akozurak@rambler.ru

KEYWORDS: plants distribution, endemic and rare plant species, protection status.

ABSTRACT

The paper provides data on distribution, systematic composition and present status of endemic and rare vascular plant species in the Carpathian Biosphere Reserve within the upper Tysa river basin research area. Sixty two endemic species were found within the reserve, and the geographical distribution in the Carpathian region was indicated for each of them. A systematic analysis of their composition is being conducted.

A list of 138 vascular plant species found within the area, listed in the latest edition of The Red Data Book of Ukraine (2009), was presented on the basis of floristic research. In addition to the distribution, the type of rarity was specified for each species according to their conservation status in Ukraine.

RÉSUMÉ: La distribution des espèces végétales endémiques et rares du bassin supérieur de Tisza dans la Réserve de la biosphère des Carpates (Ukraine).

L'article fournit des données sur la distribution, la composition systématique et le statut actuel des plantes vasculaires endémiques et rares de la Reserve de la biosphère des Carpates dans la zone étudiée – le bassin supérieur de Tisza. Dans la biosphère ont été retrouvées 62 espèces endémiques dont la distribution géographique dans la région des Carpates est indiquée individuellement. A été également effectuée une analyse systématique de leur composition.

Une liste de 138 espèces végétales vasculaires trouvées dans la région et mentionnées dans la dernière version du Livre Rouge d'Ukraine (2009) a été présentée, liste basée sur les études floristiques. A part la distribution, le degré de rareté est spécifié pour chaque espèce, en fonction de son statut de conservation en Ukraine.

REZUMAT: Raspandirea speciilor de plante vasculare si endemice in bazinul superior al Tisei din Rezervatia Biosferei Carpatice (Ucraina).

Lucrarea prezinta date referitoare la raspandirea, structura sistematica si statutul actual al speciilor de plante vasculare rare si endemice din Rezervatia Biosferei Carpatice din cadrul zonei de cercetare – bazinul superior al Raului Tisa. Au fost gasite 62 de specii endemice in rezervatie, pentru fiecare din ele fiind indicata distributia geografica in regiunea carpatica. S-a facut o analiza sistematica a compozitiei lor. Este prezentata o lista de 138 de plante vasculare gasite in zona, care este prezentata in ultima editie a Cartii Rosii din Ucraina, pe baza analizelor floristice. In completarea raspandirii am specificat si tipul de raritate pentru fiecare specie in functie de statutul ei de conservare in Ucraina.

INTRODUCTION

The investigated area represents biodiversity of flora, characteristic for the southwestern macroslope of the Ukrainian-Carpathians. A significant part of this area belongs to the Carpathian Biosphere Reserve (CBR). The territory of the reserve includes all climate zones of the Ukrainian Carpathians, which are characteristic both for pre-montane planes, and subalpine and alpine zones. The lowest site is located at the altitude of 170 a a.s.l., and the highest – the highest mountain of Ukraine – Hoverla Mt., 2061 m a.s.l.

Over 1200 vascular plant species grow here, which comprises 59 % of the Ukrainian Carpathian flora. There are 7 European red-listed species here: *Astragalus krajinae* Domin, *Heracleum carpaticum* Porc., *Ranunculus malinovskii* A.Jelen. et Derv.-Sokol. (*R. kladni* Schur), *Pulmonaria filarszkyana* Jav., *Primula poloninensis* (Domin) Fed., *Silene dubia* Herbich, *Saussurea porcii* Degen [6], 4 species protected by the Bern Convention: *Narcissus angustifolius* Curt., *Campanula abietina* Griseb. et Schenk, *Poa deylii* Chrtek et Jir., *Botrychium multifidum* (S. G. Gmel.) Rupr., 4 International Red Book species: *Aconitum firmum* Reichenb., *Heracleum carpaticum* Porc., *Plantago atrata* Hoppe, *Ptarmica tenuifolia* (Schur) Schur) [7], 138 belong to the Red Book of Ukraine [5] and 146 – to the Regional Red List [2,3].

RESULTS AND DISCUSSIONS

A prominent place at CBR flora is occupied by endemic species. A complex analysis of rare and endemic Ukrainian Carpathian species was made by K. Malynovskyi, Yo. Tsaryk, V. Kyliak, Yu. Nesteruk. The authors conclusions were based on personal data [4].

62 endemic species are distributed within the represented protected massifs, which is 4,6 % of the total higher vascular plant number of CBR. 14 of them are common for the Carpathians in a whole, 25 - for the East Carpathians, 20 - East and South Carpathians, 2 - West-East Carpathians. The endemic core is made up by the East-Carpathian species. 13 out of which belong to the Red Book of Ukraine [1].

The characteristic feature is that a great number of endemic species is associated to limestone rocks of the subalpine belt. That is why the following mountain ranges are the most rich in terms of endemic species: Chornohora -40, Svydovets -38, Marmarosh -28 species (Tab. 1).

Table 1: Endemic plant species and their distribution within the upper Tysa basin; - red-listed plant species; CBR massifs: K - Kuziy, Sv – Svydovets, Ch – Chornohora, Mr – Maramuresh, U-Sh – Uhlia-Shyrokyi Luh, NV – Narcissi Valley; Endemics: c – all-Carpathian, e-c – East-Carpathian, e-s-c – East-South Carpathian, w-e-c – West-East Carpathian.

NO.	LATIN NAME	DISTRIBUTION IN THE CARPAHTIANS	CBR MASSIFS					
			K	Sv	Ch	Mr	U- Sh	Nv
Salica	iceae							
1	Salix retusa L. (S. kitaibeliana Willd.) *	с		+	+			
Caryo	phyllaceae							
2	Dianthus carpaticus Woloszcz.	e-s-c		+	+			
3	Minuartia zarecznyi (Zapal.) Klok.	с		+	+			
4	Silene dubia Herbich	e-s-c	+	+		+	+	

NO.	LATIN NAME	DISTRIBUTION IN THE CARPAHTIANS				BR SSIFS		
			K	Sv	Ch	Mr	U- Sh	Nv
Ranu	nculaceae							
5	Aconitum bucovinense Zapal.	e-c					+	
6	Aconitum jacquinii Reichenb. *	e-c			+			
7	Aconitum hosteanum Schur	e-c	+		+		+	
8	Aconitum nanum Baumg.	e-s-c		+	+			
9	Aconitum romanicum Woloszcs.	e-c	+	+	+	+		
10	Aquilegia transsilvanica Schur *	e-c		+				
11	Ranunculus carpaticus Herbich	e-s-c		+	+			
12	Ranunculus kladnii Schur	e-c		+	+			
13	Trollius transsilvanicus Schur	С			+			
Brass	icaceae							
14	Cardaminopsis neglecta (Schultes) Hayek	С	+	+				
Crass	ulaceae							
15	Jovibarba pressiana (Domin) Omelcz. et Czopik*	С	+			+	+	
Saxifi	ragaceae							
16	Chrysosplenium alpinum Schur	e-s-c			+	+	+	
Gross	ulariaceae							
17	Ribes carpaticum Schult.	с			+	+		
Rosac								
18	Alchemilla szaferi Pawl.	e-c			+			
19	Alchemilla turculensis Pawl.	e-c			+			
Fabac	ceaea	1						
20	Astragalus krajinae Domin *	e-s-c		+				
21	Genista oligosperma (Andrae.) Simk.*	e-s-c				+		
Euph	prbiaceae							
22	Euphorbia carpatica Woloszczak	e-c		+				
Viola								
23	Viola declinata Waldst. et Kit.	e-s-c	+	+	+	+	+	
Hyper	icaceae							
24	Hypericum alpigenum Kit	e-c		+	+	+		
	laceae							
25	Primula poloniensis (Domin.) Fed.	e-s-c	+	+	+			
-	anaceae							
26	Gentiana laciniata Kit. *	e-c		+	+			
Rubia					·			
27	Galium bellatulum Klok.	e-c		+				
	Galium carpaticum Klok.	e-c	+				+	
29	Galium transcarpaticum Stojko et Tasenkevich	e-c	+				+	
	inaceae		L '	1	I	I	I	I
30	Pulmonaria filarszkyana Jav.	e-c			+	+	+	
31	Symphytum cordatum Waldst. et Kit. ex Willd.	c	+	+	+	+	+	
Lamia				т		Г		I
32	Acinos alpinus (Simonk.) Klok. (A. baumgartenii)	8.0		-			-	
33	Melittis carpatica Klok.	e-c	+	+	<u> </u>	+	++	
	Thymus alternans Klok.	e-c						
34		e-c	+	+		+	+	+
35	Thymus clandestinus (Th. enervius) Klok.	С	I		+			

NO.	LATIN NAME	DISTRIBUTION IN THE CARPAHTIANS	CBR MASSIFS							
			K	Sv	Ch Mi		U- Sh	Nv		
Scrop	hulariaceae					-		-		
36	Melampyrum herbichii Wolosz.	e-s-c	+	+		+				
37	Melampyrum saxosum Baumg.	e-c		+	+	+	+			
Dipsa	caceae									
38	Scabiosa lucida Vill (S. opaca) Klok.	e-s-c		+		+	+			
	anulaceae									
39	Campanula carpatica Jacq. *	с	+			+	+			
40	Campanula abietina Griseb. et Schenk	e-s-c	+	+	+	+	+			
41	Phyteuma vagneri A. Kerner	e-s-c	+	+	+	+	+			
42	Phyteuma tetramerum Schur	e-s-c	+		+		+			
Astero	nceae									
43	Achillea schurii Sch.Bip.(Ptarmica tenuifolia) *	e-s-c			+	+	+			
44	Carduus kerneri Simonk.	e-s-c	+	+	+	+				
45	Centauria carpatica (Porc.) Porc.	e-c	+	+	+	+	+			
46	Centaurea marmarosiensis (Jav.) Czer.	e-c			+					
47	Centaurea phrygia L.	e-c	+	+		+	+	+		
48	Doronicum carpaticum (Griseb. et Schenk) Nyman	e-s-c		+	+	+	+			
49	Hieracium caesiogenum Woloszc. et Zahn	e-c					+			
50	Leontodon pseudotaraxaci Schur	С		+						
51	Leontodon repens Schur	e-c	+		+	+				
52	Leontodon schischkinii V. Vassil.	w-e-c		+	+					
53	Leucanthemum subalpinum (Simonk.) Tzvel. (L. raciborskii Pop. et Chrshan.)	e-s-c		+	+	+				
54	Leucanthemum waldsteinii (Sch.Bip) Pouzar (L. rotundifolia Waldst. et Kit.)	С	+	+	+	+	+			
55	Senecio carpaticus Herbich*	С		+	+					
56	Saussurea porcii Degen *	e-c			+					
Poace	· · · ·	•								
57	Dactylis glomerata L. (D. slovenica Domin)	w-e-c			+	+		+		
58	Festuca carpatica F. Dietr.	С		+						
59	Festuca porcii Hackel *	e-s-c	+		+					
60	Festuca versicolor Tausch	С		+	+					
61	Poa deylii Chrtek et Jiras (P.granitica auct.)	e-s-c		+		+				
62	Trisetum ciliare (Kit.) Domin	с		+	+					
	Total	62	23	38	40	28	25	3		

The structure of the endemic flora of the Carpathian Biosphere Reserve consists of 22 families and 43 genera. The largest number of endemic species contains Asteraceae family listed with 14 plant species, Ranunculaceae - 9 species, Poaceae - 6 species. The dominant genera by few endemic species are *Aconitum, Galium, Thymus, Campanula, Leontodon*; * protection status.

Table 2: Systematic list of higher vascular plants listed to the Red Book of Ukraine; ° – European Red List. ® – Regional Red List. ^ – endemics. © – sub-endemics. ■ – data according to RBU; * –data based on CBR herbarium samples. R – rare; En – endangered; Vu – vulnerable; Ex – extint taxon; No identification – No id.

NO.	Latin name (synonim)	Genus			CBR	Massif			
			K	Sv	Ch	Mr	U- Sh	N V	*
1	Diphasiastrum alpinum Holub (Lycopodium alpinum L.) ®	Lycopodiaceae			+		+		R
2	Lycopodium annotinum L.	Lycopodiaceae		+	+	+	+		Vu
3	<i>Huperzia selago</i> (L.) Bernh. ex Schrank et Mart. (<i>Lycopodium selago</i> L.)	Huperziaceae	+	+	+	+	+		No id
4	Selaginella selaginoides (L.) P. Beauv. ex Mart. et Schrank	Selaginellaceae		+	+				Vu
5	Botrychium lunaria (L.) Sw. ®	Ophioglossaceae		+	+		+		Vu
6	<i>Botrychium matricariifolium</i> (A. Braun ex Döll) W.D.J. Koch ®	Ophioglossaceae		-	-				En
7	Botrychium multifidum (S. G. Gmel.) Rupr. ®*	Ophioglossaceae				+			R
8	<i>Cystopteris alpina</i> (Lam.) Desv. (C. regia) ®*	Cystopteridaceae	+						R
9	Cystopteris montana (Lam.) Bernh. ex Desv. ®*	Cystopteridaceae		+	+	+			R
10	<i>Cystopteris sudetica</i> A. Braun et Milde®*	Cystopteridaceae			+		+		No id
11	Taxus baccata L.	Taxaceae	+			+	+		Vu
12	Pinus cembra L.	Pinaceae	IN	+	+				Vu
13	Aconitum jacquinii Rchb. ^	Ranunculaceae		•	+				R
14	Anemone narcissiflora L. ®	Ranunculaceae		+	+	+	+		Vu
15	Aquilegia nigricans Baumg.	Ranunculaceae		+		•			En
16	Aquilegia transsilvanica Schur ^*	Ranunculaceae		+					En
17	Pulsatilla scherfelii (Ullep.) Skalicky (P. alba auct. non Rchb.)	Ranunculaceae		+	+	+			R
18	Ranunculus thora L. (R. tatrae Borbàs)	Ranunculaceae		+	+	+			R
19	Dichodon cerastioides (L.) Rchb. (Cerastium cerastoides (L.) Britt.) ®	Caryophyllaceae		-	-	+	+		R
20	Minuartia pauciflora (Kit. ex Kanitz) Dvo akovà (M. zarecznyi (Zapal.) Klokov ^ ®	Caryophyllaceae		+	+				R
21	Oxyria digyna (L.) Hill ®	Polygonaceae		+					R
22	Biscutella laevigata L. s. I. ®	Brassicaceae		+					R
23	Draba aizoides L. ®	Brassicaceae		•					En
24	Lunaria rediviva L.	Brassicaceae	+			+	+		No id.
25	Salix alpina Scop. ®	Salicaceae		•					En
26	Salix herbaceae L.	Salicaceae				•			R
27	Salix retusa L. (S. kitaibeliana Willd.) ^	Salicaceae		+	+				R
28	Loiseleuria procumbens (L.) Desv. ®	Ericaceae			+				R

NO.	Latin name (synonim)	Genus			CBR	Massif	1		
			К	Sv	Ch	Mr	U- Sh	N V	*
29	Rhododendron myrtifolium Schott et Kotschy (Rh. kotschyi Simonk.) ©	Ericaceae		+	+	+			No id.
30	Primula halleri J. F. Gmel. ®	Primulaceae		+	•				R
31	Primula minima L.	Primulaceae			•	+			R
32	Jovibarba hirta (L.) Opiz (J. preissiana (Domin) Omelczuk et Czopik) [^] ®	Crassulaceae	+			+	+		R
33	Rhodiola rosea L.	Crassulaceae		+	+				Vu
34	Sedum antiquum Omelcz. et Zaverucha (S. hispanicum auct. non L.) ®	Crassulaceae	+				+		R
35	Sempervivum montanum L. ^	Crassulaceae			•	+			R
36	Saxifraga aizoides L.*	Saxifragaceae			+	+			En
37	Saxifraga androsacea L.	Saxifragaceae		+	•				R
38	Saxifraga bryoides L. ®	Saxifragaceae			+				R
39	Saxifraga carpathica Sternb. (S. carpathica Rchb.) ®^	Saxifragaceae		•	+				R
40	Dryas octopetala L.	Rosaceae		+					R
41	Astragalus krajinae Domin ° ^	Fabaceae		+					R
42	<i>Chamaecytisus podolicus</i> (Blocki) Klask. °	Fabaceae							Vu
43	Genista oligosperma (Andrae) Simonk.	Fabaceae				+			Ex
44	<i>Hedysarum hedysaroides</i> (L.) Schinz et Thell. (<i>H. obscurum</i> L.)	Fabaceae		+	+				En
45	Lathyrus laevigatus (Waldst. et Kit.) Fritsch ® ^	Fabaceae	+					+	R
46	Securigera elegans (Pan i) Lassen (Coronilla elegans Pan i)	Fabaceae					+		Vu
47	Trifolium badium Schreb. ®	Fabaceae		•					R
48	Conioselinum vaginatum (Spreng.) Thell. (C. tataricum Hoffm.)®	Apiaceae					+		R
49	Lonicera caerulea L.® ^	Caprifoliaceae			•				R
50	Succisella inflexa (Kluk) G. Beck®*	Dipsacaceae						+	R
51	Gentiana acaulis L.	Gentianaceae	ļ	+	+	+			R
52	Gentiana laciniata Kit. ex Kanitz ^	Gentianaceae	-	+	+				R
53	Gentiana lutea L.	Gentianaceae			+	+			Vu
54	Gentiana nivalis L.®	Gentianaceae	<u> </u>	•					En
55	Gentiana punctata L.	Gentianaceae		+	+	+			Vu
56	Swertia perennis L. (incl. S.alpestris Baumg. ex Fuss)	Gentianaceae		+	+				Vu
57	Atropa belladonna L.	Solanaceae	+			+	+		Vu
58	Scopolia carniolica Jacg.	Solanaceae	+	+		+	+		No id.
59	Pedicularis oederi Vahl	Orobanchaceae			+				En
60	Veronica aphylla L.®	Veronicaceae	<u> </u>	+	<u> </u>	<u> </u>	<u> </u>		R
61	Veronica bellidioides L. ®	Veronicaceae				•			En

NO.	Latin name (synonim)	Genus			CBR	Massif	ſ		
			К	Sv	Ch	Mr	U- Sh	N V	*
62	Veronica fruticans Jacg. ®	Veronicaceae				-			R
63	Pinguicula alpina L.	Lentibulariaceae		+	+				R
64	Pinguicula vulgaris L.*	Lentibulariaceae		+					Vu
65	Campanula carpatica Jacg. ^	Campanulaceae	+			+	+		R
66	Campanula kladniana (Schur) Witasek ©	Campanulaceae		+	+	-			R
67	Antennaria carpatica (Wahlenb.) Bluff et Fingerh. ^	Asteraceae		+		+			R
68	Anthemis carpatica Waldst. et Kit. ex Willd.®	Asteraceae				+			En
69	Aster alpinus L. ®	Asteraceae		+					R
70	Erigeron alpinus L. ®	Asteraceae							R
71	Doronicum stiriacum (Vill.) Dalla Torre (D. clusii auct. non (All.) Tausch	Asteraceae			+				R
72	Leontopodium alpinum Cass.	Asteraceae		+					En
73	Ptarmica lingulata Willd. et Kit. DC.								D
	(Achillea lingulata Waldst. et Kit.) ©	Asteraceae		+	+				R
74	Ptarmica tenuifolia (Schur) Schur (Achillea schurii Sch. Bip.)^	Asteraceae		+	+	+			R
75	Saussurea alpina (L.) DC.	Asteraceae			+				R
76	Saussurea porcii Degen ° ^	Asteraceae			+				R
77	Senecio carpathicus Herbich ^ ®	Asteraceae			+				R
78									No
	Colchicum autumnale L.	Liliaceae					+	+	id.
79	Erytronium dens-canis L.	Liliaceae	+				+	+	R
80	Lilium martagon L.	Liliaceae	+	+	+	+	+	+	No id.
81	Lloydia serotina (L.) Rchb. ®	Liliaceae		-	-				R
82	Galanthus nivalis L.	Amaryllidaceae	+	+	+	+	+		No id.
83	Leucojum vernum L.	Amaryllidaceae					+	+	No id.
83	Narcissus angustifolius Curtis	Amaryllidaceae		+		+	Ŧ	+	Vu
85	Crocus banaticus J. Gay	Iridaceae		т		т		+	Vu
05	Crocus bununcus 5. Gay	Inducede						1	No
86	Crocus heuffelianus Herb.	Iridaceae	+	+	+	+	+	+	id.
87	Gladiolus imbricatus L.	Iridaceae	+					+	Vu
88	Iris sibirica L. ®	Iridaceae	1		1	1		+	Vu
89	Iris pseudocyperus Schur	Iridaceae	+				+		R
90	Anacamptis coriophora (L.) R.M. Bateman, Pridgeon et M.W. Chase s.l. (Orchis coriophora L.)	Orchidaceae					+	+	Vu
91	Anacamptis laxiflora (Lam.) R.M. Bateman, Pridgeon et M.W. Chase (Orchis laxiflora Lam.) *	Orchidaceae						+	Vu
92	Anacamptis morio (L.) R.M. Bareman, Pridgeon et M.W. Chase (Orchis morio L.)	Orchidaceae			•		+	+	Vu

NO.	LATIN NAME (SYNONIM)	GENUS		(CBR M	IASSI	F		1
			К	Sv	Ch	Mr	U- Sh	N V	*
93	Anacamptis palustris (Jacg.) R.M. Bareman, Pridgeon et M.W. Chase (Orchis palustris Jacg.)	Orchidaceae					+	+	Vu
94	<i>Cephalanthera damasonium</i> (Mill.) Druce	Orchidaceae	+				+		R
95	Cephalanthera longifolia (L.) Fritsch.	Orchidaceae	+				+		R
96	Cephalanthera rubra (L.) Rich.	Orchidaceae	+						R
97	Coeloglossum viride (L.) C. Hartm.	Orchidaceae			+				R
98	Corallorhiza trifida Chàtel.	Orchidaceae			+		+		R
99	Dactylorhiza cordigera (Fries) Soó (Orchis cordigera Fries)	Orchidaceae		+	+	+			Vu
100	Dactylorhiza fuchsii (Druce) Soó (Orchis fuchsii Druce) ®	Orchidaceae			+		+		No id.
101	Dactylorhiza incarnata (L.) Soó (Orchis incarnata L., O. latifolia L. nom. rej.) ®	Orchidaceae						+	Vu
102	Dactylorhiza maculata (L.) Soó (Orchis maculata L.)	Orchidaceae	+		+		+	+	Vu
103	Dactylorhiza majalis (Rchb.) P. F. Hunt et Summerhayes, s.l. (Orchis majalis Rchb. nom. Conserv.)	Orchidaceae	+				+	+	R
104	Dactylorhiza sambucina (L.) Soó (Orchis sambucina L.)	Orchidaceae	+			+	+		Vu
105	<i>Epipactis atrorubens</i> (Hoffm. ex Bernh.) Besser	Orchidaceae	+			+	+		Vu
106	Epipactis helleborine (L.) Crantz	Orchidaceae	+		+		+		No id.
107	Epipactis palustris (L.) Crantz	Orchidaceae	+				+		Vu
108	Epipogium aphyllum Sw.	Orchidaceae					+		En
109	Goodyera repens (L.) R. Br.	Orchidaceae			+				Vu
110	Gymnadenia conopsea (L.) R. Br. ®	Orchidaceae	+	+	+	+	+	+	Vu
111	Herminium monorchis (L.) R. Br	Orchidaceae							En
112	Listera cordata (L.) R. Br	Orchidaceae			+				Vu
112	Elstera corada (E.) K. Bi	Oremudeede			1				No
113	Listera ovata (L.) R. Br	Orchidaceae	+		+		+		id.
114	Neottia nidus-avis (L.) Rich.	Orchidaceae	+		+	+	+		id.
115	Neotinea ustulata (L.) R.M. Bateman, Pridgeon et M.W. Chase (Orchis ustulata L.)	Orchidaceae	+				+	+	En
116	Orchis mascula (L.) L.	Orchidaceae					+	+	Vu
117	Orchis pallens L.*	Orchidaceae	+						En
118	Orchis signifera Vest.	Orchidaceae							En
119	Platanthera bifolia (L.) Rich.	Orchidaceae	+		+	+	+		No id.
120	<i>Pseudorchis albida</i> (L.) A. Löve et D. Löve <i>(Leucorchis albida</i> (L.) E. Mey)	Orchidaceae			+	+			Vu
121	Traunsteinera globosa (L.) Rchb.	Orchidaceae	+		+		+		Vu
122	Carex bicolor All. ®	Cyperaceae							En

NO.	Latin name (synonim)	Genus			CBR	Massif			
			К	Sv	Ch	Mr	U- Sh	N V	*
123	Carex buxbaumii Wahlenb.	Cyperaceae			+			+	Vu
124	Carex davalliana Smith	Cyperaceae			+				Vu
125	Carex fuliginosa Schkuhr ®	Cyperaceae		•	•				R
126	Carex lachenalii Schkuhr (Carex tripartita auct. non All.) ®	Cyperaceae		-					En
127	Carex pauciflora Lightf.	Cyperaceae		+					Vu
128	Carex rupestris All.	Cyperaceae			•				R
129	Carex umbrosa Host	Cyperaceae			•				No id.
130	Carex vaginata Tausch ®	Cyperaceae			•				En
131	Eleocharis carniolica W.D.J. Koch ®	Cyperaceae						•	Vu
132	Agrostis rupestris All. ®	Poaceae			-				En
133	<i>Bellardiochloa violacea</i> (Bellardi) Chiov.®	Poaceae		-	+				R
134	<i>Festuca drymeja</i> Mert. et W.D. J. Koch ®	Poaceae	+		•	•	+		Vu
135	Festuca heterophylla Lam.*	Poaceae				+			Vu
136	Festuca porcii Hack. ^	Poaceae	+		+				Vu
137					_	_			No
	Festuca saxatilis Schur ®	Poaceae		+		•			id.
138	Oreochloa disticha (Wulfen) Link	Poaceae			+				En
	Total								R
			24	(2)	70	10	4.5	22	B
1			34	62	78	46	45	23	U

CONCLUSIONS

The following factors have a negative impact on endemic and rare flora: unsustainable forestry, intense pasture, particularly in the highlands, and collection of plant raw-material for various goods. Recently, there has been rapid growth of the destructive influence of recreation on natural ecosystems, especially in alpine areas, where the largest number of rare plants including endemics occur. To conserve and restore the populations of these species, the system of protected areas should be expanded, and it is also necessary to monitor the current state of these territories, and to ensure research for future developments.

REFERENCES

- Antosiak . ., Voloschuk . ., Kozurak . . Distribution of endemic vascular plant species on the territory of the Carpathian Biosphere Reserve // Proceedings of the Uzhgorod National University. Series Biology. – 2009.– Vol. 25. – P. 67-70 (in Ukrainian)
- 2. Hamor F.D., Y. Dovhanych, V.F. Pokynchereda. Ecological situation in the Upper Tysa basin within the part of Ukrainian-Romanian border and ways of stabilization. Uzhgorod, 2010. 72 p. (in Ukrainian).
- Hamor F.D., Hamor A.F., Antosiak T.M. Regional Red List of vascular plants of the Transcarpathia and practical aspects of protection // Proceedings of the Uzhgorod National University. Series Biology. – 2009.– Vol. 25. – P. 89-107
- 4. Malynovskyi K, Tsaryk Y., Kyiak V, Nesteruk Y. Rare, endemic, relict and boundary areal plant species of the Ukrainian Carpathians. L.:Liga-Press, 2002. –76 p
- 5. Red Data Book of Ukraine. Plant Kingdom / ed. Y.P. Didukh .: Global consulting, 2009. 900 p.
- 6. European List of Globally Threatened Animals and Plants. New York: United Nations
- 7. Walter K. S. & Gillet H.J. [eds]. 1997 IUCN Red List of Threatened Plants. IUCN Gland

HABITATS SUITABILITY OF HIGHLY INVASIVE PLANTS SPECIES IN THE UKRAINIAN PART OF THE UPPER TISA BASIN

Bohdan PROTS * and Maria SIMPSON **

* State Museum of Natural History, NAS of Ukraine and WWF Danube Carpathian Programme, 18 Teatralna Str., Lviv 79008, Ukraine, bohdan.prots@gmail.com

** ²The Johns Hopkins University, 1717 Massachusetts Avenue, NW, Suite 101, Washington DC, 20036 USA, mpsimps@gmail.com

KEYWORDS: invasive plant species, plants distribution, prediction modeling, habitats suitability, Upper Tisa basin, Ukrainian Carpathian.

ABSTRACT

The Ukrainian Carpathians Mts are experiencing increased levels of plant invasion and disturbances to natural ecosystems, and an investigation of the implications of these trends for biodiversity preservation is of paramount importance. The area of upper Tysa (Tisza) river basin is selected for our studies. The eleven most aggressive non-native invasive plant species (NIPS) have been selected for the study: Acer negundo L., Reynoutria japonica Houtt., Reynoutria x bohemica Chrtek. and Chrtková, Echinocystis lobata (Michx.) Torr. and Grey, Impatients glandulifera Royle, Heracleum sosnowskyi Manden, Robinia pseudoacacia L., Helianthus tuberosus L., Solidago canadensis L., Solidago gigantean Aiton and Ambrosia artemisiifolia L. Using two types of species distribution modelling software packages, Maxent and BIOMOD, areas suitable for establishment of eleven NIPS already present in the upper part of the Tysa river are predicted based on six covariates representing climatic, topographic, and disturbance gradients. All received models have a high predictive performance. The Maxent generally predicts a larger area to be suitable than BIOMOD, but BIOMOD algorithms predict a slightly greater proportion of the study area to be suitable. Regardless of algorithm, virtually almost all of linear habitats (riparian habitats and major roads) at lower elevations of upper Tysa basin area (up to approximately 400 m) and also for some territories with such habitats (up to 750 m) are currently at risk to become invaded by several aggressive species. Based on dispersal success of the studied invasive species, invasion of protected areas is likely if current trends continue and eradication of species is highly unrealistic. The conservation planning must be changed to include the presence and management of invasive species in protected areas and ecological networks (for most of cases) based on current economic and management situation.

ZUSAMMENFASSUNG: Die Habitat Eignung hoch invasiver Pflanzenarten im ukrainischen Teil des oberen Einzugsgebietes der Theiß (Tysa, Tisza).

Die ukrainischen Karpaten sind in zunehmendem Maße der Ausbreitung invasiver Arten und Störungen der natürlichen Ökosysteme unterworfen, so dass eine Erfassung der Auswirkungen dieser Entwicklungen für die Bewahrung der Biodiversität von höchster Wichtigkeit ist. Für unsere Studien wurde das Einzugsgebiet der oberen Theiß (Tysa/Tisza) ausgewählt, wobei sich die Untersuchungen auf die elf am meisten aggressiven, fremden Arten (NIPS) beziehen: *Acer negundo* L., *Reynoutria japonica* Houtt., *Reynoutria x bohemica* Chrtek. und Chrtková, *Echinocystis lobata* (Michx.) Torr. und Grey, *Impatiens glandulifera* Royle, *Heracleum sosnowskyi* Manden, *Robinia pseudoacacia* L., *Helianthus tuberosus* L., Solidago canadensis L., Solidago gigantean Aiton and Ambrosia artemisiifolia L. Unter Anwendung zwei unterschiedlicher Pakete von Software Modellierungstypen Maxent und BIOMOD zur Darstellung der Artenverteilung, werden die für die Ausbreitung der elf genannten invasiven Arten geeigneten Gebiete auf Grund von sechs Co-variaten ermittelt, die klimatische, topographische und Störungsgradienten betreffen. Alle errechneten Modelle gewährleisten eine hohe Leistung voraussagbarer Möglichkeiten. Maxent sagt im allgemeinen ein größeres Gebiet zur möglichen Ausbreitung voraus als BIOMOD, die Algorhytmen des Letzteren zeigen jedoch eine etwas größere Proportion des Untersuchungsgebietes als geeignet an. Ungeachtet vom Algorhytmus, sind gegenwärtig die meisten der linearen Habitate (Uferhabitate und größere Straßen) niedrigerer Höhenlagen im oberen Einzugsgebiet der Theiß (bis zu 400 m), ebenso einige Gebiete mit solchen Habitaten (bis zu 750 m) durch die Besiedlung mehrerer invasiver Arten gefährdet. Auf Grundlage des Verbreitungserfolgs der untersuchten invasiven Arten, ist die Invasion der Schutzgebiete wahrscheinlich, wenn sich die gegenwärtige Entwicklung fortsetzt und die Ausrottung der Arten in hohem Maße unrealistisch. Die Naturschutzplanung muss dahingehend geändert werden, dass Vorkommen und Management der invasiven Arten in Schutzgebieten und ökologischen Netzwerken (in den meisten Fällen) auf Grund der derzeitigen wirtschaftlichen und Pflegesituation mit eingeschlossen ist.

REZUMAT: Potrivirea habitatelor pentru speciile puternic invazive din partea ucrainean a bazinului superior al Tisei.

Carpa ii Ucraineni se confrunt cu o cre tere a nivelului invaziei de plante i a interven iei în ecosistemele naturale, iar investigarea implica iilor acestor tendin e pentru conservarea biodiversit ii este de o importan capital . Bazinul superior al Tisei este selectat pentru studiile noastre. Cele mai agresive 11 specii invazive non-native (NIPS) au fost selectate pentru studiu: Acer negundo L., Reynoutria japonica Houtt., Reynoutria x bohemica Chrtek. and Chrtková, Echinocystis lobata (Michx.) Torr. and Grey, Impatiens glandulifera Royle, Heracleum sosnowskyi Manden, Robinia pseudoacacia L., Helianthus tuberosus L., Solidago canadensis L., Solidago gigantean Aiton i Ambrosia artemisiifolia L. Cu ajutorul a dou pachete software de modelare a distribu iei speciilor, Maxent i BIOMOD, arealele cele mai potrivite pentru r spândirea celor 11 NIPS deja prezente în bazinul superior al Tisei sunt anticipate, bazându-ne pe ase variabile de control care reprezint gradiente climatice, topografice sau de disturban . Toate modelele realizate au un grad ridicat de performan în predic ie. Maxent prezice, în general, un areal mai mare potrivit pentru speciile invazive decât BIOMOD, dar algoritmii BIOMOD prezic o propor ie mai mare a ariei în studiu ca fiind potrivit. Indiferent de algoritm, teoretic aproape toate habitatele liniare (habitate ripariene i drumuri principale) de la altitudinile joase ale bazinului superior al Tisei (pân în jurul a 400 m) i câteva teritorii cu astfel de habitate (pân la 750 m) se afl la ora actual în pericol de a fi invadate de diverse specii agresive. Bazat pe succesul de dispersie al speciilor invazive studiate, invazia ariilor protejate este probabil dac tendin ele actuale continu, iar eradicarea speciilor este profund nerealist . Planurile de conservare trebuie schimbate pentru a include prezen a i managementul speciilor invazive în ariile protejate, precum i re ele ecologice (pentru majoritatea cazurilor), bazate pe situa ia economic i de management actual.

INTRODUCTION

Increasing evidence has emerged demonstrating that invasive plant species negatively impact plant communities in the invaded range and that these impacts will most likely be amplified by climate change and anthropogenic disturbances (Thuiller et al., 2007; Brandes and Nitzsche 2006; Dukes 2000; Broennemann et al., 2007; Dukes and Mooney 1999; Nagel et al., 2004; Drake et al., 1997). The Ukrainian Carpathians (UA Carpathians here forth) are experiencing increased levels of plant invasion and disturbances to natural ecosystems, and an investigation of the implications of these trends for biodiversity preservation is of paramount importance.

The UA Carpathians mirror the ecological and economic importance of the whole Carpathian ecoregion. The mountains are home to virgin beech forests that are among the oldest in Europe, and, according to the WWF Carpathian Programme (2007), "with 2,012 species of vascular plants, the Eastern Carpathians are [...], after Crimea, Ukraine's richest area in terms of flora" (Wesolowski 2005). Floristic biodiversity also includes a large number of non-vascular species, among them approximately 500 species of mosses. Around 860 species of lichens are also found in the Eastern Carpathians (Tasienkevych 2008).

The Tysa (Tisza) river is the longest tributary of the Danube (966 km) and drains an area of 157,186 km² in five countries (Slovakia, Ukraine, Hungary, Romania, Serbia). Tysa can be divided into three main sections: (1) the mountainous Upper Tisza in Ukraine, upstream of the Ukrainian-Hungarian border; (2) the Middle Tisza in Hungary, which is joined by large tributaries including the Bodrog and the Slaná/Sajó (both fed by water from the Carpathian Mountains in Slovakia and Ukraine), as well as the Some /Szamos, the Cri ul/Körös River system and the Mure /Maros from Transylvania the Lower Tisza downstream of the Hungarian-Serbian border, fed directly by the Bega/Begej, and indirectly by other tributaries via the Danube – Tisza – Danube Canal System.

The upper part of the Tysa river basin was our study area and delineated in Figs. 2 and 3. The UA Carpathians extend over an area of 24,000 km². The upper Tysa basin covers near 1/3 of this area. The area is one of "biodiversity hotspots" for the Carpathians with high number of endemic species, protected areas and unique nature heritage, like primeval beech forests. Upper part of the territory consists of large areas of beach and spruce-beech forests and mountain areas with alpine meadows, bogs and mountain streams with cascades (Hamar and Sarkany-Kiss 1999). Further downstream are lower hills with oak forests, as well as large floodplain of Tysa river, which is substantially transformed starting the XIX century. Within whole Transcarpathian Plain alone, an area of about 20,000 ha of wetlands has been destroyed over the last century. Furthermore, the present Ukrainian economic stagnation adds to the pressure upon these forests. Illegal logging still is a serious economic and environmental problem for the region. The proposed study area is also internationally very important. It is located near the borders with four countries: Romania, Hungary, Slovakia, and Poland.

Highly-invasive, non-native plant species (NIPS here forth) have established thriving populations along rivers and roads at low elevations. Utilizing the Alien Plant Ranking System (APRS) developed by the Northern Prairie Wildlife Research Centre (APRS Implementation Team 2000), Prots (2011) determined the eleven most aggressive NIPS to be: *Acer negundo* L., *Reynoutria japonica* Houtt., *Reynoutria x bohemica* Chrtek. and Chrtková, *Echinocystis lobata* (Michx.) Torr. and Grey, *Impatiens glandulifera* Royle, *Heracleum sosnowskyi* Manden, *Robinia pseudoacacia* L., *Helianthus tuberosus* L., *Solidago canadensis* L., *Solidago gigantean* Aiton, and *Ambrosia artemisiifolia* L. The successful proliferation of the species can

be attributed to competitive traits which allow them to exclude native species from a habitat. These traits include high fecundity and recruitment, fast growth rates, tolerance to environmental stressors (e.g., seeds enter dormancy when exposed to environmental stress), vegetative reproduction, and high adaptability to long-distance dispersal. Most importantly, the NIPS exhibit high levels of phenotypic plasticity and can thus adapt to a range of environmental conditions and foremost to relatively high levels of disturbances (Petit et al., 2004; Sakai et al., 2001). All NIPS capitalize on anthropogenic or, albeit to a lesser degree, natural disturbances and function as pioneer species that rapidly colonize habitats after disturbance events. Disturbances in form of unregulated forestry practices, pollution, and habitat fragmentation and destruction as a result of changing land-use and infrastructure development have meanwhile increased in the UA Carpathians (Elbakidze and Angelstam 2007; Nazarov et al., 2001; Kuemmerle et al., 2009; Protopopova et al., 2006; Keeton and Crow 2010).

The impacts of NIPS in the introduced range are evident on several ecological levels of organization. At the genetic level, native species can potentially lose genetic variability and thus viability due to hybridization with non indigenous relatives (Protopopova et al., 2006). At the individual level, the highly aggressive NIPS adversely impact the growth, survival, and migration of components of native plant populations. At the population level, this leads to a decrease in abundance and population growth rates and can cause extinction of entire populations, effects that can be extended to the community (Chornesky and Randall 2003; Hulme et al., 2009). At the ecosystem level, by manipulating biotic or abiotic components of an ecosystem, e.g., changes in nutrient loads in soils due to high rates of biomass production and subsequent decomposition, NIPS change its functions. Most importantly, populations of native species and entire ecosystems in the upper part of the Tysa river basin, like in whole UA Carpathians, are threatened mostly by the cumulative impacts of NIPS. Rarely does one find only one species in an ecosystem; instead, in ecosystems currently highly impacted by NIPS, i.e., riparian and roadside communities, one encounters several of the species competing with each other – having almost completely displaced native herbaceous vegetation. Such trends are alarming and require a quantification of the potential long-term impact of NIPS on biodiversity patterns in the UA Carpathians.

Using two types of species distribution modelling software packages, Maxent and BIOMOD, areas suitable for establishment of eleven NIPS already present in the upper part of the Tysa river basin are predicted based on six covariates representing climatic, topographic, and disturbance gradients. Predictor variables are thus chosen to portray areas at high risk of plant invasion and not the entire ecological niche of the species because the latter cannot be determined easily for these rapidly spreading, highly adaptive species (Dullinger et al., 2009; Austin 2002; Peterson 2006; Evangelista et al., 2008). The reasons is that different models tend to produce different results for a species given the same parameters, and the most accurate model is not the same for all species in one study area (Thuiller, 2003). These inter-model variations are often amplified when models are projected to different regions or climates (Hijmans and Graham, 2006; Phillips, 2010).

Our main research question is: given climatic, topographic, and anthropogenic predictors that limit the distribution of suitable habitats for invasive species establishment in the upper Tysa river basin, what is the potential threat of invasion in protected areas under current values of the predictors?

MATERIAL AND METHODS Species presence data

Near one thousand presence records of non-native invasive plant species (NIPS) (mentioned above) have been collected by B. Prots from years 1990-2011 and by B. Vykhor (2009-2011) and supplemented with reliable herbaria records of the University of Lviv (LW), the University of Uzhgorod (UU), the State Museum of Natural History in Lviv (LWS), and the University of Chernivtsi (CHER) for upper part of Tysa river basin. Each of the species is modelled individually, with the exception of *Solidago* spp. and *Reynoutria* spp. These two taxa have very similar physiologies and realized niches in their invaded range, and the probability is high that mistakes were made in older datasets (herbarium records and literature data) in identifying the genera as separate species. Therefore, each genus/taxon is modelled as one complex, i.e., the complex of *Reynoutria* spp. (*R. japonica* and *R. x bohemica*) and the complex of *Solidago* spp. (*S. canadensis* and *S. gigantea*).

For each species/taxonomic complex, the records are georeferenced to a precision of at least 10 meters. When observation points were taken, all locations were at least 50 m apart in order to avoid spatial autocorrelation. Only locations where permanent populations have become established (occupying a sampling unit of 50 m² in consecutive years) have been included in the modelling in order to minimize model inaccuracies due to casual, opportunistic observations.

All data are in a presence-only format. Presence-absence data sets are not available for the species studied here and, even if available, could be potentially misleading for the reasons explained above, i.e., the species are not in equilibrium with their environment. Nevertheless, the algorithms used in this study require a basis for distinguishing between suitable and unsuitable habitat. Maxent does so by sampling 10,000 random background points from the entire study area, and BIOMOD extracts 10,000 random pseudo-absence points from the study area outside a radius of 3 km around each presence point.

Predictor variables

Initially, 20 bioclimatic and 5 topographic/land-cover variables were available for modelling (Table 1). Of the 20 bioclimatic variables, 19 were retrieved as ESRI grids from the WorldClim global database (Hijmans et al., 2005). The climatic layers "were generated through [thin spline] interpolation of average monthly climate data from weather stations on a 30 arc-second (or 1 km²) resolution grid" (Hijmans et al., 2005). Bioclimatic variables used in this study were derived from the monthly values for a particular region. The 20th bioclimatic variable, sum of active temperatures >10°C, as well as vector maps on hydrology and roads, a digital elevation model (DEM), and land-cover and ecoregion data were provided by I. Kruhlov from the Geography Department of the University of Lviv, with the permission of T. Kuemmerle and P. Hostert (Hostert et al., 2008; Kruhlov 2008; Kuemmerle et al., 2009). Layers relevant to the ecology of the NIPS, proximity to water and to settlements and roads, were derived from these maps using the *simple (Euclidean) distance* function in ArcMap 10. Slope was derived from the DEM.

Initial models were run with all or many of the variables and consistently demonstrated in both Maxent that choosing fewer relevant bioclimatic variables instead of the 20 available ones and particularly including slope and distance to water and human structures as variables significantly improved the performance of the models. In general, environmental variables with a Pearson's correlation coefficient r > 0.85 and that contributed little to model

fitting were not included into the models. The final environmental variables are thus: minimum temperature of coldest month (*mintcold*), maximum temperature of warmest month (*maxtwarm*), sum of active temperatures > 10° C (*sat*), proximity to water (*s_dist_water*), proximity to settlements and roads (*s_dist_sett_r*), and slope (*slope*) (Table 1).

The DEM held the finest resolution $(30 \times 30 \text{ m})$. Therefore, to fit the resolution of slope, the climatic variable were resampled to a resolution of 30 m^2 using the *cubic resampling* function in ArcMap 10. Similarly, the sum of active temperatures was interpreted (by contour interpolation) from the ecoregion map at a resolution of 30 m^2 . Lastly, hydrology, infrastructure, and settlement maps were rasterized to the same resolution. This yields a 9460 x 7380 grid, with 23,357,345 pixels containing values for all variables. All layers are projected onto the UTM grid, zone 34 with WGS84 datum.

		-							
	Table	1: Description	of predictor	variables	used for	distribution	modeling	of NIPS	
	(non-native invasive plant species).								
1									

Variable	Abbreviation	Measured	Original	Description
		in	geometric	
			accuracy/	
			resolution	
Minimum	mintcold	°C x10	1 km	Invasive species tolerate a
temperature			(resampled to	wide range of environmental
of coldest			30 m)	conditions but are sensitive to
month				extremes; periods of extreme
				frost diminish survival of
				these generalists (Ibanez et
Maximum	movtryown	°C x10	1 km	al., 2009). The NIPS do not tolerate
temperature	maxtwarm	C XIU	(resampled to	excessive xerothermic (dry
of warmest			30 m)	and hot) conditions (Ibanez et
month			50 11)	al., 2009).
Sum of	sat	°C	1:100,000	Sat approximates the length
active		-	ecoregion	of the growing season, and
temperature			map	species are sensitive to short
$s > 10^{\circ}C$			(rasterized to	seasons at upper altitudes
			30 m)	(Pearson et al., 2002).
Proximity to	s_dist_water	m	1:200,000	All species become
water			hydro map	established predominantly
			(rasterized to	along river corridors; water
			30 m)	plays a vital role for the soil
				moisture and water balance
				of the species and provides
				the most important vehicle of
				long-distance dispersal and
				accessibility of suitable
				habitat (Evangelista et al.,
				1 CICISOII 2000).
				2008; Herborg et al., 2007; Peterson 2006).

Proximity to settlements and roads	s_dist_sett_r	m	1:200,000 roads/settl. map (rasterized to	Human settlements and roads provide a measure of disturbance that can be beneficial to the spread of the
			30 m)	invasive species, provide corridors to suitable habitat, and approximate propagule pressure (Dullinger et al., 2009; Ibanez et al., 2009; Thuiller et al., 2006).
Slope	slope	degrees	30 m	The geographical distribution of all species is limited by steep slopes (to different degrees dependent on species); most species are confined to flat river valleys; slope also determines the distribution of anthropogenic structures (Evangelista et al., 2008).

Modeling approaches

We have used two types of species distribution modelling software packages, Maxent and BIOMOD to get a high prediction level for species distribution.

<u>Maximum entropy – Maxent</u>: Maxent modelling is a general-purpose machine learning method for making inferences from incomplete information (Phillips et al., 2006; Franklin 2009). The application has specifically been developed for presence-only data because it does not make assumptions about absences. Maxent estimates two probability distributions, a probability distribution of predictor variables over presence locations and probability distribution of predictor variables across the study area, and estimates the values for the response variable (suitability of an area for the establishment of NIPS) by finding the most uniform distribution of suitable areas given the constraint "that the expected value of each environmental predictor variable under this estimated distribution matches its empirical average (average values for the set occurrence data)"(Hernandez et al., 2006). Maxent has been shown to outperform other presence-only modelling methods (Phillips et al., 2006; Elith et al., 2011; Dudik et al., 2007).

Each of the nine species/taxa is individually modelled with Maxent. For each species, 80% of the records are used for model fitting and 20% for testing. Because the performance of the models is influenced by the particular partitioning step the software assigns to the data, this effect is minimized by the 5k cross-validation. This method divides the occurrence data into five equal-sized folds, and models are created leaving out each fold in turn. The left-out fold is used for evaluation. A final run is made for each species using all the presence records for model fitting in order to derive the most robust classification for visual interpretation (Hernandez et al., 2006). In order to minimize the dependence of model results on a particular sample of background points, all modelling is done twice, each time choosing a different random seed of background points.

<u>Biodiversity Modelling – BIOMOD</u>: BIOMOD models habitat suitability using nine common techniques in species distribution modeling: Generalized Linear Models (GLM), Generalized Additive Models (GAM), Multivariate Adaptive Regression Splines (MARS), Classification and Regression Tree Analysis (CTA), mixture discriminant analysis (FDA), Artificial Neural Networks (ANN), Generalized Boosted Models (GBM), Random Forests (RF), and a Rectilinear Envelope (SRE) (Thuiller 2003; Thuiller et al., 2009b). All techniques can be characterized as either statistical or machine-learning, although the debate on the exact definition of the methods is ongoing (Franklin 2009). The former includes GLM, GAM, FDA, and ANN, and modelling is based on a predefined relationship between predictor and response variables. The latter includes CTA, MARS, GBM, RF, and SRE, and modelling requires algorithms to "learn" the response function directly from the species data that is analyzed without assuming a certain distribution (Franklin 2009; Hastie et al., 2009). The greatest advantage of BIOMOD is the ability to model the distribution of species using several methods and thus compare the results of the various techniques.

Unlike Maxent, which does not explicitly regard the background as pseudo absences but rather as potential habitat, the algorithms in BIOMOD are discriminative and rely on binary presence/absence data, and pseudo absences must thus be drawn from the background. This is accomplished with the *NbRepPA* function, which is calibrated to extract 10,000 random background points at a minimum distance of 3 km from each presence location (Thuiller et al., 2009a). The procedure is repeated two times to minimize the dependence of the set of pseudo absences on one particular extraction.

Similar to Maxent, BIOMOD is able to split the distribution data into several groups, leave one group out of model fitting each turn, and cross-validate fitted models with the left-out group. In order to compare the results between models within the BIOMOD framework and between BIOMOD and Maxent, a 5k cross-validation is performed (Thuiller et al., 2009b). Just like in Maxent, a final run is made for each species/taxonomic complex using all the presence records for model fitting to derive the most robust classification for visual interpretation.

Distribution of suitable habitat in protected areas

In order to quantify the impact of invasion in protected areas (in terms of area potentially occupied), predictions for current distributions and future projections calibrated on all presence points are transformed into binary suitable (= 1) unsuitable (= 0) values using an optimized threshold based on the ROC curve which maximizes the percentage of correctly predicted presences and background/pseudo absence points. Areas that are suitable for one or more species within protected areas and ecological networks can then be quantified.

RESULTS AND DISCUSSIONS

Although the distribution of the invasive organisms is not confined to the political borders that separate the Ukrainian area of the Carpathians, the choice of the study area has practical as well as ecological applicability. From the practical point of view, the scope of this study, the lack of data on the predictor and response variables for the entire Carpathians (including upper Tysa basin), and the objective to provide relevant information for regional and local authorities justify the focus on the region. From the ecological point of view, the mountain region present topographic gradients of values of the predictor variables that limit the distribution range of the invasive plants (Guisan and Thuiller 2005). That is, outside the UA Carpathians (including outside delineated upper Tysa basin), excessive summer heat and soil moisture deficit limit the distribution of most of the NIPS, while within the mountains, the shortening of the growing season and cold temperatures at higher elevations do the same.

Comparisons between studied invasive species are best accomplished by overlaying the binary predictions for each species as determined by an optimized threshold. This is because the relative suitability indices vary by species and algorithm in terms of the optimized threshold. For a given species and algorithm, all optimized thresholds are given in the table 2.

Table 2: Optimized thresholds for binary predictions of invasive plant distributions within the Ukrainian Carpathians (included upper Tysa basin); suitable = above the threshold; thresholds based on the final models (calibrated on all presence points) in Maxent and BIOMOD best model algorithms.

Species	Threshold Maxent	Threshold BIOMOD
Acer negundo	0.162	0.644
Ambrosia artemisiifolia	0.063	0.55
Echinocystis lobata	0.124	0.597
Helianthus tuberosus	0.111	0.62
Heracleum sosnowskyi	0.189	0.63
Impatiens glandulifera	0.121	0.62
Reynoutria spp. (R. japonica and R. x bohemica)	0.174	0.577
Robinia pseudoacacia	0.156	0.585
Solidago spp. (S. canadensis and S. gigantea)	0.162	0.628

As Figure 1 demonstrates, Maxent generally predicts a larger area to be suitable than BIOMOD, in particular for *Heracleum sosnowskyi* and *Robinia pseudoacacia*. The two exceptions are *Acer negundo* and *Solidago* spp. Here, BIOMOD algorithms predict a slightly greater proportion of the study area to be suitable. In general, all received models have a high predictive performance.

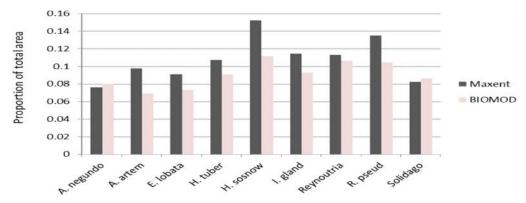


Figure 1: Proportion of total area within the Ukrainian Carpathians (including upper Tysa) predicted as suitable for establishment of invasive species with Maxent and BIOMOD models.

In the figure 2, depicting averages of species presence (9 NIPS/pixel) and of predictor variables (maxtwarm, s_dist_sett_r, slope) within biogeographic regions (Kruhlov, 2008) found in the UA Carpathians, demonstrates the correlation between the aggregation of suitable habitats for all 9 species/taxa modelled and the presence of suitable climatic regimes, high density of anthropogenic structures, and flat slopes in the regions of the upper Tysa basin, like Upper Tysa Depression, Cirokha-Rika Low Mountains and Vyhorlat-Hutyn Volcanic Ridge.

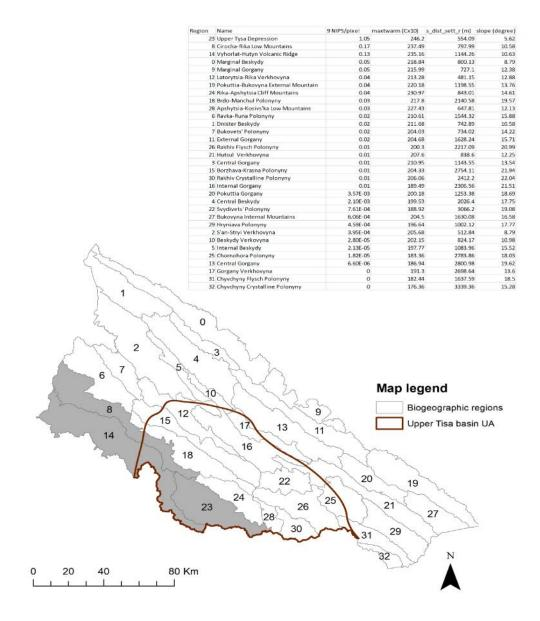


Figure 2: Biogeographic regions within the Ukrainian Carpathians and table (sorted descending based on 9 NIPS/pixel) showing correlation between mean values of maximum temperature of the warmest month (maxtwarm), distance to settlements and roads (s_dist_sett_r), and slope and average number of all 9 study species/taxa (NIPS) per pixel within each region. Regions colored in grey represent the three most invaded regions (highest proportion of 9 NIPS/pixel).

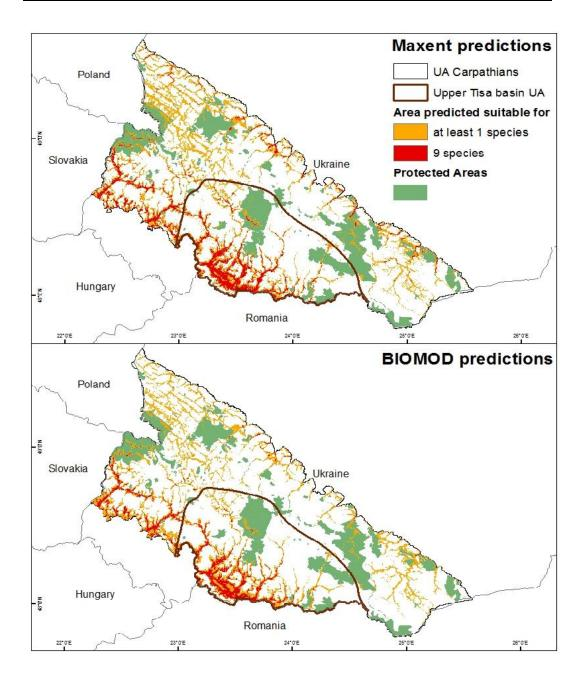


Figure 3: The range of potential impact of non-native invasive plants on biodiversity in the Ukrainian Carpathians (delineated Upper Tysa basin) under current environmental conditions; spatial distribution of suitable habitats for establishment of one or nine invasive plants/taxa within the region and within protected areas as determined by Maxent and BIOMOD algorithms.

Regardless of algorithm, virtually almost all of linear habitats (riparian habitats and major roads) at lower elevations of upper Tysa basin area (up to approximately 400 m) and also for some territories with such habitats (up to 750 m) are currently at risk to become invaded by several aggressive NIPS. In addition, the presence of species in many habitats predicted as suitable means that further spread of the NIPS is imminent if current trends continue. The potential distributions of the eleven NIPS for the study area are identified as highly aggressive. Meanwhile, the results of this study illustrate that the NIPS have the potential to spread far into the mountain range (Fig. 3).

For all NIPS, this migration occurs primarily along rivers and roads and emphasizes the importance of these linear habitats for the spread of invasive species. In areas that are highly suitable for invasion today, future projections suggest a lateral spread of species away from major linear habitats and along small waterways.

The figure 3 demonstrates also the threats protected areas face by the highly adaptive and aggressive NIPS. The Synevyr National Nature Park, edges of the Carpathian Biosphere Reserve and number of small scaled reserves located along rivers need a special conservation management against distribution of invasive species for the area of the upper Tysa basin.

Given the negative impacts the NIPS presented in this study have on biodiversity, the impact of potential invasion of species-rich, protected landscapes is a major concern. Protected areas are landscapes designated and managed with the specific aim to protect biodiversity within them. Therefore, analyses of potential introduction of NIPS into protected areas must be incorporated into strategies or management plans to protect biodiversity. In cooperation, ecologists, conservation biologists, and natural-resource managers can determine the likelihood of invasion based on the modelling results, which species are most likely to invade an area, and where these species are likely to come from. A clear understanding of the Maxent algorithm, comparisons of the contributions of different predictor variables, and expert knowledge on the ecology of the species can be used to prioritize monitoring in order to achieve successful prevention and early detection and quick response to invasion for selected areas if appropriate and possible. In general, given the dispersal success of the studied invasive species, invasion of protected areas is likely if current trends continue and complete eradication of species is highly unrealistic. Therefore, conservation planning must be changed to include the presence and management of invasive species in protected areas and ecological networks (for most of cases) based on current economic and management situation, which is different to current views.

ACKNOWLEDGEMENTS

We thank Mr. I. Kruhlov, Mr. T. Kuemmerle and Mr. P. Hostert for allowing us to use their grid and vector maps on the Ukrainian Carpathians. Furthermore, we are grateful for the advice we received from Mr. I. Kruhlov, Mr. Y. Andreychuk and Mr. T. Yamelynets on how to properly manipulate these datasets to get the GIS layers required for this study and for the expert opinion on species distribution modeling we received from Mr. T. Kuemmerle.

REFERENCES

- 1. Alien Plant Ranking System (APRS) Implementation Team, 2000 Alien Plants Ranking System Version 5.1. Northern Prairie Wildlife Research Center: Maryland, USA. Retrieved April 22, 2011 from http://www.npwrc.usgs.gov/resource/literatr/aprs/index.htm.
- 2. Austin M. P., 2002 Spatial predictions of species distribution: an interface between ecological theory and statistical modelling. Ecological Modelling 157, 101-118.
- 3. Brandes D. and Nitzsche J., 2006 Biology, introduction, dispersal, and distribution of common ragweed (Ambrosia artemisiifolia L.) with special regard to Germany.Nachrichtenblatt Deutscher Pflanzenschutzdienst 58(11), 286-291.

- 4. Broennimann O., Treier U.A., Mueller-Schaerer H., Thuiller W., Peterson A. T, and Guisan A., 2007 Climatic niche shift during biological invasion. Ecology Letters 10, 701-709.
- 5. Chornesky E. A. and Randall J. M., 2003 The threat of invasive alien species to biological diversity. Annals of the Missouri Botanical Garden 90(1), 67-76.
- 6. Drake B. G., Gonzalez-Meler M. A., Long S. P., 1997 . More efficient plants: a consequence of rising atmospheric CO2? Annu Rev Plant Physiol Plant Mol Biol 48, 609–639.
- Dudik M., Phillips S. J. and Schapire R. E., 2007 Maximum entropy density estimation with generalized regularization and an application to species distribution modeling. Journal of Machine Learning Research 8, 1217-1260.
- Dukes J. S., 2000 Will increasing atmospheric CO₂concentration affect the success of invasive species? In Invasive Species in a Changing World. Ed Mooney, H.R. and Hobbs, R.J. Island Press: Washington, USA, Chapter 5.
- 9. Dukes J. S. and Mooney H. A., 1999 Does global change increase the success of biological invaders? Trends in Ecology 14, 135-139.
- 10. Dullinger S., Kleinbauer I., Peterseil J., Smolik M. and Essel M., 2009 Niche based distribution modelling of an invasive alien plant: effects of population status, propagule pressure and invasion history. Biological Invasions 11, 2401-2414.
- 11. Elbakidze M. and Angelstam P., 2007 Implementing sustainable forest management in Ukraine's Carpathian Mountains: the role of traditional village systems. Forest Ecology and Management 249, 28-38.
- 12. Elith J., Phillips S. J., Hastie T., Dudik M., Chee Y. E. and Yates C. J., 2011 A statistical explanation of MaxEnt for ecologists. Diversity and Distributions 17, 43-57.
- Evangelista P. H., Sunil K., Stohlgren T. J., Jarnevich C. S., Crall L. W., Norman J. B. and Barnett D. T., 2008 – Modelling invasion for a habitat generalist and a specialist plant species. Diversity and Distribution 14, 808-817.
- Franklin J., 2009 Mapping Species Distributions: Spatial Inference and Prediction. Cambridge University Press: Cambridge.
- Guisan A. and Thuiller W., 2005 Predicting species distribution: offering more than simple habitat models. Ecology Letters 8, 993-1009.
- Hamar J. and Sarkany-Kiss A. (eds.), 1999 The Upper Tisa Valley: Preparatory Proposal for Ramsar Site Designation and an Ecological Background Hungarian, Slovakian and Ukrainian Co-operation.- Tisza Club and Liga Pro Europe. TISCIA monograph series. Szeged. 502 p.
- 17. Hastie T., Tibshirani R. and Friedman J., 2009 The Elements of Statistical Learning: Data Mining, Inference, Prediction. Springer: New York, USA.
- 18. Herborg L. M., Jerde C. L., Lodge D. M., Ruiz G. M., MacIsaac H. J., 2007 Predicting invasion risk using measures of introduction effort and environmental niche models. Ecological Applications 17(3), 663-674.
- Hernandez P. A., Graham C. H., Master L. L. and Albert D. L., 2006 The effect of sample size and species characteristics on performance of different species distribution modeling methods. Ecography 29, 773-785.
- 20. Hijmans R. J. and Graham C. H., 2006 The ability of climate envelope models to predict the effect of climate change on species distribution. Global Change Biology 12, 2272-2281.
- Hijmans R. J., Cameron S. E., Parra J.L., Jones P.G. and Jarvis A., 2005 Very high resolution interpolated climate surfaces for global land areas. International Journal of Climatology 25: 1965-1978.
- 22. Hostert P., Chaskovsky O., Knorn J. and Kuemmerle T., 2008 Ukrainian Carpathians Land Cover Map. Geomatics Lab at Humboldt Universitaet zu Berlin: Berlin, Germany.
- Hulme P. E., Roy D. B., Cunha T., Larsson T.-B., 2009 A pan-European inventory of alien species: rationale, implementations and implications of managing biological invasions. In Handbook of Alien Species in Europe (Delivering Alien Invasive Species Inventories for Europe [DAISIE], ed.). Springer: Heidelberg, Germany, pp. 1-14.

- 24. Ibanez I., Silander J. A., Wilson A. M., La Fleur N., Tanaka N. and Tsuyama I., 2009 Multivariate forecasts of potential distributions of invasive plant species. Ecological Applications 19(2), 359-375.
- 25. Keeton W. S. and Crow S. M., 2009 Sustainable forest management alternatives for the Carpathian mountain region: providing a broad array of ecosystem services, 109-126. In Soloviy, I. and Keeton, W.S. (eds.). Ecological Economics and Sustainable Forest Management: Developing a Trans-disciplinary Approach for the Carpathian Mountains. Ukrainian National Forestry University Press: Lviv, Ukraine.
- 26. Kruhlov I., 2008 Delimitation, metrization and classification of morphogenic ecoregions for the Ukrainian Carpathians.Ukrainian Geographical Journal 3, 59-68. (in Ukrainian)
- Kuemmerle T., Chaskovsky O., Knorn J., Radeloff V. C., Kruhlov I., Keeton W. S. and Hostert, P., 2009 – Forest cover change and illegal logging in the Ukrainian Carpathians in the transition period from 1988 to 2007. Remote Sensing of Environment 113, 1194-1207.
- Nagel J. M., Huxman T. E., Griffin K. L. and Smith S. D., 2004 CO2 enrichment reduces the energetic cost of biomass construction in an invasive desert grass. Ecology 85, 100-106.
- 29. Nazarov N., Cook H. F. and Woodgate G., 2001 Environmental issues in the post-communist Ukraine. Journal of Environmental Management 63, 71-86.
- 30. Pearson R. G., Dawson T. P., Berry P. M. and Harrison P. A., 2002 SPECIES: a spatial evaluation of climate impact on the envelope of species. Ecological Modelling 154, 289-300.
- 31. Peterson A. T., 2006 Uses and requirements of ecological niche models and related distributional models.Biodiversity Informatics 3, 59-72.
- 32. Petit R. J., Bialozyt R., Garnier-Géré P. and Hampe A. 2004 Ecology and genetics of tree invasions. Forest Ecology and Management 197(1-3), 117-137.
- Phillips S. J., 2010 A Brief Tutorial on Maxent. AT&T Labs-Research: Princeton University, USA. Retrieved January 15, 2011 from http://www.cs.princeton.edu/~schapire/maxent/.
- Phillips S. J., Anderson R. P. and Schapire R. E., 2006 Maximum entropy modeling of species geographic distributions. Ecological Modelling 190, 231–259.
- Protopopova V. V., Shevera M. V. and Mosyakin S. V., 2006 Deliberate and unintentional introduction of invasive weeds: a case study of the alien flora of Ukraine. Euphytica 148, 17-33.
- 36. Prots B. H., 2011 Invasive plant species in the Transcarpathia: ecology, diffusion, and environmental effects. Monograph (not published). [In Ukrainian].
- 37. Sakai A. K, Allendorf F. W., Holt J. S. and Lodge D. M., 2001 The population biology of invasive species. Annual Review Ecological Systems 32, 305-332.
- Tasienkevych L. O., 2008 Natural Flora of the Carpathians: Checklist of Vascular Plants. State Museum Lviv: Lviv, Ukraine, pp. 308. (in Ukrainian)
- Thuiller W., 2003 BIOMOD optimizing predictions of species distributions and projecting potential future shifts under global climate change. Global Change Biology 9, 1353-1362.
- 40. Thuiller W., Lafourcade B. and Araujo M. B. (2009a). ModOperating Manual for BIOMOD. Université Joseph Fourier Laboratoire d'Ecologie Alpine: Grenoble, France.
- 41. Thuiller W., Lafourcade B., Engler R. and Araujo M. B., 2009b BIOMOD a platform for ensemble forecasting of species distributions. Ecography 32, 369-373.
- 42. Thuiller W., Richardson D. M. and Midgley G. F., 2007 Will climate change promote alien plant invasions? Ecological Studies 193, 198-211.
- 43. Thuiller W., Richardson D. M., Rouget M., Proches S. and Wilson J. R. U., 2006 Interactions between environment, species traits, and human uses describe patterns of plant invasion. Ecology 87(7), 1755-1769.
- 44. Wesolowski T., 2005 Virtual conservation: how the European Union is turning a blind eye to its vanishing primeval forests. Conservation Biology19, 1349-1358.
- 45. WWF [World Wildlife Fund] Norway and Danube-Carpathian Programme. January 2007 Protection and Sustainable Use of Natural Resources in the Ukraine Carpathians.Retrieved January 13, 2011

TENDENCIES OF *RHODODENDRON MYRTIFOLIUM* SCHOTT ET KOTSCHY COMMUNITY DINAMICS IN THE UKRAINEAN CARPATHIAN ALPINE AREAS

Mykola VOLOSHCHUK *

* Carpathian Biosphere Reserve, Botany Laboratory, Krasne Pleso St. 77, Rakhiv, Ukraine, UA-90600, voloshchuk-mykola@rambler.ru

KEYWORDS: *Rhododendron myrtifolium*, distribution range, human impact, community dynamics.

ABSTRACT

The paper provides information about the dynamic pattern of a *Rhododendron myrtifolium* community in the Ukranian Carpathians. A field survey and subsequent literature review focused on the impacts of grass burning, grazing intensity and recreational activities on the spatial and temporal distribution of this species. The main anthropogenic factors with a substantial impact on the dynamic of this species were identified as being the excessive grazing and burning. However, at the lower limit of the species' distribution in the subalpine zone (1350-1650 m a.s.l.) we can see the process of woodland succession and the raising of the upper forest line as a result of decline in farming activities. This fact causes the reduction of *Rhododendron myrtifolium* Myrtifolium thickets, which reduces the scope of this species' vertical distribution range in the Ukrainian Carpathians. The greatest current threat for *Rhododendron myrtifolium* was identified as that posed by increasing recreation pressure.

RÉSUMÉ: Tendances dans la dynamique des communautés de *Rhododendron myrtifolium* Schott et Kotschy dans la région des Carpates ukrainiens.

L'article offre des informations sur les schémas de la dynamique des communautés de *Rhododendron myrtifolium* dans les Carpates ukrainiens. Une étude de terrain et la littérature subséquente se sont concentrées sur l'impacte des brûlis, l'intensité du pâturage et des activités récréatives sur la distribution spatiale et temporelle de l'espèce. Les principaux facteurs anthropogéniques ayant un impacte substantiel sur la dynamique de l'espèce investiguée ont été le pâturage excessif ainsi que les brûlis. Néanmoins, à la limite inferieure de distribution de l'espèce dans l'étage sous alpin (1350-1650 m au dessus de la mer) on peut observer le processus de succession et la montée de la limite supérieure de la foret comme résultat du déclin des activités agricoles. Ceci mène à la réduction des fourrés de *Rhododendron myrtifolium* ce qui entraine la réduction de la limite superieure de distribution de l'espèce dans les Carpates ukrainiens. A présent, la plus grande menace pour *Rhododendron myrtifolium* a été identifiée comme la pression récréative.

REZUMAT: Tendin ele de dinamic a comunit ilor de *Rhododendron myrtifolium* Schott et Kotschy din trei regiuni alpine din carpa ii Ucraineni.

Articolul ofer informații cu privire la modelele dinamici comunit ții de *Rhododendron myrtifolium* din Carpații ucrainieni. Un studiu de teren și bibliografia subsecvent s-a concentrat pe impactul incendierii vegetației ierboase, al p șunatului intensiv

și al activit ților recreaționale asupra distribuției spațio-temporale a acestei specii. Principalii factori antropogeni cu impact substanțial asupra dinamicii acestei specii au fost identificați a fi p șunatul excesiv și incendierea vegetației. Dar cu toate acestea, la limita inferioar a arealului speciei în zona subalpin (1350-1650 m de la nivelul m rii) putem vedea procesul succesiunii forestiere și urcarea lizierei p durii ca rezultat al declinului activit ților agricole. Acest fapt duce la reducerea desișurilor de *Rhododendron myrtifolium* care reduce perspectiva distribuției verticale a acestei specii în Carpații ucrainieni. S-a concluzionat c cea mai mare amenințare prezent pentru *Rhododendron myrtifolium* este cea a presiunii recreaționale în creștere.

INTRODUCTION

The alpine vegetation of the Ukrainian Carpathians has suffered changes in the last few centuries as a result of intensive anthropogenic impact. Because of the local economic activity the areas of pristine plant associations decreased substantially [7,8]. Anthropogenic factors affected negatively, in particular, sprawling bush thickets of rare Rhododendron myrtifolium Schott et Kotschyi. This sub-endemic species grows in the Eastern and Southern Carpathians and partly on the Balkan Mountains [7.14]. Rh. myrtifolium listed in both editions of "Red Book of Ukraine" [2.6], and plant communities that form this type are included in the "Green Book of the USSR" [3] and the "Green Book of Ukraine" [4]. Rhododendron thickets are also registered as endangered habitats that require introduction of special measures for their protection, approved by the Standing Committee of the Berne Convention December 6, 1996 [15].

In the Ukrainian Carpathians main areas of Rh. myrtifolium distribution are mainly associated to the Marmarosh massif within the altitudes 1350-2050 m asl. On the Svydovets, Gorgany and Chyvchyny-Hrynyava mountains such localities are found sporadically and occupy small areas. During the last few centuries of intensive anthropogenic impact solid thickets of Rh. myrtifolium broke up into separate isolated fragments and remain mostly on steep slopes, rocky cliffs and scree [8].

The main economic use of natural resources is of traditional highland Polonyny management (grazing, felling, burning), recreational activities and others.

Grazing is one of ancient forms of land use, and it is one of the most significant factors of influence and anthropogenic stress on natural systems. For hundreds of years significant areas of pristine shrub communities have been destroyed, and replaced by secondary meadow communities have appeared, that currently occupy significant areas of alpine zone in the Ukrainian Carpathians [7]. Along with other species, communities of Rh. Myrtifolium suffer from burning and logging. For example, the largest segments of Rh. myrtifolium areas collapsed almost completely due to intensive grazing and recreation activity – slopes between peaks P'yetros and Pip Ivan of Chornohora [8]. There also has been a large population concentrated on the Svydovets in former times, but now only islands on the northern slope Blyznytsia Mt. (Polish Steryshora) survived. According to data from scientific literature, the Borzhavsky meadow population of Rh. myrtifolium has disappeared completely [14]. In the Maramorosh massif there are continuous thickets of Rh. Myrtifolium, which are preserved here quite well on the slopes of Pip Ivan.

MATERIAL AND METHODS

The survey was conducted in 2001-2010 period, to study the dynamics of communities with the participation of Rh. myrtifolium on sotes with different anthropogenic impact (fire, grazing, recreation and in localities with the suspended human impact). There was established

a network of permanent plots, where direct and indirect methods of study were applied to trace changes in vegetation cover (E. Aleksandrova, 1). On the basis of detailed geobotanical descriptions a list of plant species was compiled; the quantitative inventary defined the percentage according to the methodical instructions (V.M. Ponyatkovska, 9). The names of all plants are given according to SK Cherepanov guidelines [13], names of associations are given according to the dominant classification [10]. Vegetation dynamics was observed based on changes in coverage by biomorphological groups: tree-shrubs, meadows and moss-lichen.

Investigation of changes after fires which had occurred in areas occupied with Rh. myrtifolium were conducted using the same methods as in normal geobotanical studies [9]. Identification of vegetation cover was carried out before the fire took place using the method of plant residues and "scars" - boundaries, fire power and coverage of Rh. Myrtifolium by the solid or damaged shoots of live trees and shrub species on the methods according to V.D. Alexandrov [1]. To define an exact age of the burnt territories we used archival materials of CBR and also conducted interviews with rangers of the reserve.

Quantitative influence of grazing intensity on a specific area with Rh. myrtifolium was determined according to literature instructions by Yo. Tsarik, et al. [11], in which the density and number of animals on pasture was divided into three categories: a) no grazing, b) low or moderate grazing (defined in the study period from 0,5 to 1,0 livestock per 1 ha; 3.5 sheep per 1 ha) c) intensive grazing (over 2 cows per 1 ha, over 10 sheep per 1 ha). That distinction was valid for all plots throughout the period of study.

To study the impact of recreation on the changes in vegetation communities with the participation of the studied species a special profile was established near the main tourist route to Hoverla from the south-western side by the method of direct observation by V.D. Aleksandrova [1].

RESULTS AND DISCUSSIONS

K.A. Malynovskyi singled out the *Rhodoreta kotschyi* formation with three associations within: *Rhodoretum vacciniosum, Rh. herboso-cetrariosum Rh. sphagnosum.* Analyzing these communities according to the floristic classification, K.A. Malynovskyi and V.V. Krichalushiy [8] refer the *Rh. myrtifolium* communities to *Loiseleurio-Vaccinietea* Eggler 1952 ex Schubert 1960 class, *Rhododendro-Vaccinietalia* Br.-Bl. in Br.-Bl. et Jenny 1926 order, *Rhododendro-Vaccinion* Br.-Bl. 1926 union, and the association of *Rhododendretum myrtifolii* (Puscaru et al. 1956) Kricsfalusy et Malynovski 2002.

According to the descriptions conducted in the Ukrainian Carpathian Alpine areas of associations within the *Rhododendreta myrtifolii* formation according to the dominant classification [10] and 10 associations: I. Group of shrub-motley rhododendron associations, which includes three associations: 1. Rhododendretum (myrtifolii) vacciniosum (myrtilli); 2. Rh. vacciniosum (uliginosi); 3. Rh. purum; II. Group of motley-grass rhododendron associations, which include five associations: 4. Rh. calamagrostidosum (villosae), 5. Rh. caricosum (curvulae), 6. Rh. festucosum (pictae), 7. Rh. juncosum (trifidi), 8. Rh. sesleriosum (heufleriana). III. Group of oligotrophic moss-lichen rhododendron associations: 9. Rh. cetrariosum (islandicae), 10. Rh. sphagnosum.

On its lower range *Rh. myrtifolium* participates in shrub communities. We single out the following associations: 11. *Pinetum (mugi) rhododendroso (myrtifolii)-vacciniosum (myrtilli)*, 12. *Duschekietum (viridi) rhododendroso (myrtifolii)- calamagrostidosum (villosa)*, 13. *Juniperetum (sibirica) rhododendroso (myrtifolii)- deschampsiosum (caespitosae)*. In some places adjacent to the upper forest line we described the association: 14. *Piceetum (abietis)*

juniperoso (sibiricae) – rhododendrosum. On its upper range in the alpine zone Rh. myrtifolium participates in rare shrub communities; the following associations are described: 15. Salicetum (herbacea) rhododendroso festucosum (supini); 16. Salicetum (retusae) caricosum (sempervirentis); 17. Loiseleurietum (procumbentis) rhododendroso juncosum (trifidi); 18. Empetretum (nigri) rhododendroso cetrariosun (islandicae).

There are 212 localities with vascular plants within the communities described above: 6 species listed to the European Red Lis: *Astragalus krajinae* Domin, *Heracleum carpaticum* Porcius., *Ranunculus malinovskii* R.Jelen. et Derv, *Pulmonaria filarskiana* Javorka, *Primula poloninensis* (Domin) and Fed, *Silene dubia* Herbich.; 3 species under the Bern Convention: *Narcissuc angustifolius* Curt., *Campanula abietina* Griseb. et Schenk., *Poa deylii* Chrtek et Jiras.; 2 species listed to the IUCN lists: *Ptarmica tenuifolia* (Schur) Schur, *Heracleum carpaticum* Porc. Apart for that, communities with participation of *Rh. myrtifolium* create appropriate conditions for a number of rare, endemic and relict plant species.

In the dynamics of groups involving Rh. myrtifolium are two opposing processes: digression as a result of anthropogenic factors (fires, over-grazing, intensive recreational pressure), climate change at the lower limits of distribution - 1350-1600 masl (shrubs succession, raise of woodland belt and the upper forest line) and demutation because of the direct human impact within the upper subalpine and alpine zones - 1650-2050 masl. We join the opinion of most authors [5, 7, 8, 12], who studied the dynamics of high-mountain vegetation in the Ukrainian Carpathians that under the influence of climatic changes in the Ukrainian Carpathians there is a trend of increasing vegetation zones, and centuries of anthropogenic influence has led to deep digressive transformation of indigenous vegetation of alpine zone.

Anthropogenic changes occur as a result of human activities, such as burning and grazing as a result of traditional poloninsky economy and trampling from heavy recreational pressure.

Impact of fire. Changes appeared within communities with of *Rh. mvrtifolium* after fires on four plots which have undergone fire effect in different years: Kostan-Gropa alpine meadow (Pip-Ivan of Maramure Mt.), alpine meadows Servlivka and Holovcheska (Petros Mt.) and Baltsatul meadow (Pip Ivan of Chornohora). Analyzing the data of the research, we note that fires negatively affect rhododendron thickets and lead to their digression. Natural succession on alpine meadows depends on the intensity of fire and slope steepness. After continuous intense fire there occurs a complete change in vegetation. In some places recovery of Rh. myrtifolium thickets is not observed, and their places are occupied by groups dominated by Calamagrostis arundinacea (L.) Roth., S. villosa (Chaix.) JF Gmel., Agrostis tenuis Sibth., Deschampsia caespitosa (L.) Beauv., Lerchenfeldia flexuosa (L.) Schur. With a weak fire intensity when only the upper part of shoots is damaged, Rh. myrtifolium and shrubs Vaccinium myrtillus L., V. ulliginosum L., Rhodococcum vitis-idea (L.) Avror., Empetrum nigrum L. et al., reach partial recovery. Fire in some places encourages pioneer-plants such as Chamerion angustifolium (L.) Scop. Destruction of herb-shrub cover on steep slopes causes soil erosion and increase the area of stony placers. Continuous periodic burning for few last centuries has led to the destruction of undergrowth of Rh. myrtifolium large areas.

Influence of grazing. Researches of communities involving Rh. myrtifolium influenced by grazing was held on the meadow Lysychyy, located on the northern slope of Mount Pip Ivan Marmaros. Depending on the nature of vegetation, microrelief features, nature, timing and movement of cattle we distinguish between several areas of moderate up to intensive grazing or no grazing. The quantitative impact of grazing (Yo. Tsarik et al., 11) on a specific area is conditionally divided into 3 categories: intensive, low or moderate grazing and no grazing. At this pasture there were laid 3 plots in places with different intensity grazing. In

the area of intense grazing the overall plant cover decreased from 92% to 90% of coverage of Rh. myrtifolium decreased from 9 to 7%, and the reduction also referred to other types of shrubs. Instead, we can trace an increased participation of meadow species. Reduction in coverage of Rh. myrtifolium depends on the load and increase in the density of livestock, species of domestic animals, seasons and duration of grazing. The area with little or moderate grazing are characterized by increase of vegetation cover from 92% to 94%. For Rh. myrtifolium there's observed a slight increase in coverage from 12 to 13%. There is also observed an expansion of shrub species. Among pastures there are more remote and difficult to access ones. In areas where grazing is stopped, there is observed an increase in vegetation cover from 96% to 100%. The increase of Rh. myrtifolium coverage constitutes from 15 to 17%. There is an increase in coverage of shrub species, however, there is a reduction in herbaceous species. According to this study, the increas of Rh. myrtifolium coverage is observed in areas where grazing moderate or stop altogether.

Influence of recreational activity. Burning and grazing is reduced within alpine areas of the Ukrainian Carpathians, but there is an increase in recreational pressure (trampling, bonfires, camping, tree cutting, littering, picking flowers etc.). According to our observations, Rh. myrtifolium is extremely vulnerable to trampling. Digression of plant communities with Rh. myrtifolium is observed in the most visited tourist sites – mountain tops section and piedmonts of the highest mountains, banks of mountain lakes and streams, and others. To study the dynamics of plant communities with the participation of this species, which occurs under intense recreational pressure, in 2001 there has been laid a profile (100x1 m) along the tourist trail on the south-western slope near the top of Hoverla Mountain. During the study period we can note polygon the reduction in the overall vegetation cover from 93 to 72%. Coverage of Rh. myrtifolium decreased from 20 to 15%. In plant communities we observe a decrease of Salix herbacea L., Carex sempervirens Vill., C. curvula All. et al. Also, there's a decrease in number of rare herbaceous species, in particular Pulsatilla scherfelii Skalicky, Rhodiola rosea L., Gentiana punctata L., Antennaria carpatica (Wahlenb.) Bluff. Et Fingerh., Huperzia selago (L.) Bernh. ex Mert., Anemone narcissiflora L. et al.

Impact of conservation. An indicator of rhododendron thickets' adaptation to quit of anthropogenic pressure is their ability to demutae. We conducted long observation of vegetation in the Carpathian Biosphere Reserve on the alpine meadows Bretskul and Tsybulnik (1700-2000 m asl) in the upper subalpine and alpine zones, where more than 10-15 years ago the anthropogenic impact had been suspended. It was found, that there was an increase in the number of Rh. Myrtifolium coverage and expansion of its distribution area. Thus, under the condition of minimal or complete absence of anthropogenic pressure on the secondary (derived) meadows there's observed a recovery in Rh. Myrtifolium communities within the upper subalpine and alpine zones.

Impact of climate change. Study of the climate change impact on communities involving Rh. myrtifolium within the lower limits of distribution were conducted on the southeastern slope of Bretskul (1500-1520 m asl) within the association of Pinetum (mugi) rhododendroso (myrtifolii)-vacciniosum (myrtilli), listed into the Green Book of Ukraine [4]. The described association is in the core zone of the Carpathian Biosphere Reserve, so no anthropogenic influence is possible. According to our observations show an increase in coverage of Pinus mugo and therefore reduce the coverage of Rh. myrtifolium. In some places within the lower limit of rhododendron thickets distribution there was observed a raise in the upper forest line and Picea abies (L.) Karst. succession, which is also a consequence of the

climate change. Modern climatic changes lead to Rh. myrtifolium communities digression within the lower range of distribution.

CONCLUSIONS

The digression of the communities with participation of *Rh. myrtifolium* occurs as a result of an intensive anthropogenic pressure (fires, over-grazing, and intensive recreation). There's a raise in the upper forest line and woodland caused by the global climate change, which in its turn leads to digression of *Rh. myrtifolium* in its lower range. Secondary meadows undergo succession of *Rh. myrtifolium* phytocoenoses with shrubs after human pressure is stopped within the lower range of its distribution and also brings to their digression. The demutation occurs as a result of stopping the direct human impact within the upper subalpine and alpine zones. Impact of grazing and burning has grately reduced during recent years. The greatest threat today for communities with *Rh. myrtifolium* in the increase of recreational pressure.

REFERENCES

- Aleksandrova V.D. Studies on changes of vegetation cover // Field Geobotany. . L., Nauka, 1964. V. . – P. 300–447 (in Russian)
- Danylyk I.M. *Rhododendron myrtifolium* Schott. et Kotschy / Red Data Book of Ukraine. Plant Kingdom. – .: Globalconsulting Publisher, 2009. – P. 430 (in Ukrainian)
- Green Book of Ukrainian SSR: Rare, threatened and vulnerable / Editor Y.P. Sheliag-Sosonko. .: Naukova Dumka, 1987. – 216 p (in Russian).
- 4. Green Book of Ukraine: Rare, threatened and vulnerable / editor Y.P. Didukh .: Alterpress, 2009. 448 p (in Ukrainian).
- Kolischuk V.H. Dynamic tendencies of Carpathian vegetation communities in upper part of forest limit // Vegetation of highlands and problems of agricultural use. – Moscow-Leningrad: Nauka Publisher, 1966. – P. 164–172
- Komendar V. . *Rhododendron kotschyi* Simonk. // Red data Book of Ukraine. Plant Kingdom. .: Ukr. Encyclopaedia, 1996. – . 112 (in Ukrainian).
- 7. Malynovskyi K.A. Vegetation of highlands of the Ukrainian Carpathians. Kyiv: Naukova Dumka Publisher, 1980. 113–118 p (in Ukrainian).
- 8. Malynovskyi K.A., Kricsfalushiy V.V. Vegetation communities of highlands of the Ukrainian Carpathians. Uzhgorod, 2002. 244 p (in Ukrainian).
- 9. Poniatovskaya V.M. Studies on density and location of species in natural vegetation communities // Field Geobotany. . L., Nauka, 1964. V. . P. 209–299.
- Prodromus of vegetation of Ukraine / Sheliag-Sosonko Y.P., Didukh Y.P., Dubyna D.V. et al.; editor Malynovskyi K.A., AS USSR. Institute of Botany. Kiev: Naukova Dumka Publisher, 1991. 272 p. (in Russian).
- Tsaryk Y., Kuziarin O., Kyiak V., Tsaryk I. Impact of grazing on biodiversity of grassland ecosystems // Proceedings of Lviv National University, Vol. 31, series biological, 2002. – P. 100–110 (in Ukrainian).
- Tsaryk Y.V., Malynovskyi . . Monitoring of liquidation of pastoral systems under strict conservation management // Biodiversity of the Carpathian Biosphere Reserve. – .: Interecocentre, 1997. – P. 427–442 (in Ukrainian).
- 13. Cherepanov S.K. Vascular plants of Soviet Union. Nauka Publisher, 1981. 510 p.
- 14. Chopyk V.I. Highland flora of the Ukrainian Carpathians. .: Naukova Dumka Publisher, 1976. 270 p. (in Ukrainian).
- Convention on conservation of European Wildlife and Natural Habitats. Appendix 1 of May 1999: Strictly protected flora species. – Bern, 1999. – 18 p

HIGHLAND FORESTS OF THE CARPATHIAN BIOSPHERE RESERVE

Myroslav KABAL and Dmytro SUKHARYUK *

* Carpathian Biosphere Reserve, forestry laboratory 77, Krasne Pleso, str., Rakhiv, 90600, forestry@i.ua

KEYWORDS: Primeval forests, composition, distribution, preservation, beech, spruce, management.

ABSTRACT

The article highlights the condition and deals with the analysis of highland forests for the historical period. The article describes the results of the research of modern highland forests in four massifs of the Carpathian Biosphere Reserve (CBR). In particular, the data on species composition and distribution, as well as their area is provided. The distribution of natural forests and primeval forests according to the CBR massifs were shown. The preservation level of the upper forest limit of beech and spruce forests was shown. A systematic analysis of rare flora and fauna species was outlined. A management plan for the conservation of highland forest ecosystems and for regulatory measures for the restoration of disturbed biotopes was suggested.

ZUSAMMENFASSUNG: Die Bergwälder des Karpaten-Biosphärenreservats (Ukraine).

Der Artikel befasst sich mit Zustand und Analyse der Bergwälder in historischer Zeit. Es werden die Forschungsergebnisse der modernen Forstwirtschaft in Bergwäldern von vier Massiven des Karpaten-Biosphärenreservats der Ukraine vorgestellt. Insbesondere geht es dabei um die Zusammensetzung und Verteilung der Baumarten sowie ihr Areal. Vorgestellt wird auch die Verbreitung natürlicher Wälder sowie der Urwälder in den Bergmassiven des Karpaten-Biosphärenreservats. Der Verfasser geht ferner auf den Erhaltungszustand der oberen Verbreitungsgrenze der Buche und Tanne ein. Diesen Ausführungen folgt auch eine systematische Analyse der seltenen Arten aus Flora und Fauna. Schließlich wird ein Managementplan für die Bewahrung der Bergwaldökosysteme sowie regelnde Maßnahmen für die Renaturierung der gestörten bzw. veränderten Lebensräume vorgeschlagen.

REZUMAT: Paduri montane ale Rezervatiei Biosferei Carpatice.

Lucrarea eviden iaz condi iile i prezint analiza p durilor montane de-a lungul timpului. Lucrarea prezint rezultatele cercet rilor asupra p durilor montane actuale din patru massive din Rezerva ia Biosferei Carpatice (CBR). În particular, se prezint i date asupra speciilor existente i a distribu iei lor precum i asupra arealului lor. De asemenea, se arat r spândirea p durilor naturale i seculare, în func ie de masivele CBR. Se eviden iaz nivelul de conservare al limitei superioare a p durilor de fag i molid. Se propune un plan de management pentru conservarea ecosistemelor p durilor montane i m suri de refacere a biotopurilor distruse.

INTRODUCTION

In accordance with the applicable regulations in Ukraine, the forests located above 1100 m asl are considered to be highland forests and must be included in the category of protective anti-erosion forests.

The highland forests of the Ukrainian Carpathians play a crucial environmental, protective and climate-regulating role. Being exposed to harsh mountain conditions, forest cover gained unique life forms and is an important factor for creating environment. Hence, a famous Alps researcher (Pockberger, 1958) aptly described a strip where forest vegetation is neighboring with subalpine formations as "battle zone".

Over the last several centuries the highland forests of the Ukrainian Carpathians have undergone significant changes due to intensive human impact. In particular, unsystematic deforestation, burning and uprooting of forests and excessive grazing led to the formation of artificial pastures (meadows), totaling more than 100,000 hectares, changes in altitudinal location and configuration of the upper forest limit as well as structure and productivity of forest and shrub cenosis, etc. The upper limits of highland forests are mainly of anthropogenic origin and sometimes are 200-300 m lower. (Kolishchuk, 1958, 1960; Malynovskyi, 1980, 1984)

Climate or natural upper forest limit is partially preserved only in certain massifs and mostly within protected areas. At present, only their remains can be found in such massifs as Beskyd and Svydivets. The relatively better natural upper forest limit is preserved only in Marmarosh and Chornohirskyi massifs. (Stoyko and Tretyak, 1978; Stojko, 2002; Sukhariuk and Voloshchuk, 2005).

The aim of the research is to asses naturalness of highland forests of the CBR, preservation level of the upper forest limit, define plants and animals species listed in the Red Book of Ukraine and take steps to conserve natural forests and primeval forests as well as to restore disturbed biotopes within the highland forest belt of the Carpathian Biosphere Reserve.

MATERIAL AND METHODS

CBR forest cover an area of 44,107 hectares and are located in Vyhorlat-Hutyn (855 ha), Chornohirskyi (12,261 ha), Svydivets (9503 ha), Marmarosh (7,647 ha) and Uholsko-Shyrokoluzhanskyi (13,841 ha) massifs. The highland forests can be found on the territory of the last four massifs. The assessment of naturalness of the forests was carried out according to the methods of (Stojko, 2002) using mensurational description and maps. The study of the upper forest limit was conducted by the method of (Kolishchuk, 1958, 1960) using topographic maps, respective surveying instruments and tools.

Floral and faunal surveys were carried out through the route observations of forests and forest glades. To learn more about flora and fauna of the reserve's highlands, information databases and materials of the CBR Nature Chronicles were used.

RESULTS AND DISCUSSIONS

CBR highland forests cover an area of 15425 ha, representing 34.9% of the total area of the reserve's forests (Tab. 1). Spruce and beech forests are the most common in the highland forest belt (13,928 ha or 90.3%). Natural forests and primeval forests make up 81% of the total area of the highland forests, which indicates a high level of their preservation. 2959 ha of beech primeval forests, which are part of the Ukrainian-Slovak-German site of the UNESCO World Heritage "Primeval Beech Forests of the Carpathians and the Ancient Beech Forests of Germany", is preserved within the CBR highland forests are preserved and primeval forests are preserved and protected only within the highland forest zone.

		CBF	ł			
Types, the naturalness and area (hectares) of the forests		Uholsko- Shyrokoluzhansky	Chornohirskyi	Svydivets	Marmarosh	CBR Total
Pure and r	nixed beech					
To	otal	1282	1047	2071	258	4658
	primeval	902	281	1555	221	2959
including	natural	380	761	449	27	1617
	secondary	-	5	67	10	82
Pure and n	nixed spruce					
	otal	-	4195	1738	3337	9270
	primeval	-	991	352	1799	3142
including	natural	-	1915	700	706	3321
C	secondary	-	1289	686	832	2807
Mixed	juniper					
	otal	13	63	52	104	232
	primeval	10	63	29	81	183
including	natural	3	-	10	11	24
6	secondary	_	-	13	12	25
Mixed	maple					
	otal	-	81	_	4	85
	primeval	-	66	_	4	70
including	natural	-	15	-	-	15
C	secondary	-	-	-	-	-
Mount	ain pine		I.			
	otal	-	572	-	49	621
	primeval	-	290	-	37	327
including	natural	-	282	-	12	294
	secondary	-	-	-	-	-
Greei	n alder					
	otal	5	416	82	56	559
	primeval	-	180	75	37	292
including	natural	5	236	7	9	257
_	secondary	-	-	-	10	10
CBR	Total	1300	6374	3943	3808	15425
	primeval	912	1871	2011	2179	6973
including	natural	388	3209	1166	765	5528
	secondary	-	1294	766	864	2924

Table 1: Types and naturalness of highland forests.

Analysis of the upper forest limit research results has shown that anthropogenic impact most significantly affected the deciduous stands of the upper forest limit (Tab. 2). In particular, the lowest location of anthropogenic upper forest limit and the lowest percentage of the natural upper forest limit were identified here. Maximum altitude of the natural forest limits and the largest percentage of its preservation were found in the spruce forests area in Marmarosh massif where their indicators total 1710 m asl and 41.3% respectively.

Massif name	Upper forest	Maximum	Minimum	% of natural
	limit type	altitude of the	altitude of the	forest limit
		natural forest	anthropogenic	depending on its
		limit, m asl.	forest limit, m	total length
			asl.	within the
				massif
Uholsko-	deciduous	1370	1060	1.6
Shyrokoluzhans	(forest beech)			
ky				
Svydivets	pin (spruce),	1480	1140	3.8
	deciduous			
	(forest beech)	1390	1080	0.7
Marmarosh	pin (spruce)	1710	1270	41.3
Chornohirskyi	pin (spruce),	1650	1190	35.9
	deciduous			
	(forest beech)	1430	1130	1.4

Table 2: Altitudinal location and naturalness of the upper forest limit.

Rich biodiversity was found in the highland forests of the CBR (Tab. 3). Their flora consists of 17 species of plants listed in the Red Book of Ukraine and presented in 8 families. Such unique rare species as Narcissus angustifolius, Gentiana lutea, Rhododendron myrtifolium and others were found here.

Table 3: Flora's systematic structure of rare species of vascular plants within the highland forests listed in the Red Book of Ukraine.

No.	Family name	Number of	Including massifs			
		species	Svydivets	Chorn	Marm	Uholsko-
		within the		ohirsk	arosh	Shyrokoluzhan
		CBR		yi		sky
1	Lycopodiaceae	1	1	1	1	1
2	Huperziaceae	1	1	1	1	1
3	Ericaceae	1	1	1	1	
4	Gentianaceae	4	3	4	3	
5	Liliaceae	1	1	1	1	1
6	Amaryllidaceae	3	1	1	2	2
7	Iridaceae	1	1	1	1	1
8	Orchidaceae	5	4	5	4	5
	Total:	17	13	15	14	11

No.	Animals class	Number of	Including massifs			
		species	Svydivets	Ch	Marm	Uholsko-
		within the		orn	arosh	Shyrokoluzhansky
		CBR		ohir		
				sky		
				i		
1	Inse ta	7	3	5	4	4
2	Amphybia	4	4	4	4	4
3	Avia	16	12	14	7	9
4	Mammalia	16	14	14	15	16
Total:		43	33	37	30	33

Table 4: Fauna's systematic structure of rare species of animals	within the highland
forests listed in the Red Book of Ukraine	

CONCLUSIONS

Management plan for highland forest ecosystems

1. Improving of grazing and ecotourism activities.

2. Development of a comprehensive plan to restore the upper forest limit.

3. Mapping of habitats of rare species of animals and plants and their monitoring, as well as database maintenance.

4. Creation of a permanent sample plots network in the natural and secondary forests.

5. On-site marking of the boundaries of all plots of UNESCO World Natural Heritage site.

REFERENCES

- 1. Kolishchuk V. H., 1958 Present upper forest line of the Ukrainian Carpathians. K.: Publishers AS URSR, 48 p. (in Ukrainian).
- 2. Kolishchuk V. H., 1960 Upper forest line of the Ukrainian Carpathians, present state and dynamics. Author 's abstract of Candidate dissertation, Kiev, 15 p. (in Ukrainian).
- 3. Malynovskyi K. A 1980 Upper forest line / Vegetation of upland areas of the Ukrainian Carpathians, Kyiv, Nauk. dumka: 19-23. (in Ukrainian).
- 4. Malynovskyi K. A. (Ed.) 1984 Digression of vegetation cover on the borderline of forest and sub-alpine belts in Chornohora. K.: Nauk. dumka, 208 p. (in Ukrainian).
- Poskberger J., 1958 Probleme der Kampfzone des Weldes. Algem. Forestzeit., 69 N 1/2.-s. 39-45. (in German)
- 6. Stoyko S. M. and Tretyak P. R. 1978 Present nival process in the upland area of Chornohora and problems of mountain landscape conservation. Visnyk AS URSR, no. 10: 81-88. (in Ukrainian)
- Stojko S. M. 2002 Ukrainian primeval forest ecosystems, their importance and protection / / Proceedings of the Forest Academy of Sciences of Ukraine, No. 1. - Lviv: 27-31. (in Ukrainian)
- Sukhariuk D. D. and Voloshchuk M. I. 2005 Present state of upper forest line in the Ukrainian Carpathians. In: Commarmot, B.; Hamor, F.D. (eds): Natural Forests in the Temperate Zone of Europe - Values and Utilisation. Conference 13-17 October 2003, Mukachevo, Ukraine. Proceedings. Birmensdorf, Swiss Federal Research Institute WSL; Rakhiv, Carpathian Biosphere Reserve. 210-213.

PRIMEVAL FORESTS OF THE CARPATHIAN BIOSPHERE RESERVE: DIVERSITY AND ACTION PLAN FOR THEIR CONSERVATION (UKRAINE)

Dmytro SUKHARYUK *

* Carpathian Biosphere Reserve, Forest Research Laboratory, Krasne Pleso Street 77, Rakhiv, Ukraine, UA-90600, forestry@i.ua

KEYWORDS: oldgrowth forests, primeval forests, rare plant species, distribution, conservation.

ABSTRACT

In introductory part highlights the importance of primeval forest ecosystems and the history of their research both in the Ukrainian Carpathians and in the territory of the Carpathian Biosphere Reserve (CBR). Based on the results of field researchers in mature and oldgrowth forests of the basic CBR massifs using corresponding criteria, the primeval forest communities have been identifies. 10 forest types were singled out with the total surface of 14 600 ha, among which beech spruce communities dominate. The article provides data on the primeval forests distribution within lads of other land users, and also the number of rare plant species and forest communities. The Action Plan for CBR's primeval forests conservation is presented along with conclusions and the list of references.

ZUSAMMENFASSUNG: Forêts vierges de la Réserve de la Biosphère des Carpates: Diversité et Plan d'Action pour leur conservation (Ukraine).

La partie introductive met en évidence l'importance écosystèmes forestiers vierges et l'historique de leur étude dans les Carpates Ukrainiens ainsi que sur le territoire de la Réserve de la Biosphère des Carpates (CBR). A partir des résultats des recherches sur le terrain dans des forêts matures et âgées des massifs principaux de la CBR et en base des critères correspondantes, ont été identifiées les communautés des forêts vierges. 10 types de forêt ont été mises en évidence couvrant une superficie totale de 14 600 ha, dominées par les communautés de hêtre et d'épicéa. L'article fournit des données sur la distribution des forêts vierges entre les utilisateurs de terres, ainsi que le nombre des espèces rares de plantes et des communautés forestières. Le Plan d'Action pour la conservation des forêts vierges de CBR est présenté ainsi que les conclusions et la liste des références.

REZUMAT: P durile virgine din Rezerva ia Biosferei Carpa i: Diversitate i Plan de Ac iune pentru conservarea acestora (Ukraina).

Introducerea marcheaz importan a ecosistemelor p durilor virgine i istoricul cercet rilou acestora atât în Carpa ii Ucraineni cât i pe teritoriul Rezerva iei Biosferei Carpa i (CBR). Pe baza rezultatelor ob inut de cercet tori pe teren în p durile mature i b trâne din principalele masive incluse în CBR utilizând criterii adecvate, s-au identificat asocia iile tipice pentru p durea virgin . A fost eviden iate 10 tipuri de asocia ii pe o suprafa total de 14 600 ha, dominate de asocia ia fag-molid. Articolul furnizeaz date cu privire la distribu ia p durilor virgine între diferi ii utilizatori de terenuri precum i num rul de specii rare de plante i asocia ii forestiere. Sunt prezentate Planul de Ac iune pentru conservarea p durilor virgine încluse în CBR precum i concluziile i bibliografia.

INTRODUCTION

Forests by their functions play an important role in the vegetation of the Earth. In forest ecosystems there's focused a considerable diversity of habitats and many species of terrestrial plants, animals, fungi and microorganisms. Now, the world continues to intensify deforestation and active denaturalization of natural landscapes, so the problem of natural forest conservation becomes especially important. Today, on the European continent, only very small patches of primary forests are left. Their conservation is crucial for Ukraine.

Primeval forests as a unique natural relict have a diverse meaning. They support biological, landscape and phytocoenotic diversity and secure evolutionary processes in fores ecosystems. Primary forest communities serve also as ecological models for re-naturalization secondary forest stands and forest close-to-nature management.

Primeval forest research in the Carpathians were started already early in the 20th century by Alois Zlatnik [13] - in 1930ths there has been established a network of research plots in beech and spruce primeval forests. Later on the following researchers worked in the Ukrianian Carpathians: Stepan Stoiko, Vasyl Parpan, Vasyl Cherniavskyi et al [3-9].

In 2000-2005 the Carpathian Biosphere Reserve (CBR) have been studing the dynamics of natural regeneration and structure and composition of forest stands together with the Swiss Federal Institute of Forest, Snow and Landscape Research WSL at the Uholka-Shyrokyi Luh massif [10,11].

During 2007-2008 there was a Ukrainian-Dutch project held dedicated to mapping of the Transcarpathian primeval forests (-Matra) [1].

Researchers of the Carpathian Biosphere Reserve and the Zvolen University of Forest Ecology (Slovakia) have prepared a dossier for the Ukrainian-Slovak nomination to the UNESCO World Natural Heritage List "Primeval beech Forests of the Carpathians". The nomination was approved on June 28, 2007 and inscribed as a joint property into the List [12]. The aim of other investigations was inspection of mature and overgrowth forests of CBR, primeval forests identification and elaboration a conservation management plan.

MATERIAL AND METHODS

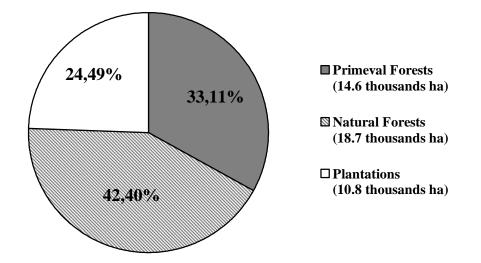
Research targets: CBR forests with surface 44107 ha (82,2% of the overall territory of the reserve), which are located in Rakhiv (29410 ha), Tiachiv (11891 ha), Khust (1951 ha) and Vynohradiv (855) administrative districts of Transcarpathia.

Foests of the reserve are distributed in the Chornohora (12261 ha), Svydovets (9503 ha), Krasna (Uholka-Shyrokyi Luh - 13841 ha), Maramure (7647 ha) and Vyhorlat-Hutyn (855 ha) massifs of the Ukrainian Carpathians. Within CBR forests there dominate beech (22593 ha) and spruce (17813 ha) stands.

Estimation and identification of forest ecosystems' naturalness was held based on field researches using methodology by Stepan Stoiko [4]. In the process of work we used taxation descriptions of forest stands and maps produced as a part of the CBR Management Plan ("Project of territory organization ...") [2].

RESULTS AND DISCUSSIONS

Based on data processing it has been identified, that within CBR natural forests dominate (Fig. 1).



Fgure 1: Structure of forests of the Carpathian Biosphere Reserve by naturalness.

The area of natural and primeval forests is correspondingly 18667 and 14600 ha. Artificial plantations cover 10840 ha or 24,5% of the total CBR forest. Spruce monoculures dominate in this case.

According to dominating forest-forming species 10 forest types are described for CBR (Table1).

		1	Name of the Massif and area (ha)					
No	Primeval forest type	Uholka-Shyrokyi Luh	Svydovets	Chronohora	Maramure	Total		
1	Pure beech	7736	989	275	30	9030		
1	Mixed beech	946	441	202	735	2324		
2	Pure spruce		25	327	895	1247		
2	Mixed spruce		4	288	815	1107		
3	Mixed fir	185	4	90	115	394		
4	Mixed sycamore	5	1	3		9		
5	Mixed oak	10				10		

Table 1 Forest types and their distribution within CBR

6	Mixed ash-tree	2		1		3
7	Mixed birch	2				2
8	Mixed alder	4				4
9	Green alder			180		180
10	Pinus mugo			275	15	290
Total		8890	1464	1641	2605	14600

Main primeval forest areas of CBR are mostly concentrated in the Uholka-Shyrokyi Luh massif. The largest cluster of beech primeval forests of Europe is protected here. Second place is occupied by pure and mixed spruce primeval forests. Lesser share belongs to fir, mountain pine, green alder and other primeval communities.

As tyou can see from the Table 2, among the forest sites directly managed by CBR (27191 ha) there are 13770 ha of primeval forests, while other users possess only 830 ha. Thus, over 93% of primeval forest ecosystems is concentrated at CBR.

Name of division	Area, ha	Forest area, ha	Primeval forest area,
			ha
	ectly managed by CBR		
Uholka Division	4729,0	4598,0	4080,0
Shyrokyi Luh Division	5654,0	5431,9	4720,0
Kuziy-Svydovets Division	2406,0	2275,6	1195,0
Keveliv Division	4483,0	3278,9	727,0
Bohdan-Petroske Division	2972,0	2489,9	473,0
Maramure Division	3103,0	2462,9	940,0
Chornohora Division	4296,0	2947,0	985,0
Tybushany Division	4078,0	3707,0	650,0
Narcissi Valley	256,0	-	-
Total:	31977,0	27191,2	13770,0
	managed by other land ust Forestry Enterprise	lusers	
Vilshanske division	630,0	592,1	60,0
Drahivske division	1427,0	1359,2	30,0
Total:	2057,0	1951,3	90,0
	tyno Forestry Enterprise		20,0
Gunykivske division	2126.0	1859,9	_
	hradiv Forestry Enterpris		
Vynohradiv division	941,0	854,8	-
	inia Forestry Enterprise	•	•
Svydovets division	4195,0	3713,2	80,0
	khiv Forestry Enterprise		
Kvasy division	1135,0	1104,9	70,0

Table 2: Distribution of primeval forests by landusers

Bohdan division	481,0	447,0	-
Hoverla division	1958,0	1795,1	65,0
Rakhiv division	408,0	355,7	-
Ustiriky division	1000,0	950,5	-
Total:	4982,0	4653,2	135,0
Velykyi l	Bychkiv Forestry Enter	prise	
Luh division	299,0	293,9	-
Kostylivka division	420,0	407,2	-
Dilove division	2988,0	2710,6	525,0
Разом:	3707,0	3411,7	525,0
Rakhiv dist	rict department for agr	iculture	
"Nove Zhyttia"	286,0	286,0	-
	Land Fund		
Rakhiv District Council	2892,0	185,9	-
Taichiv District Council	467,0	-	-
Total:	3359,0	185,9	-
Total for lands managed by other	21653,0	16916,0	830,0
users:			
Total for CBR:	53630,0	44107,2	14600,0

Analysis of the data obtained showed that the primeval forests of the reserve are distributed in Tiachiv (8800 ha), Rakhiv (5710 ha) and Khust (90 ha) administrative districts of Transcarpathia.

There are 42 plant species in primeval forest ecosystems which are listed to the Red Book of Ukraine, and 46 rare phytocoenoses listed to the Green Book of Ukraine.

Action plan for primeval forests conservation

- 1. Include all primeval forest sites to the core areas.
- 2. Demarcation in site of all primeval sites.
- 3. Identify a buffer zone around each of the clusters and define all possible risks.
- 4. Prepare a long-term research and monitoring program for the primeval forests.
- 5. Optimize the number of ecological trails which lead through primeval communities.
- 6. Use primeval forests as education base for training biologists, foresters, ecologists, and other experts.
- 7. To establish ecoeducation or information centers close to primeval forest sites.
- 8. Inform public through mass-media and raise their awareness about importnance of primeval forests conservation.
- 9. Develop contacts with international research institutions.

Due to the fact, that the largest primeval forest sites are concentrated at CBR, there should be established an international capacity building and research ceter based at the reserve.

CONCLUSIONS

Based on multi-year researches in the forests of the Carpathian Biosphere Reserve, there were determined primeval forest types by dominating species, as well as their area, biological and phytocoenotic diversity.

Implementation of the given Action Plan will benefit conservation of these unique primeval forest communities.

REFERENCES

- 1. Hamor F.D., Dovhanych Y. ., Pokynchereda V.F., Sukhariuk D.D. and others/ Primeval Forests of the Transcarpathia. Inventory and management. Rachiv, 2008.- 86 p. (in Ukrainian)
- 2. Management Plan of the Carpathian Biosphere Reserve. Vol 1. Irpin, 2002.- 237 p. (in Ukrainian)
- Stoyko S.M., Parpan V.I. Primeval Forests of the Ukrainian Carpathians: vegetation structure, protection and monitoring // Materials of VI Symposium IUFRO on beech forest problems (1-8 October 1995 .). - Lviv. (in Ukrainian)
- Stoyko S.M. Primeval Ecosystems of Ukraine, their importance and protection // Scientific Proceedings of Forestry Academy of Sciences of Ukraine. – Lviv, 2002, Vol 1. – P. 27-31. (in Ukrainian)
- 5. Stoyko S.M. Primeval Forests as ecological models for renaturalization of secondary phytocoenosis // Ukr. Botanical Journal. 2006, 63.- P. 358-368. (in Ukrainian)
- Sukhariuk D.D. On development Plan of the Carpathian Biosphere Reserve // Scientific Proceedings of the State Museum of Natural History NAS of Ukraine. Lviv, 2004. V. 20. - P. 93-98. (in Ukrainian)
- Sukhariuk D.D. Natural Forests and Primeval Forests of the Carpathian Biosphere Reserve, their importance and conservation management // Biodiversity of the Ukrainian Carpathians. Materials of Scientific Conference devoted on 50th Anniversary of the Carpathian highland research station of the Lviv National University (30 July -3 August 2005). Lviv, 2005. – P. 182-186 (in Ukrainian).
- Sukhariuk D.D. Importance of primeval forests for renaturalization of transformed forest vegetation // Mountain Biosphere Reserves and national Parks as centres of protection of national heritage and support of ecological balance. Materials of International Scientific Conference. - Uzhgorod, 2009. – P. 248-251. (in Ukrainian)
- Cherniavskyi M.V. Beech primeval forests ads etalons of future forests of the Ukrainian Carpathians // Studies on basin ecosystem of Upper Dniester: Scientific Proceedings. - Lviv, 2000.- P. 164-183. (in Ukrainian)
- Commarmot, B.; Hamor, F.D. (eds.), 2005: Natural Forests in the Temperate Zone of Europe -Values and Utilization. Conference 13-17 October 2003, Mukachevo, Ukraine. Proceedings. Birmensdorf. Swiss Federal Research Institute WSL; Rakhiv, Carpathian Biosphere Reserve. 485 pp.
- Brändli U.-B., Dowhanych, J (Red.) 2003: Urwälder im Zentrum Europas. Ein Naturführer durch das Karpaten - Biosphärenreservat in der Ukraine.-Birmensdorf, Eidgenössische Forschungsanstalt WSL; Rachiw, Karpaten- Biosphärenreservat. Bern, Stuttgart, Wien, Haupt. -192 s.
- 12. Pichler V., Hamor F., Voloshchuk I., Sukharjuk D. Outstanding universal value of the ecological processes in the primeval beech forests of the Carpathians and they management as World Heritage sites. ACTA Ecologica. Bratislava, 2007.- 63 p.
- 13. Zlatnik A. Prozkum prirozenych lesu ns Podkarpatske Rusi. Dil.1. Vegetace a stanoviste reservace Stuzica, Javornik a Pop Ivan. Praha, 1938. 224 s.

DATA ON THE FRESHWATER MOLLUSCS FROM ROMANIAN TRIBUTARIES OF THE UPPER TISA RIVER BASIN

Ioan SÎRBU *, Zoltan FEHÉR **, Peter GLÖER *** and Monica SÎRBU ****

* Lucian Blaga University of Sibiu, Faculty of Sciences, Department of Environmental Sciences and Physics, 5-7 Ra iu St., RO-550012 Sibiu, Romania, meosirbu@yahoo.com;

**Hungarian Natural History Museum, Department of Zoology, Baross u. 13, H-1088, Budapest, Hungary, feher@nhmus.hu;

*** Biodiversity Research Laboratory, Schulstraße 3, D-25491 Hetlingen, Germany, gloeer@malaco.de; **** Andrei aguna Pedagogical National College, 2 Turnu Ro u St., Hipodrom, Sibiu, Romania.

KEYWORDS: Gastropods, Bivalves, endemic species, chorology, ecology, aquatic, human impact.

ABSTRACT

In the Romanian tributaries' of the Upper Tisa River basin, 16 species of aquatic molluscs (among them 13 species of Gastropods and three of Bivalves), have been found up to the present. The present paper presents their annotated systematical and chorological check-list, some ecological characteristics and the main environmental issues related to the human impact, of this area. The reduced specific diversity is due to geomorphological and hydrological features, such as: steep slopes, high water velocity, mountain landscapes with few specific habitats, high range of water debits, unstable substratum etc. which are limiting habitats' conditions for most freshwater molluscs, while another issue is the large part of the region, as well as many waters, which were not researched up to the present. However, the area shelters some local endemic species, explained by the presence of some glacial refuges. Both scarce specific habitats, as well as human pressure, shape the structure and distribution of the freshwater mollusc species in the area.

R SUM : Données sur les mollusques d'eau douce des affluents roumains du bassin supérieur du Tisa.

Dans les affluents roumains du bassin supérieur du Tisa, 16 espèces de mollusques aquatiques (parmi eux 13 espèces de gastéropodes et trois bivalves) ont été trouvés jusqu'au présent. Cette oeuvre présente leur catalogue systématique et chorologique, certaines caractéristiques écologiques et les principaux problèmes environnementaux liés à l'impact humain, dans cette région. La réduction de la diversité spécifique est due aux caractéristiques géomorphologiques et hydrologiques, tels que: des pentes raides, la vitesse élevée de l'eau, paysages de montagne avec peu des habitats spécifiques, la gamme haute des débits d'eau, le substrat instable etc. Cettes sont des conditions limitatives pour la plupart des mollusques d'eau douce. Toutefois, la zone abrit certaines espèces endémiques locales, fait expliqué par la présence de certains refuges glaciaires. La rarité des habitats spécifiques, ainsi que la pression humaine, façonnent la structure et la distribution des espèces de mollusques d'eau douce dans la région. **REZUMAT**: Date privind molu tele acvatice din afluen ii din România ai bazinului Tisei superioare.

În afluen ii din România ai bazinului superior al râului Tisa au fost identificate pân în prezent 16 specii de molu te acvatice (dintre care 13 specii de gastropode i trei de bivalve). Lucrarea de fa prezint lista sistematic i chorologic actualizat, preferin e ecologice i probleme legate de efectele impactului antropic în aceast zon. Diversitatea specific redus se datoreaz pe de o parte caracteristicilor reliefului, cum ar fi prezen a extins a ariilor montane, pante mari i cursuri rapide ale râurilor, varia ii cu amplitudini ridicate ale debitelor, substrat instabil etc., constituind factori limitativi pentru cele mai multe specii de molu te, precum i datorit faptului c arii extinse i numeroase ape nu au fost înc cercetate sub aspect malacologic. Aria studiat ad poste te câteva specii endemice locale, a c ror prezen este explicat de existen a unor refugii glaciare. Atât raritatea habitatelor specifice, cât i impactul antropic, se reflect în structura i distribu ia speciilor de molu te acvatice în aria de interes.

INTRODUCTION

The freshwater Mollusca fauna from the Romanian tributaries of the Upper Tisa River were scarcely studied up to the first decade of 2000. Some few information date back to the XIXth Century, by the work of E. A. Bielz (1867), M. V. Kimakowicz (1883), their collections being kept mainly in the Natural History Museum from Sibiu. Some data about terrestrial species were published by J. Frivaldszky (1871, ap. Fehér et al., 2008), especially regarding Clausilidae and Helicidae. In the middle XXth Century more data were provided by the work of János Wagner (=H[ans] Wagner) (1941 and others) which also described Bythinella molesanyi as a new species, from the Igni Mountains. Others dealt mainly with terrestrial species, but some aquatic taxa were also quoted (L. Soós, 1940, 1943. etc.). There was little else done afterwards, until the late 90's. During the month of August 1995 an international transboundary research team investigated the ecological state and the diversity of several aquatic groups in the Upper Tisa Basin, from its two sources (the rivers Bila Tisa and Chorna Tisa) in the Ukrainean Carpathians, down to the confluence with the River Some /Szamos (the first name being in Romanian, while the second is in Hungarian) in Hungary, covering also the streatch of the Tisa River which is the natural boundary between Ukraine and Romania, in which the main rivers from Maramure watershed flow: the Iza and the Vi eu rivers. The screening-type research included also a study concerning the freshwater molluscs from the tributaries Teresva. Tereblia and Batar from Ukraine (Sárkány-Kiss, 1999). However in the present paper only the streach down to the Terbelia flow is considered. In this sector the former mentioned author highlighted a very reduced diversity of freshwater mollusc species. Some more data regarding the molluscs from Maramure were published by K. Bába (1997), Popa et al. (2006) and Gheoca (2010) concerning terrestrial gastropods. Fehér Z. et al. (2008) published a Malacofaunistical study of Maramure (as a region, containing both rivers' basins: the Upper Tisa and the Some River tributaries of different orders), with some taxonomical and conservation notes, established in the framework of the research program "Invertebrate faunistical investigation of the Maramure", molluscs from many areas being sampled between 2004 and 2008 (Murányi, 2008). During this project a revision of the collection of János Wagner was done, the material being collected and preserved between 1940 and 1944 by the late staff of the Hungarian Natural History Museum in Budapest. The paper presented an annotated check-list of the mollusc fauna of Maramure county, including literature data, some unpublished material from the Wagner collection, as well as the results of recent samplings. An important outcome of this study was the discovery of Bythinella molesanvi type material, which was believed to be fully destroyed. The study revealed that the mollusc fauna of Maramure county

is relatively poor, considering either the total species richness or the number of endemic and rare taxa, compared to other parts of the Carpathians. Concerning the mollusc fauna from the Romanian Tisa river tributaries, a number of 6 freshwater molluscs species were found or quoted, among them the identity of *Bythinella austriaca* was questioned recently (Falniowski et al., 2009 a, b); they belong to five species of gastropods and one bivalve. The other aquatic species were quoted from the Some River Basin area included in the Maramure region. I. and M. Sîrbu have done several malacological sampling trips along the Mara, Iza, S pân a and Vi eu Rivers, as well as in the Gutâi, Rodna and Maramure Mts, during the summer of 1999 and 2007; some data were published (Sîrbu et al., 2008 regarding the Maramure Mountains Nature Park auguatic and hygrophilous molluscs; Sîrbu and Benedek, 2004 concerning some clams species; Glöer and Sîrbu, 2006 about some new taxa found in the Romanian fauna; Sîrbu 2010 revised the freshwater molluscs from the Natural History Museum in Sibiu). Some more contributions were provided by Falniowski, Szarowska and Sîrbu (2009 a and b) concerning the systematical revision of the genus Bythinella in Romania, which confirmed the status of some endemic species, rejected the presence of some others, and described new species for the science, including two from the area of interest. The area and watersheds which are about to be referred here, are the Romanian northern rivers-group basins (Ujvári, 1972), namely the tributaries of the Upper Tisa River: Vi eu River basin (surface of 1606 km², length = 80 km), Iza River basin (surface = 1303 km^2 , length = 83 km), S pân a River (surface = 135 km^2 , length = 20 km) as well as the Tisa River sector wich is the natural 62 km border between Romania and Ukraine. These waters drain the central and northern part of the Maramure Mountains, the northern Rodna and L pu Mts., as well as most northern watersheds of Oa -Gutâi- ible Mts.

The available information from collections, papers and references, as well as data and molluscs collected from field research trips, accomplished by the authors, are considered in order to establish a present-day picture about the frehshwater mollusc fauna from the specified area, namely the Romanian watershed of the Upper Tisa River Basin. Lots of areas and freshwater habitats are still not researched, and the available data are scarce and scattered, thus another issue is to identify the future needs and topics in order to improve the knowledge.

METHODS AND RESEARCH AREA

Being a synthesis on all present-day available information concerning this topic, all sources of literature, revised collections and sampled materials were considered. The systematical and chorological check-list of the freshwater molluscs from the Romanian sector of the Upper Tisa River basin is given, together with some critical remarks, discussions on systematical and ecological features, and human impact sources and effects are characterized hereby. Original unpublished data, gathered between 1999 and 2007 are also considered. The systematics is given in accordance to R. Bank (2011) and R. Araujo (2011), respectively considering Fauna Europaea v. 2.4 (2011), than according to P. Glöer and I. Sîrbu (2006), while the newly described species are characterized and presented according to Falniowski et al. (2009 a, b). Most molluscs, sampled between 1999 and 2007, were done in the frame of several screening-type researches; the sampling sites were selected from the mountain areas down to hills, valleys and depressions, according to geomorphologic and hydrologic features, and to the presence of human impact sources. Thus a wide variety of habitats were investigated, like riverbeds, rivulets, brooks, permanent or temporary ponds and pools, springs, high altitude glacial lakes, etc. The main areas investigated were the Mara, Iza, Vi eu and S pân a rivers' valleys and some parts of their basins.

RESULTS

The systematical and chorological annotated check-list of the freshwater molluscs species found up to the present in the Romanian Upper Tisa River Basin, is given below.

Classis Gastropoda Cuvier, 1795

Ordo Neotaenioglossa Haller, 1892

Fam. Hydrobiidae Troschel, 1857; Subfam. Amnicolinae Tryon, 1862

(according to Fauna Europaea v. 2.4)

(Grossu, 1986) ascribed the genus to Fam. Bythinellidae Radoman, 1976

1. Bythinella molcsanyi H. Wagner, 1941

Taxonomic identifier (fauna europaea, v. 2.4): urn:lsid:faunaeur.org:taxname:427982

Observation: Fauna Europea incorrectly lists this species as *B. molcsany*, however, the correct name is *B. molcsanyi*.

Endemic species, described in literature from "Rozsály-tömb [Muntii Igni], Izvorafennsík [Statiunea Izvoare], springs near Molcsány-tanya (forester's hut) (ca. 1000 m) [= type locality]" (Wagner, 1941; ap. Fehér et al., 2008). Four lots (39 specimens altogether) were found in the Wagner collection, which are indicated as "B. Molcsányi" or "Bythinella n.sp." by Wagner's handwriting (Fehér et al., 2008). Since no holotype was designated originally, all of them are syntypes. Three of the lots are housed now in the Mollusca Collection of the Hungarian National History Museum, Budapest, and one in the Mollusca Collection of the Mátra Museum, Gyöngyös; this taxon is still known only from the type locality (idem). J. Wagner (1941) mentioned the occurrence of "Bythinella austriaca (Frauenfeld, 1857)" at several localities around the locus typicus of *B. molcsanvi*, which later proved to be another species. In the same type locality it was found again by Sîrbu I. and Sîrbu M. (leg. 1999), Fehér et al. (2008, leg. 2004-2008), Falniowski et al. (2009; found in rivulets springing from on oligotrophic marsh, helocrenic brooks). Within the type locality it lives sympatrically with Bythinella grossui Falniowski, Szarowska & Sîrbu, 2009. At present, all the known localities of *B. molcsanyi* are situated in the Igni Mountains (springs and flowing waters belonging both to the Mara-Iza as well to the L pu -Some rivers basins). Benke et al. (2009) also mention this species in their paper. However, the material, that they assigned to this species, was originated from the Cimpoie valley near Sta iunea Bor a. This is one of the populations, which was referred as "Bythinella cf. austriaca" in Fehér et al. (2008) and its systematic position is still unclear; possibly belongs to *B. viseuiana* or an undescribed species. 2. Bythinella grossui Falniowski, Szarowska & Sîrbu, 2009

Taxonomic identifier (fauna europaea, v. 2.4): urn:lsid:faunaeur.org:taxname: 427961

Endemic species; locus typicus: in the Izvoare Resort (Igni Mountains), rivulets springing from an oligotrophic marsh (helocrenic brooks), Mara River Basin; 47°44'50.8"N, 23°43'02.7"E, 909 m a.s.l. (Falniowski et al., 2009 a,b). The holotype, as well as paratypes are deposited at the Museum of Natural History, Wrocław University. Its present known distribution, apart from the type locality, comprises three other localities in the Igni Mountains. The species occurs sympatrically with *Bythinella molcsanyi*.

3. Bythinella viseuiana Falniowski, Szarowska & Sîrbu, 2009

Taxonomic identifier (fauna europaea, v. 2.4): urn:lsid:faunaeur.org:taxname: 428041

Endemic, recently described species. Its locus typicus is the Vi eu River Valley, downstream from the village of Bistra, a helocrenic brooklet close to the main road, a tributary of the Vi eu (first sampled by Monica Sîrbu in 2007); 47°52'14" N, 24°11'23" E, 362 m a.s.l (Falniowski et al., 2009 a,b). The holotype, as well as paratypes are deposited at the Museum of Natural History, Wrocław University. In present it is still known only from the type locality (but see notes at *B. molcsanyi*).

Six more endemic *Bythinella* species, collected by Z. Fehér, D. Murányi and A. Varga, occur in this region which can be distinguished by morphological as well as by anatomical features. We cannot mention the names or sampling sites here, because the new descriptions have not been published yet. However, it shows that mountainous regions like the Carpathians provide good habitats for spring-snails, possibly like the mountains of Bulgaria (Glöer & Georgiev 2011).

Ordo Basommatophora Keferstein, 1864 Fam. Lymnaeidae Lamarck, 1812

4. Galba truncatula (O.F. Müller, 1774)

Literature data: Sighetu Marma iei (M. Kimakowicz, 1883), Gutâi Mountains (J. Wagner, ap. Fehér et al., 2008), Rodnei Mountains, Bor a - Sta iunea Bor a resort, Cimpoies valley, beech forest, wet grassland and brooks in the vicinity of the mineral water spring (Fehér et al., 2008).

Original data: brooks and marshes covered with vegetation at the northern edge of the Bistra Village in the Vi eu River Valley (Sîrbu et al., 2008); puddles and brooks close to the dam, upstream CFF Crivina (Mara River Valley; leg.1999); in the L pu Mountains near SI tioara (leg. 2009) and on the Igni plateau, 3 km N of Plea ca (leg. 2009). 5. *Stagnicola palustris* (O.F. Müller, 1774)

Literature data: E.A. Bielz (1867)- (*Stagnicola palustris* agg.) Rodna; "Mauritius and Richard Winnicki von Kimakowicz" collection in the Natural History Museum from Sibiu - labeled as "*Lymnaea palustris*" and "*Lymnophysa palustris*" from Sighetu Marma iei.

Original data: brooks and marshes covered with vegetation at the northern edge of the Bistra Village in the Vi eu River Valley (Sîrbu et al., 2008).

6. Stagnicola turricula (Held, 1836)

Literature data: M. Kimakowicz (1883) - Sighetu Marma iei

7. Radix labiata (Rossmässler, 1835) syn. Radix peregra (O.F. Müller, 1774)

Literature data: Wagner (1942, ap. Fehér et al., 2008) vicinity of the B ile Bor a resort, up to Pietrosu Rodnei Mt., 1200 - 1900 m and in the Gutâi Mountains. Fehér et al. (2008) make the remark that "these records refer probably to the following species" (i.e. *Radix ovata*).

Original data: brooks and marshes covered with vegetation at the northern edge of the Bistra Village in the Vi eu River Valley; Rica Valley upstream Co nea, both in ponds and brooks; in the same habitats in Co nea Valley; Culic Valley; Bistra Valley, here also in temporary pools in the flood area; marshes along Valea Neagr, in the Bistra village; ponds in the flood area of the Vi eu River at Leordina (Sîrbu et al., 2008); brooks in Mara River Valley, upstream the dam, close to the Cheile T tarului narrows, in the Mara River close to Vadu Izei village, in the Vi eu River Basin, Pietrosu rivulet, upstream of the Baia Bor a resort (leg. 1999).

8. Radix balthica (Linnaeus, 1758) syn. Radix ovata (Draparnaud, 1805)

Literature data: Fehér et al. (2008) - quoted *Radix ovata* from Maramure Mountains, Poienile de Sub Munte locality, Rica Valley in artificial ponds, at 763 m (leg. 2007); and Bocicoiu Mare village in Tisa (leg. 2004).

Fam. Planorbidae Rafinesque, 1815

9. Planorbarius corneus (Linnaeus, 1758)

Literature data: M. Kimakowicz (1883) - Sighetu Marma iei.

10. Anisus spirorbis (Linnaeus, 1758)

Original data: brooks and marshes covered with vegetation at the northern edge of the Bistra Village in the Vi eu River Valley (Sîrbu et al., 2008). 11. *Anisus leucostoma* (Millet, 1813)

Original data: This species has been found in 2009 in the L pu Mountains, in the Morii valley, 7 km south of Bârsana, in a sidestream.

12. Gyraulus rossmaessleri (Auerswald, 1852)

Original data: helocrenic pond with clear water, invaded by aquatic and paludal vegetation, in the Izvoare resort, Gutâi Mountains, Mara River basin, here living together with *Pisidium casertanum*, upstream and close to the brooks where *Bythinella molcsanyi* was sampled, in sectors with faster flowing water. When it was sampled by the authors, in 1999, it was the first encounter of this species in the Romanian fauna (Glöer and Sîrbu, 2006). 13. *Ancylus fluviatilis* O.F. Müller, 1774

Literature data: It was quoted by M.v. Kimakowicz from the Vi eu area in the XIXth Century (collection kept in the Natural History Museum in Sibiu) without specific location. Bába (1997, ap. Fehér et al., 2008) sampled it from Igni Mts., without definite locality; Sárkány-Kiss (1999) considers it as the single living freshwater mollusc species along the upper Tisa River, from the sources area, down to the flow of Tereblia tributary (including the sector which borders Romania and Ukraine); Fehér et al. (2008) Igni Mountains, Dese ti -Izvoare Resort, Ro ie Valley, river in a beech forest, forest edge and grasslands; Mun ii Pietrii, S pân a, Brazi river in a pine forest at the Brazi valley, rocks and grassland patches (841 m); Runc river on the Runcului meadow (937 m); S pân a River in a beech forest at the ipot waterfall and a sidespring in a meadow (663m; leg. 2005); Mun ii Pietrii, S pân a river in a beech forest (500 m), Gutâi Mts., SW Mara, Rîu or; Reme i NW, Tisa. According to Curtean-B n duc (2008 and in. verbis) it lives in high numbers in Socol u River 50 m downstream the confluence with Rica; in Ruscova River 50 m upstream the confluence with Bardi; Cva ni a River 3.6 km upstream the confluence with Ruscova; in Repede River 50 m upstream the omonimous locality; Ruscova River 50 m upstream the flow in the Vi eu River; Frumu eaua River 2 km downstream the confluence of the rivulets Tomnatec and Pop Ivan; Vi eu River in its Defile.

Original data: During our researches it was found in 2007 in the Bistra River upstream the omonimous village, in Rica River (upstream the confluence in exceptionally large numbers, i.e. hundreds of individuals on square meter) and Co nea rivers. It is worth mentioning that in 1999 it was not found in any station along the Vi eu River, from downstream Bor a to Petrova, upstream the defile (Sîrbu et al., 2008). In 1999 the authors sampled it from the Mara River and tributaries upstream the dam from the T tarului narrows, downstream to CFF Crivina; in the S pân a River upstream the village.

Clasis Bivalvia Linnaeus, 1758

Ordo Veneroida H. & A. Adams, 1856

Fam. Sphaeriidae Deshayes, 1855 (1820)

14. Pisidium casertanum (Poli, 1791)

Literature data: J. Wagner (1941 ap. Fehér et al., 2008) - from the Igni Mts., spring at ca. 1000 m; Bába (1997, ap. Fehér et al., 2008) - Igni Mts. (without definite locality).

Original data: brooks and marshes close to the northern edge of the Bistra village, in the Vi eu River Valley; ponds and rivulets in Rica Valley, in Co nea, Culic and Bistra rivers valley; marshes in Valea Neagr (Sîrbu et al., 2008); in the Gutâi Mts., brooks close to Izvoare resort; rivulets downstream the spring Izvorul Albastru al Izei, upstream of S cele village; in the S pân a River, downstream the fishery (leg. 1999); on the Igni plateau, 3 km N of Plea ca; in the ible Mts. near Botiza (leg. 2009).

15. Pisidium personatum Malm, 1855

Original data: brooks and puddles in the Bistra village, along several km upstream the locality (Sîrbu et al., 2008); in the S pân a River, downstream the fishery (leg. 1999). 16. *Pisidium nitidum* Jenyns, 1832

Original data: lakes and pools above the upper mountain level in the Mih ilecu -Farc u mountains area, and in Vinderelu Lake (Sîrbu et al., 2008); in the Pietrosul Rodnei glacial lake (leg. M.&I. Sîrbu, 1999; leg. A.M. Benedek, 2009); from the T urile Buh escu glacial lakes (leg. A.M. Benedek, 2009).

DISCUSSION

Regarding the Hydrobiidae s.lat. (or the Bythinellidae), this family was supposed (J. Wagner, 1941; Grossu, 1986; Sîrbu et al., 2008 etc.) to be represented by two species in the Romanian watershed of the Upper Tisa River Basin, namely by Bythinella austriaca (v. Frauenfeld, 1857), and a local endemic species Bythinella molcsanyi H. Wagner, 1941. Fehér et al. (2008) quoted or sampled more spring-snails from Igni Mts., Rodna Mts. (Bor a resort, Cimpoies valley), L pu Mts. etc. Molecular studies on this material (see also: Benke et al. 2009) suggested that "although resembles morphologically to the *B. austriaca* populations of the Northern Carpathians, Maramure material seems to be very different from them by the sequence of the mitochondrial COI gene (Benke et al., 2009). This might be an indication of a cryptic species, but can also be explained by an extreme intraspecific molecular diversity. Until this is not clarified, we treat this species tentatively as B. cf. austriaca". Later, Falniowski et al. (2009 a), verified that there is, in fact, no B. austriaca in Romania. In the frame of a several-years research (2005 - 2009), according to Falniowski et al. (2009, a, b) "mitochondrial cytochrome oxidase I (COI) and ribosomal internal transcribed spacer 1 (ITS-1) sequences were analysed in 12 Romanian Bythinella populations. Phylogenetic relationships were inferred using maximum parsimony, maximum likelihood and Bayesian techniques. For COI, the Kimura two-parameter (K2P) distances and haplotype networks were computed. Two sympatric and four allopatric groups were distinguished. The K2P distances are similar to those for congeneric rissooids, so each of the six groups represents a species. Two are identified as Bythinella molcsanyi H. Wagner, 1941, and Bythinella dacica Grossu, 1946." The other four groups were ascribed to four new species. "The occurrence of six species, each with a low haplotype number and high interspecific differences between haplotypes, is explained by: (1) a relatively long history of *Bythinella* in the territory of a Pleistocene glacial refugium; (2) the discontinuous character of the northernmost refugium, promoting speciation, but local extinction and subsequent recolonization; (3) unstable, post-glacial microhabitat conditions; and (4) the fragmented distribution of Romanian Bythinella." (according to Falniowski et al., 2009 a, p. 2955). Thus, in Maramure, inclusively in the Romanian tributaries' basins of the Tisa River, up to the present three endemic species have been recognized, based on biomolecular, morpho-anatomical and biogeographical evidence, namely Bythinella molecanvi H. Wagner, 1941, Bythinella grossui Falniowski, Szarowska & Sîrbu, 2009, which occurs sympatrically with the former species, and Bythinella viseuiana Falniowski, Szarowska & Sîrbu, 2009. The molecular distinctness of the studied species is not reflected in their morphology, the morphological differences are poorly marked, their variability ranges overlapping. However, in *Bythinella* molecular differences are usually not well reflected in morphology, which confirms the morphostatic model of evolution, with numerous cryptic species within the genus (idem). There are still several samples of *Bythinella* from the whole region, which have to be checked out before they should be ascribed to the mentioned, and

possibly also to some other, new taxa. The authors of the present paper have sampled (1999 - 2007) spring-snails also from the Mara River Valley, in the Cheile T tarului narrows, in the Runcului Valley, from springs in the Dealul Herii hill, Roni oara river basin, tributary of the Iza River, than springs and brooks beneath the Prislop Pass, close to the Rodna Mountains, brook in the Culic Valley on the mountain slope, in the Nado a valley over S pân a, in the Morii valley over Bârsana and in the ible Mts. near Botiza. Future research will possibly bring new evidence regarding these spring-snails systematics and their evolutionary biology.

It should be noted that from the Ukrainean part of the Upper Tisa watershed (more precisely from Ugolsky forestry of the Karpatsky Reserve in Tyachev district), some related taxa were described, namely *Terrestribythinella baidashnikovi* Sitnokova, Starobogatov & V. Anistratenko 1992, *T. amphibiotica* V. Anistratenko 1995 and *T. carpathica* Sitnikova, Starobogatov & V. Anistratenko 1992. According to Sitnikova et al. (1992), these are terrestrial animals but conchologically resemble to *Bythinella*. In the Fauna Europaea checklist, the latter two are treated as the synonyms of the former taxon. It would be desirable to clarify its systematic relationship to Romanian *Bythinella* species and to delimit its range more precisely (including its possible occurrence in Romania).

Another problems regarding the hydrobiids is *Paladilhiopsis carpathica* Soós, 1940 which was described on the basis of one individual from a cave close to Hoverla (in Ukrainean) or Hovârla (in Romanian) Mountain, in Ukraine close to the border with Romania. It is a troglobiont aquatic species with uncertain systematical status, which has to be taxonomically investigated by means of biomolecular criteria in the future. Its presence in Romania is still possible, thus it is mentioned here, but not included in the check-list.

During the screening-type research accomplished by the international team in August 1995, A. Sárkány-Kiss (published in 1999) found along the Tisa river, except for the sampling stations placed close to the sources, on both Bila Tisa and Chorna Tisa, downstream to the Tereblia confluence, only the species Ancylus fluviatilis. This segment covers the Ukarinean sector, as well as the sector which marks the natural border between Romania and the former country. Some few other species, namely Radix labiata and Radix auricularia, were quoted by the same source form the Teresva tributary, and Radix labiata, Stagnicola palustris and Galba truncatula were found in the Tereblia tributary, in both cases near their confluences with the Tisa river, because they shelter habitats of stagnant waters and rich algal periphyton, due to nutrients enrichment from fertilizers used in mountains pastures (idem). A higher diversity of aquatic molluses species was found only beginning with the vicinity of Vinogradiv. The reduced diversity was explained by Sárkány-Kiss (1999) due "... first of all the steep slopes of the riverbed. The high speed of the stream results in strong erosion. For the same reason large quantities of boulders are carried by the river. From the sources of the river, down to (...) the Hungarian border, the riverbed consists of large sized boulders, which become more and more rounded going downstream". The mentiond author considers a high quality of the water in the upper Tisa River sector (idem). These features are in a broader sense valid for the whole area of interest, and explain the poor specific diversity (only 15 species of freshwater species). The mountainous landscape shape the riverscapes and limit the molluscan specific habitats.

According to the annual report of environmental quality state of the Maramure county agency (2010), in the upper Tisa river basin 329 km of running waters are monitorized. Most sectors lie within the I - II quality classes according to all parameters, but the â la (Cisla) tributary of the Vi eu River is qualified as III -IV because of the Cu, Zn and Mn contents, originating from the Bor a mining indutry. Below the flow of this tributary, the Vi eu River falls accordingly in a lower quality class, but downstream, at the level of the Bistra locality, due to natural cleaning processes, it recovers again.

Sîrbu et al. (2008) wrote: "Ancylus fluviatilis in some respect is witness of a certain rivers' and brooks' ecological state, and even when such kind of habitats are somehow organic loaded, it clearly proves a sound degree of oxygenation and self-cleaning capacity of the aquatic habitat. It's absence is equally significant, being the other side of the coin.(...) It's absence from a whole riverbed, as it is the case of â la River, supports a conclusion of severe debasement of river's system quality. Along the Vi eu River it is almost not to be found (as it was revealed by the researches done by I. and M. Sîrbu in 1999 and A. Curtean-B n duc in 2007), at least not downstream of Baia Bor a as far as Petrova, despite the fact that this river offers the specific conditions of its habitat. The remnant pollution caused by mining, related to heavy metals discharges, acidification, cianide spills etc., and other sources, are still the main causes of its absence. Although it is generally considered that the remnant pollution belongs to the past, its effects are still present, and will be also in the future a certain timespan". The natural, self-cleaning capacity of the Vi eu River was proved by several papers, like those published by Staicu et al. (1997), Curtean-B n duc (2008, which found A. fluviatilis in the Vi eu River almost in the lowest sector, namely in its final defile, downstream Petrova), and Sîrbu et al. (2008).

In the Romanian area of the Upper Tisa River Basin, most rivers' ecological systems are of high quality in their upper sectors, but prove certain effects in their middle and lower sectors, due to human impact sources. The main threats and problems are linked to: mining and other industrial wastewater discharges, enforced deforestation, saw mills wastes, household wastes and discharges, improper hydrotechnical works, and others.

CONCLUSIONS

In the Romanian tributaries of the Upper Tisa River, 16 species of freshwater molluscs were identified, among them three are endemic taxa: *Bythinella molcsanyi, Bythinella grossui* and *Bythinella viseuiana*. The possible presence of some other new taxa belonging to this group (new taxa of *Bythinella* or *Paladilhiopsis carpathica*) has still to be investigated. 13 species are gastropods and three bivalves (clams). The reduced number and specific composition is due to the landscapes' characteristics: mostly a mountain region, with steep slopes and fast-flowing waters, hig seasonal ranges of waterlevels, coarse unstable substratum etc., while another reason is that the largest part of the region, and most waters, were not yet researched as far as molluscs are concerned. Human impact is also a limiting factor, especially linked to mining industry as well as other wastewater discharges, however the rivers from this area prove a certain self-cleaning capacity.

REFERENCES

- 1. Araujo, R., 2011 Fauna Europaea: Mollusca, Bivalvia. Fauna Europaea version 2.4, http://www.faunaeur.org (Accessed, January 2012).
- 2. Bank, R., 2011 Fauna Europaea: Mollusca, Gastropoda. Fauna Europaea version 2.4, http://www.faunaeur.org (Accessed, January 2012)
- 3. Bába K, 1997 Ein Beitrag zur Molluskenfauna des Rozsály-Berges (Gutin-Gebirge). *Malakológiai Tájékoztató*, 16: 51-55.
- 4. Benke, M., Brändle, M., Albrecht, C., Wilke, T., 2009 Pleistocene phylogeography and phylogenetic concordance in cold-adapted spring snails (Bythinella spp.). *Molecular Ecology*, 18: 890-903.
- Bielz, A. E., 1867 Fauna der Land- und Süsswasser-Mollusken Siebenbürgens. Zweite Auflage, Comissions-Verlag v. Filtsch, Hermannstadt.
- 6. Curtean-B n duc, A., 2008 Vi eu River and some tributaries ecological assessment based on macroinvertebrate communities (Maramure, Romania). *Transylv. Rev. Syst. Ecol. Res., The Maramureş Mountains Nature Park,* 5: 165-182.

- Falniowski, A., Szarowska, M., Sîrbu, I., 2009 a *Bythinella* Moquin-Tandon, 1856 (Gastropoda: Rissooidea: Bythinellidae) in Romania: species richness in a glacial refugium. *Journal of Natural History*, 43 (45 - 48: 2955-2973.
- Falniowski, A., Szarowska, M., Sîrbu, I., 2009 b *Bythinella* Moquin-Tandon, 1856 (Gastropoda: Rissooidea: Bythinellidae) in Romania: its morphology, with description of four new species. *Folia Malacologica, Poznan*, 17 (1): 33-48.
- 9. Fehér, Z., Trif, C., Varga, A., 2008 A Malaco-faunistical study of Maramure, Romania, with some taxonomical and conservation notes. *Studia Universitatis "Vasile Goldiş", Seria Ştiinţele Vieţii (Life Sciences Series), Vasile Goldiş University Press,* 18, suppl.: 153-165.
- 10. Frivaldszky, J., 1871 Adatok Máramaros vármegye faunájahoz. Magy. Tud. Akad. Mathematikai Természettudomanyi Közlemények, IX (5): 182 232.
- 11. Gheoca, V., 2010 Terrestrial Gastropod fauna of the Repede River valley in the Rodna Mountains National Park (Transylvania-Maramure, Romania). *Transylv. Rev. Syst. Ecol. Res., The Rodna Mountains National Park*, 9: 113-122.
- 12. Glöer, P., Sîrbu, I., 2006 Freshwater molluscs species, new for the Romanian fauna. *Heldia*, 6 (3/4), *München*, 207 220.
- Glöer, P., Georgiev, D., 2011 Bulgaria, a hot spot of Biodiversity (Gastropoda: Rissooidea)?. Journal of Conchology, 40 (5): 489-504.
- Grossu, A.V., 1986 Gastropoda Romaniae, 1; I. Caracterele generale, istoricul i biologia gastropodelor; II. Subclasa Prosobranchia i Opistobranchia. Ed. Litera, Bucure ti.
- Grossu, A.V., 1987 Gastropoda Romaniae, 2; Subclasa Pulmonata, I. Ordo Basommatophora, II. Ordo Stylommatophora (Suprafamiliile Succinacea, Cochlicopacea, Pupillacea), Ed. Litera, Bucure ti.
- Kimakowicz, M.v., 1883-1884 Beitrag zur Molluskenfauna Siebenbürgens. Verhandlungen und Mitteilungen der Siebenbürgischen Vereins für Naturwissenschaften in Hermannstadt, 33-34: 13-83, 57-116.
- 17. Murányi, D., 2008 Collecting sites of the Hungarian Natural History Museum in Maramure, Romania, between 2004 and 2008. *Studia Universitatis "Vasile Goldiş", Seria Ştiinţele Vieţii* (*Life Sciences Series*), Vasile Goldiş University Press, 18, suppl.: 117-127.
- 18. Popa, O.P., Popa, L.O., Pisic, E.I., 2006 Preliminary data of the terrestrial Gastropods fauna of Maramure Mountains and surrounding area. *Bruckenthal, Acta Musei*, I (3): 89 93.
- Sárkány-Kiss, A., 1999 A study of aquatic molluscs in the Upper Tisa. In, *The Upper Tisa Valley*, *Tiscia Monograph Series*, Szeged: 409 - 412.
- 20. Sîrbu, I., Benedek, A. M., 2004 *The genus Pisidium* C. Pfeiffer 1821 (Bivalvia: Sphaeriidae: Pisidiinae) in the Romanian Inner Carpathian Basin. *Trav. Mus. Nat. Hist. natl. "Grigore Antipa" Bucharest,* XLVII: 7 21.
- Sîrbu, I., Gheoca, V., Sîrbu, M., 2008 Data on aquatic and hygrophilous Molluscs from Maramure Mountains Nature Park (Romania). *Transylv. Rev. Syst. Ecol. Res., The Maramureş Mountains Nature Park*, 5: 21-28.
- 22. Sîrbu, 2010 Freshwater mollusca from Romania in the collections of the Natural History Museum of Sibiu. *Bruckenthal, Acta Musei,* V. 3: 555-564.
- Sitnikova, T.Ya., Starobogatov, Ya.I., Anistratenko, V.V., 1992 Anatomy and taxonomic position of some small Pectinibranchia (Mollusca, Gastropoda) of European fauna. *Vestnik Zoologii*, No. 6: 3-12.
- 24. Soós, L., 1943 A Kárpát-medence Mollusca-faunája. Magyarország Természetrajza I. Hungarian Academy of Sciences, Budapest.
- 25. Staicu, G., B n duc, D., G Idean, N., 1998 The structure of some benthic macroinvertebrates and fishes communities in the Vi eu watershed, Maramure , Romania. *Trav. Mus. natl. Hist. nat. "Grigore Antipa", Bucharest,* XL: 587 608.
- 26. Ujvári, I., 1972 Geografia apelor României. Ed. tiin ific , Bucure ti: 226 243.
- Wagner J, 1941 A Gutin-hegység Mollusca faunájának alapvetése [Die Grundlage der Weichtierfauna des Gutin-Gebirges]. Állattani Közlemények, 38: 197–210.

DATA ON TERRESTRIAL GASTROPODS FROM THE VI EU RIVER BASIN (UPPER TISSA RIVER BASIN, ROMANIA)

Voichița GHEOCA *

* Lucian Blaga University of Sibiu, Faculty of Sciences, Department of Ecology and Environment Protection, Sibiu, Dr. Ioan Ra iu Street 5-7, Sibiu County, Romania, RO-550012, vgheoca@yahoo.com

KEYWORDS: Romania, Maramure , Vi eu River basin, Upper Tisa, terrestrial gastropods.

ABSTRACT

The paper presents some data on terrestrial gastropod fauna from the Vi eu River (Upper Tisa, Romania). The biological material was collected from eight sampling points located in the subcarpathian area of Tisa, Vi eu, Bistra, Frumu eaua, and Ruscova river valleys. Samplings were made between 2008-2010. 53 land snail species were identified, belonging to 18 families. The terrestrial gastropod fauna in the investigated area is dominated by Oxychilidae (10 species) and Clausiliidae (10 species). Among the most common species are *Punctum pygmaeum, Ruthenica filograna, Oxychilus orientalis, Fruticicola fruticum, Perforatela dibothryon, Monachoides vicinus, Faustina faustina, Helix pomatia.* Two endemic (*Oxychilus orientalis, Schystophallus oscari*) and five Carpathian (*Macrogastra tumida, Vestia gulo, Vestia turgida, Carpathica calophana, Perforatella dibothryon*) species were found. We highlight the importance of riparian habitats in the dispersion of terrestrial gastropod species.

R SUM : Considération sur la faune de gastropodes terrestres du bassin de la Rivière Vi eu (Tissa supérieure, Roumanie).

L'article présente certaines aspectes de la faune des gastropodes terrestres de la Tisza supérieure. Le matériel provient des huit points de prélèvement situés dans les collines des Carpates dans les vallées des rivières Tisza, Vi eu, Bistra, Frumu eaua et Ruscova. Les prélèvement ont été réalises entre 2008-2010. Apres l'analyse du matériel ont été identifiés 53 espèces de gastropodes terrestres, appartenant à 18 familles. La faune de gastropodes terrestres dans la région est dominée par Oxychilidae (10 espèces) et Clausiliidae (10 espèces). Parmi les espèces les plus communes sont *Punctum pygmaeum, Ruthenica filograna, Oxychilus orientalis, Fruticicola fruticum, Perforatela dibothryon, Monachoides vicinus, Faustina faustina, Helix pomatia.* Deux espèces endémiques (*Oxychilus orientalis, Schystophallus oscari*) et cinq carpatiques (*Macrogastra tumida, Vestia gulo, Vestia turgida, Carpathica calophana, Perforatella dibothryon*) ont été identifiées. On souligne l'importance des habitâtes riveraine pour la dispersion des espèces de gastropodes terrestres.

REZUMAT: Consideratii privind gastropodele terestre din Bazinul Vi eului (Tisa superioar , România).

Lucrarea prezint aspecte ale faunei de gastropode terestre din bazinul Tisei superioare. Materialul analizat provine din opt puncte de colectare localizate în zona dealurilor subcarpatice pe v ile râurilor Tisa, Vi eu, Bistra, Frumu eaua i Ruscova, colect rile fiind realizate în intervalul 2008-2010. În urma analizei materialului au fost identificate 53 de specii de gastropode terestre, apar inând la 18 familii. Fauna de gastropode terestre din zona

investigat este dominat de c tre Oxychiliidae (10 specii) i Clausiliidae (10 specii). Dintre cele mai comune specii men ion m *Punctum pygmaeum, Ruthenica filograna, Oxychilus orientalis, Fruticicola fruticum, Perforatela dibothryon, Monachoides vicinus, Faustina faustina, Helix pomatia.* Dou specii sunt endemice *Oxychilus orientalis i Schystophallus oscari*, iar cinci carpatice *Macrogastra tumida, Vestia gulo, Vestia turgida, Carpathica calophana, Perforatella dibothryon.* Subliniem importan a conserv rii habitatelor ripariene în dispersia speciilor de gastropode terestre.

INTRODUCTION

The Vi eu River is one of the main tributaries of Upper Tisa, and a significant part of its course is located in Maramure Mountains Nature Park. Vi eu River streams from Rodna Mountains and flows after 80 km in Upper Tisa. The area is featured by beach and mixed forests. Earlier reports about the land snails of this area were made by E.A. Bielz (1867), M v. Kimakowicz (1883, 1890, 1894), Frivaldszky (1871), Al. V. Grossu (1981, 1983, 1987). Recent studies in the area have been achieved by Andrei (1997), Popa et al. (2006), Fehér et al. (2008), Gheoca et al. (2008), Sîrbu et al. (2008), V. Gheoca (2010), Cameron et al. (2011). These studies cover some areas of Maramure Mountains, or are part of a larger study regarding the Carpathians. The present study focuses of the land snail fauna of subcarpathian area of Vi eu River basin.

MATERIAL AND METHODS

Samples were taken from eight sampling points, located in forests of the subcarpathian area, at altitudes ranging from 380 to 650 m. The sampling points are represented in the figure number 1.

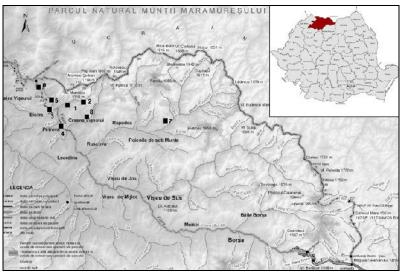


Fig. 1. The location of sampling points. (map source: Administration of Maramure Mountains Nature Park, modified).

Qualitative samples were taken. All the living snails and fresh shells were considered. The biologic material was identified using Grossu (1981, 1983, 1987). The results were used to build the list of land snail species. Nomenclature follows Fauna Europaea v. 2.4 (Bank, 2011).

RESULTS AND DISCUSSIONS

A number of 59 land snails species belonging to 19 families were recorded in the area, as shown in table 1.

Table 1. The distribution in the area, ecolgy, and zoogeography of the terrestrial gastropods of Vi eu River bassin. Abbreviation: data source (recently recorded species in Maramure Mountains): C: Cameron et al, 2011, G: Gheoca et al, 2008, S: Sîrbu et al, 2008, F: Fehér et al, 2008; OR – original data; humidity preferences: H – hygrophylous, MH – mesohygrophylous, M – mesophylous.

species	sampling stations	date source	hum. pref.	ogeo- ophy
ACICULIDAE (3)	stations	source	prei.	ipny
Acicula parcelineata (Clessin, 1911)	1,5	С	M.	Eur.
Platyla polita (W. Hartmann, 1840)	1,5,7	C, OR	M.	ropean
<i>Platyla perpusilla</i> (Reinhardt, 1880)	1,2,7	C, OK	M	bend.
CARYCHIIDAE (1)	1,2,7	C	141	Jenia.
Carychium tridentatum (Risso, 1826)	1,2,3, 5,7,8	C, OR	Н	ropean
SUCCINEIDAE (1)	1,2,0, 0,7,0	0,011		.op u
Succinea putris (Linnaeus, 1758)	7,3	C,S,OR	Н	ropean
COCHLICOPIDAE (1)	- ,-	- ,- , -		.1
Cochlicopa lubrica (O. F. Müller, 1774)	3,8	C,G,	Н	larctic
VALLONIIDAE (3)				
Vallonia costata (O.F. Müller, 1774)	3	G, OR	MH	larctic
Vallonia excentrica Sterki, 1893	3	G, OR	Μ	larctic
Acanthinula aculeata (O. F. Müller, 1774)	2,3,4,5,7	C,G, OR	M.	ropean
GASTRODONTIDAE (1)				
Zonitoides nitidus (O. F. Müller, 1774)	3	S, OR	MH	larctic
VERTIGINIDAE (4)				
Truncatellina cylindrica (A. Férussac, 1807)	1,2	С	M.	ropean
Vertigo pusilla O.F. Müller, 1774	1,2,6,8	С	MH	European
Vertigo alpestris Adler, 1838.	1	С	Μ	European
Vertigo pygmaea (Draparnaud, 1801)	3	G, OR	Μ	larctic
PUNCTIDAE (1)				
Punctum pygmaeum (Draparnaud, 1801)	1,2,3,5,6,7,8	C,G, OR	М	ropean
CLAUSILIIDAE (10)				
Cochlodina laminata (Montagu, 1803)	1,2,5,6	C,F	MH.	ropean
Cochlodina orthostoma (Menke, 1828)	1,2,4,5,7,8	C,G,F, OR	MH	ropean
Ruthenica filograna (Rossmässler, 1836)	1,2,4,5,6,7,8	C,G, OR	MH	Eur.
Macrogastra tumida (Rossmässler, 1836)	7	C	MH	rpathic
Macrogastra borealis (Boettger, 1878)	7	F	MH	E Eur.
Clausilia dubia Draparnaud, 1805	1	C	MH	ropean
		e		-
0		, , ,		1
Bulgarica (Strigilecula) cana (Held, 1836)	1,4,5	C,G, OR	М	N. Eur.
Balea stabilis (L. Pfeiffer, 1847) Vestia gulo (E.A. Bielz, 1859) Vestia turgida (Rossmässler, 1836) Bulgarica (Strigilecula) cana (Held, 1836)	1,2,5,6,7,8 1,5 2,3,7,8 1,4,5	C,F C C,G,F, OR C,G, OR	MH MH MH M	ropean rpathic rpathic N. Eur.

ARIONIDAE (2)				
Arion (Mesarion) subfuscus Draparnaud 1805	1,2,4	F	MH	ean
Arion (Carinarion) circumscriptus Johnston	2,4,7,8	F	MH	W. Eur.
1828				
VITRINIDAE (2)				
Vitrina pellucida (O. F. Müller, 1774)	7	С	Μ	larctic.
Semilimax semilimax (Ferussac, 1802)	2,5,7	С	Н	oCarp.
PRISTILOMATIDAE (2)				-
Vitrea transsylvanica (Clessin, 1877)	1,2,6,7,8	С	MH	E Eur.
Vitrea diaphana (Studer, 1820)	2,5,6,7,8	C,F	MH	ropean
OXYCHILIDAE (10)				1
Nesovitrea hammonis (Ström, 1765)	1,7	С	М	earctic
Aegopinella pura (Alder, 1830).	2,5,6,7	C	М	ropean
Aegopinella minor (Stabile, 1864)	2,5,6	Ċ,F	Μ	S Eur.
Aegopinella epipedostoma (Fagot, 1879)	2,3,5,7,8	C,G	Н	opean
Oxychilus glaber (Rossmässler, 1835)	3	OR	MH	ropean
Oxychilus depressus (Sterki, 1880)	2,5,7,8	C	MH	-
Oxychilus orientalis (Clessin, 1877)	1,2,3,5,6,7,8	C,G, OR	.M	Endemic
Oxychilus draparnaudi (Beck, 1837)	3	OR	H.	W Eur.
Schystophallus oscari (Kimakowicz, 1883)	8	C, OR	MH	demic
<i>Carpathica calophana</i> (Westerlund, 1881)	1,5,6	C, OK C,F	MH	rpathic
LIMACIDAE (3)	1,5,0	C,F	МП	paulie
<i>Lehmannia marginata</i> (Muller, 1774)	7	F, OR	MH	W Eur.
9 1 1	•			
Limax cinereoniger Wolf, 1803	1,2,7,8	OR	MH	ropean
Bielzia coerulans (M. Bielz, 1851)	1,4,7,8	OR	MH	E Eur.
AGRIOLOMACIDAE (2)	7	Б	MIT	4: -
Deroceras laeve (Muller, 1774)	7	F	MH	earctic
Deroceras moldavicum (Grossu&Lupu, 1961)	7	F	MH	pathic
EUCONULIDAE (1) Γ (2) Γ M ²² (1) Γ (2) Γ (1)	4	OD	MIT	1
<i>Euconulus fulvus</i> (O. F. Müller, 1774)	4	OR	MH.	larctic
BRADYBAENIDAE (1)		<i></i>		
Fruticicola fruticum (O. F. Müller, 1774)	1,2,3,4,5,6,7	C,G, OR	MH.	earctic
HYGROMIIDAE (6)	,8			
Euomphalia strigella Draparnaud, 1801	2	С	Μ	ropean
Lozekia transsylvanica (Westerlund, 1876)	5,7	С	MH.	European
Perforatella dibothrion (M.v.Kimakowicz,	1,2,3,5,6,7,8	C,G,OR	MH	Carpathic
1884)				
Monachoides vicinus (Rossmässler, 1842)	1,2,3,5,6,7,8	C,G	M.	Eur.
Petasina bielzi (E.A.Bielz, 1859)	5,6,7	С	MH	N Eur
Trochulus sericeus (Draparnaud, 1801)	4	OR	MH	W Eur
HELICIDAE (5)				
Isognomostoma isognomostomos	1,2,5,6,7,8	С	Μ	ropean.
(Schröter, 1784)				
Drobacia banatica (Rossmässler, 1838)	1,2,3,5,7	C,G	Μ	E Eur.
Faustina faustina (Rossmässler, 1835)	1,2,3,5,6,7,8	C,G	Μ	E Eur.
Cepaea vindobonensis (Pfeiffer, 1828)	3,5	C	М	E Eur.
Helix pomatia Linnaeus, 1758	1,2,3,5,6,7,8	C,G	M.	ropean

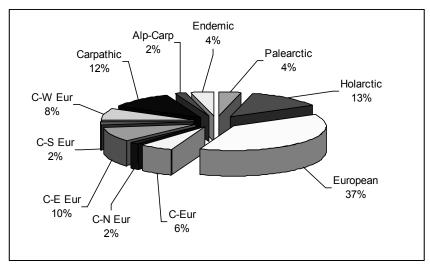


Figure 2: The zoogeographical structure of land snail fauna from Vi eu River Basin.

Among the most wide spread species are *Punctum pygmaeum*, *Ruthenica filograna*, *Oxychilus orientalis*, *Fruticicola fruticum*, *Perforatela dibothryon*, *Monachoides vicinus*, *Faustina faustina*, *Helix pomatia*, found in six to eight sampling points. Meanwhile Vallonia costata, V. excentrica, Zonitoides nitidus, Vertigo alpestris, V. pygmaea, Vitrina pellucida, Oxychilus oscari, O. draparnaudi, Lehmannia marginata, Deroceras laeve, Euomphalia strigella were present in only one sampling station. Twelve percent of recorded species are Carpathian, two species are endemic, Oxychilus orientalis and Schystophallus oscari, and one subendemic, *Platyla perpusilla*. We underline the presence of *Drobacia banatica*, species from Habitat Directive Annex II. Its populations in this area are very important for the species' conservation at its distribution limit in Romania

CONCLUSIONS

The presence of endemic, subendemic and of European importance species emphasizes the importance of land snails' conservation in the area.

The Tisa River contributes to the dissemination of the land snail species. In this context, Déli and Sümegi (1999) indicate the presence of mountain species as *Vitrea diaphana, Bielzia coerulans, Ruthenica filograna, Balea biplicata Aegopinella minor, Cochlodina laminata, Clausilia pumila, Monachoides vicinus* in some spots of the Hungarian Szatmár-Bereg Plain. They conclude that the structure of this region's land snail fauna is due to the connection with the subcarpathic region ensured by Tisa River. Another notable presence is that of *Drobacia banatica* in the Tisa floodplain near Tiszabecs, considered the most important population of *D. banatica* from Hungary (Fintha et al, 1993, Szabó and Fintha, 1999), highlighting the importance of Tisa River for the distribution of land snail species.

The conservation of riparian habitats is crucial for the contribution of rivers to land snail distribution. Due to the relative lack of mobility of this species, they cannot easily escape a disturbance in their environment and presumably are slow to recolonize disturbed sites. Thus, the terrestrial gastropod fauna of a site may be expected to reflect the disturbance history of this site (Strayer et al, 1985).

REFERENCES

- 1. Andrei G., 1997 Some data concerning Helicigona Risso, 1826 (Gastropoda, Helicidae, Campylaeinae) from Rodna Mountains, Maramure (Romania), *Travaux du Muséum National d'Histoire Naturelle "Grigore Antipa"*, 37, 43-54.
- Bank R. A., 2011 Fauna Europaea: Mollusca, Gastropoda. Fauna Europaea. Version 2.4, http://faunaeur.org (accessed 20.X.2011)
- 3. Bielz A. E., 1867 Fauna der Land und Süsswasser Mollusken Siebenbürgens. Zweite Aufl., Comissions-Verlag v. Filtsch, Hermannstadt. (in German)
- 4. Cameron R. A. D., Pokryszko B. M., Horsak M., Sîrbu I. and Gheoca V., 2011 Forest snail faunas from Transylvania (Romania) and their relationship to the faunas of Central and Northern Europe, *Biological Journal of the Linnean Society*, 104, 2, 471–479.
- 5. Déli T. and Sümegi P., 1999 Biogeographical characterisation of Szatmár-Bereg plain based on the mollusc fauna, *Tiscia Monograph Series*, *The Upper Tisa Valley*, Hammar and Sarkany (eds.), pp. 471-477.
- Fehér Z., Trif C. and Varga A., 2008 A Malaco-faunistical Study of Maramure, Romania, with some taxonomical and conservation notes, *Studia Universitatis "Vasile Goldiş"*, Seria tiin ele Vie ii (Life Sciences Series), 18, suppl., 2008.
- 7. Fintha I., Sümegi P. and Szilágyi G. 1993 A new biotope of *Chilostoma banaticum* (Rossmässler 1838) in Hungary and its nature conservation aspects, *Malakológiai Tájékoztató*, 12: 29-33.
- 8. Frivaldszky J, 1871 Adatok Máramaros vármegye faunájához, *Mathematikai és Természettudományi Értesít.*, 9, 183-232, (in Hungarian).
- Gheoca V., M. Sîrbu and Sîrbu I., 2008 Data concerning the terrestrial gastropod fauna of the Maramure Mountains Nature Park (Maramure, Romania), *Transylvanian Review of Systematical and Ecological Research, The Maramureş Mountains Nature Park*, B n duc et al. (eds.), 4, 53-58.
- 10. Grossu A. V., 1981 Gastropoda Romaniae. 3, Ordo Stylommatophora: Suprafamiliile Clausiliacea i Achatinacea, Bucure ti. (in Romanian)
- Grossu A. V., 1983 Gastropoda Romaniae, 4, Ordo Stylommatophora, Suprafamiliile: Arionacea, Zonitacea, Ariophantacea i Helicacea, Edit. Litera, Bucure ti. (in Romanian)
- Grossu A. V., 1987 Gastropoda Romaniae. 2, Subclasa Pulmonata, Ord. Basommatophora i Ord. Stylommatophora: Suprafam. Succineacea, Cochlicopacea, Pupillacea, Edit. Litera, Bucure ti. (in Romanian)
- Kimakowicz M., 1883-1884 Beitrag zur Molluskenfauna Siebenbürgens. Verhandlungen und Mitteilungen der Siebenbürgischer Vereins für Naturwissenschaften zu Hermannstadt, 33: 13-83, 34: 57-116. (in German)
- Kimakowicz M., 1890 Beitrag zur Molluskenfauna Siebenbürgens. II Nachtrag, Verhandlungen und Mitteilungen der Siebenbürgischer Vereins für Naturwissenschaften zu Hermannstadt, 40: 1 - 113. (in German)
- 15. Kimakowicz M., 1894 Prodromus zu eine Monographie des Clausilia subgenus Alopia H. et A. Adams. Beitrag zur Mollusken-Fauna Siebenbürgens. III, *Verhandlungen und Mitteilungen der Siebenbürgischer Vereins für Naturwissenschaften zu Hermannstadt*, 48: 19-58. (in German)
- 16. Popa O. P., Popa L. O. and Pisica E. I., 2006 Preliminary data on the terrestrial gastropods fauna of Maramure Mountains and surrounding areas. *Brukenthal Acta Musei*, 1, 89-93.
- 17. Sîrbu I., Gheoca V. and Sîrbu M., 2008 Data on aquatic and hygrophilous molluscs from the Maramure Mountains Nature Park (Maramure, Romania), *Transylvanian Review of Systematical and Ecological Research, The Maramureş Mountains Nature Park*, B n duc et al. (eds.), 4, 45-52.
- Szabó A. and Fintha I. 1999 The third and most significant record of Chilostoma banatica (Rossmässler, 1838) / = Helicigona banatica/ in Hungary (Tiszabecs) flood plain of River Tisza. *Tiscia monograph series*, Sárkány-Kiss and Hamar (eds.), 4: 479-480.
- 19. Streyer D., Plechner S., Hamburg S. and Nodvin C., 1986 The effect of forest disturbance on land gastropods communities in New England, *Canadia Journal of Zoology*, 64: 2094-2098.

ECOGEOGRAPHIC STRUCTURE OF THE MOTH FAUNA (LEPIDOPTERA, DREPANOIDEA, BOMBYCOIDEA, NOCTUOIDEA) IN UPPER TISA RIVER BASIN AND ADJACENT AREAS (UKRAINE)

Yurii KANARSKYI *, Yurii GERYAK ** and Eugeny LYASHENKO ***

* Institute of Ecology of the Carpathians NAS of Ukraine, 4 Kozelnytska st., Lviv, 79026 Ukraine, ykanarsky@gmail.com

** State Museum of Natural History NAS of Ukraine, 18 Teatralna st., Lviv, 79008 Ukraine, entomobelka@ukr.net

*** Carpathian Biosphere Reserve, 1 Krasne Pleso st., Rakhiv, 88000 Ukraine, lyashenko@meta.ua

KEYWORDS: moth fauna, Upper Tisa River Basin, ecogeographic complexes, habitat groups, biogeography and environment.

ABSTRACT

The results of investigations of the moth fauna in Upper Tisa River Basin as well as some adjacent districts of Czornohora Mts and Transcarpathian Lowland (Ukraine) are given. The research was carrying out during 2007–2010 at 12 investigation points situated in all principal vertical vegetation belts of East Carpathians, within elevation profile from 170 to 1850 m altitudes. There is totally 534 species of *Drepanoidea, Bombycoidea* and *Noctuoidea* found in the area. The analysis of its ecogeographic structure is given and general regularities of species distribution through vegetation belts are determined. There are some variations of species distribution caused by local environmental conditions, mountain biogeographic barriers or inversions revealed and discussed.

RÉSUMÉ: La structure échographique de la faune des hétérocères (Lepidoptera, Drepanoidea, Bombycoidea et Noctuoidea) dans le basin supérieur de la Tisza et des régions avoisinantes (Ukraine).

Sont présentés les résultats des investigations sur la faune des hétérocères du bassin supérieur de la Tisza ainsi que dans quelques-uns des départements avoisinants des Montagnes de Czornohora et de la dépression Transcarpatique (Ukraine). La recherche a été effectuée pendant la période de 2007–2010 sur 12 stations de recherche situées dans les principales étages de végétation des Carpates Orientaux, entre 170 et 1850 m altitude. Nous avons identifie un total de 534 espèces de of *Drepanoidea, Bombycoidea* et *Noctuoidea* dans la zone étudiée. L'analyse de sa structure écogéographique y est présentée ainsi que les modèles de distribution générale de l'espèce dans les étages de vegetation investiguées. Les quelques variations dans la distribution de l'espèce causées par les conditions environnementales locales, par les barrières biogéographiques montagneuses ou par les inversions identifiées sont présentées et discutées.

REZUMAT: Structura ecogeografic a faunei de molii (Lepidoptera: Drepanoidea, Bombycoidea, Noctuoidea) din bazinul superior al Tisei i arealele adiacente (Ucraina).

Rezultatele investiga iilor faunei de molii din bazinul superior al Tisei i din câteva districte adiacente din Mun ii Czornohora i din Depresiunea Transcarpatic (Ucraina) sunt

prezentate. Cercet rile au fost efectuate în perioada 2007-2012 în 12 puncte de investigare situate în toate principalele centuri de vegeta ie vertical din Carpa ii de Est, în interiorul profilului de altitudine dintre 170 i 1850 m. În total, 534 de specii de *Drepanoidea, Bombycoidea* i *Noctuoidea* au fost g site în zon . Analiza structurii ecogeografice este oferit i tiparele de distribu ie a speciilor în raport cu centurile de vegeta ie sunt determinate. Pot fi identificate anumite varia ii în distribu ia speciilor cauzate de condi ii de mediu locale, bariere biogeografice montane sau inversiuni, care au fost prezentate i discutate.

INTRODUCTION

Superfamily *Noctuoidea* together with much lesser by taxonomical size *Bombycoidea* and *Drepanoidea* is rather well outlined in systematical and ecological aspects *Lepidoptera* group with principally night activity of imago. The group's representatives have a considerable share or predominate in *Lepidoptera* communities by species diversity, number and biomass in almost all world biogeographic regions, as well as in European Nemoral region (Kryzhanovskii, 2002). They are playing great role as herbivores consumers and pollinators, as well as important forage source for numerous insectivores (bats, birds etc.). There are many moth species might cause a serious damage for forestry or agriculture, but there is great number of the rare, threatened and narrow-spread species, which could be good indicators of ecological conditions of natural ecosystems.

High species diversity both with considerable biogeographic and ecological differentiation of the moth fauna allow to use it as a subject of ecological and biogeographic research in the aim to determine regularities of distribution of the living organisms in dependence on environmental conditions of natural landscapes. The Upper Tisa Basin is perfect range for such research because it presents almost of all vertical vegetation belts of Carpathians – from lowland oak woodland up to alpine tundra, and it situated on the distribution limits for many species of Boreal or Mediterranean origin.

MATERIAL AND METHODS

The field research were carrying out during 2007–2010 at 12 investigation points situated (with the single exception) in Ukrainian part of Tisa River Basin and Transcarpathian administrative region. There are 8 points situated within Upper Tisa Basin, above "Khust Gates". The Pozhezhevska point situated near watershed of Tisa and Prut river basins at the border of Transcarpathian and Ivano-Frankivsk regions, and another 3 points (Beregszasz, Akli Hegy, Czorna Hora) belong to Transcarpathian chain of volcanic hills. All investigation points offer the profile through vertical vegetation belts from the lowland up to highest mountain massifs of Ukrainian Carpathians (Czornohora, Marmarosh or Maramures Mts) (Table 1).

	eographical situation	U		
POINT	COORDINATES	ALTITUDE,	LANDSCAPE	VEGETATION
		m	DISTRICT	BELT*
Beregszasz	48 ⁰ 11.04' N	192	Transcarpathian	Querceta roboris
	22 ⁰ 40.88' E		Lowland	/ petraeae
Akli Hegy	48 [°] 01.02' N	187	Transcarpathian	Querceta roboris
	23 ⁰ 03.57' E		Lowland	/ petraeae
Czorna Hora	48 [°] 08.24' N	232	Volcanic Range	Querceta roboris
	23 ⁰ 04.09' E			/ petraeae

Table 1: Geographical situation of investigation points

Kireshi	48 ⁰ 10.68' N	171	Upper Tisa	Querceta roboris
	23 ⁰ 20.96' E		Depression	/ petraeae
Mala Uholka	48 ⁰ 15.24' N	424	Polonyna Range	Fageta
	23 [°] 37.37' E			sylvaticae
Kuzij	47 ⁰ 56.16' N	380	Marmarosh Mts	Querceto-Fageta
	24 ⁰ 06.19' E			
Rakhiv	48 ⁰ 01.56' N	430	Marmarosh Mts	Fageta
	24 ⁰ 10.03' E			sylvaticae
Keveliv	48 ⁰ 11.57' N	585	Svydovets Mts	Fageta
	24 ⁰ 18.00' E		Czornohora Mts	sylvaticae
Ust-Hoverla	48 ⁰ 04.06' N	650	Czornohora Mts	Abieto-Fageta
	24 ⁰ 27.24' E			Fageto-Abieta
Czorna Tysa	48 ⁰ 18.20' N	780	Svydovets Mts	Fageto-Abieto-
	24 ⁰ 16.87' E		Gorgany Mts	Piceeta
Pozhezhevska	48 ⁰ 09.26' N	1430	Czornohora Mts	Piceeta abietis
	24 ⁰ 32.07' E			Pineta mugi
Pip Ivan	47 ⁰ 55.96' N	1600	Marmarosh Mts	Prata subalpina
	24 ⁰ 19.39' E	1850		Prata alpina

* (Stoyko, 2009)

The principal part of field research carried out on the territory of Carpathian Biosphere Reserve (CBR) by the framework of scientific cooperation between CBR and Institute of Ecology of the Carpathians NAS of Ukraine (IEC), State Museum of Natural History NAS of Ukraine.

The results of research were publishing partially in preceding works (Geryak, Bidychak, 2009; Geryak, Kanarskyi, 2008; Lyashenko, 2009ab). The principal part of original materials concerning present and former occurrence of *Noctuoidea* species within Transcarpathian region as well as references analysis of these data are published in recent faunal work (Geryak, 2010). The aim of present work is to generalize obtained during research time data concerning *recent* regional moth fauna and to consider it from environmental point of view. However, this work contains some unpublished before original data concerning distribution of the moth species through investigated area.

The materials were collecting by standard for the taxonomical group methods (Novak, 1969). The basic collecting method for night active moths was night catching by means of daylight lamps with a share of UV-eradiation in the spectrum (BML250W, BML400W). There were stationary light traps mounted at 6 points on CBR territory (Kireshi, Mala Uholka, Kuzij, Rakhiv (Central Office), Ust-Hoverla) as well as at vicinities of Beregovo (Beregszasz). The traps were working each night during whole vegetation season, and the principal part of materials was collecting there. In the sites Czorna Hora, Akli Hegy, Czorna Tysa as well as in high mountains (Pip Ivan, Pozhezhevska), where stationary traps were unavailable, periodic collecting was carried out with mobile light traps or screen. At the day time moths were collecting by butterfly-net. Also visual observations upon *Lepidoptera* both with collecting of preimaginal stages were pursuing near by investigation points immediately.

The identification and systematic processing of the materials made using modern sources (Carter et al., 1987; Fibiger, 1990, 1993, 1997; Fibiger, Hacker, 2004, 2007; Fibiger et al., 2009, 2010; Goater et al., 2003; Hacker et al., 2002; Macek et al., 2007, 2008; Nowacki,

1998; Ronkay, 1994, 1995; Zilli et al., 2005). There are genitalia preparations produced and investigated for doublet species.

The concept of ecogeographic complex applied in the way to following interpretation of the materials. According to some biogeographic surveys concerning Palaearctic insect fauna (Emelyanov, 1974; Kryzhanovskii, 2002) it looks to be worth to distinguish 9 ecogeographic complexes (ECs) in the regional fauna of *Lepidoptera*.

Alpine (A): contains the species with disjunctive Alpine or Arctic-Alpine distribution ranges restricted to higher altitude levels of European mountain regions above the tree line.

Boreal (B): the species with the principal part of ranges coincided with Eurasian taiga zone (or Euro-Siberian Boreal biogeographic region) and which are not penetrating generally outside southern limits of temperate forest zone.

Boreomontane (BM): the species attracted to higher mountainous regions of Europe and might less or more widely distributed in Boreal taiga zone of Eurasia. They often have an interrupted (disjunctive) ranges.

Boreonemoral or **Temperate** (**T**): the species with wide Palaearctic, Euro-Siberian or West-Central-Palaearctic ranges generally restricted to temperate (both coniferous and deciduous) forest zone of Eurasia.

Nemoral (N): the species with West-Palaearctic or Ancient-Mediterranean ranges which are generally restricted to the deciduous forest zone of Europe (or European Nemoral biogeographic region).

Nemoral-Montane (NM): the species inherent to European Nemoral region mainly and attracted to *Fageta sylvaticae* forest formations in lower mountainous areas. There are number of Ancient-Mediterranean relics among these species (Kryzhanovskii, 2002).

Steppe (S): the species with Pontic-Mediterranean or Centralasian ranges restricted mainly to continental steppe or forest-steppe zones (from Central and South-Eeast Europe to Kazakhstan, Mongolia or Far East). This area considered separately as the Scythian Steppe biogeographic region (Emelyanov, 1974).

Mediterranean (MT): the species with ranges restricted to Mediterranean or Hesperic (follow Emelyanov, 1974) biogeographic region (including some Palaeotropical migrants), which are penetrating into warmer regions of temperate Europe from south.

Polyzonal (P): eurychoric species without clearly defined bioclimatic preferences. They are able to inhabit permanently or temporarily (as the migrants) most of natural zones of the continent – from tundra to deserts or sclerophylous formations in the wider sense.

Each EC contains species with different habitat preferences which have to be altered depending to local geographical conditions of concrete region. These variations are reflected generally by ecological (habitat) groups of species, which are separated according to their demands of soil and climatic (mesophiles, xerothermophiles, hygrophiles etc.) or spatial and synmorphologic (nemoral, seminemoral, grassland species) conditions of the habitat. According to popular scheme (Kudrna, 1986; Macek et al., 2007, 2008) there are 12 habitat groups of moth species (HGs) separated:

U (ubiquists) – eurytopic and eurychoric species occur in diverse habitats;

M1 (grassland mesophiles) – the species with relatively wide ecological adaptation scale which prefer open meadow habitats generally;

M2 (seminemoral mesophiles) – the species preferring half-open ecotones or succession stages of mesophile forest ecosystems (woodland clearings and margins, cuttings, coppice etc.);

M3 (nemoral mesophiles) – the species preferring mesophile forest ecosystems, which are held up under the tree canopy mainly;

X1 (grassland xerothermophiles) – the species attracted to open xeric habitats such as steppes or dry meadows and heaths;

X2 (seminemoral xerothermophiles) – the species preferring half-open warm and xeric habitats with moderately developed but not closed wood vegetation, such as forest-steppe, bushy steppes or dry woodland margins;

X3 (nemoral xerothermophiles) – the species preferring dry and warm sparse pine woods or thermophile oak woodland;

H1 (grassland hygrophiles) – the species preferring open wet habitats such as eutrophic wetlands, damp or boggy meadows;

H2 (nemoral hygrophiles) – the species preferring wet habitats with developed tree or bush canopy, such as floodplain woodland, bushy alluvia etc;

HT (hygrothermophiles) – the species attracted to warm and wet habitats;

TF (tyrfophiles) – the species restricted to raised or transitional peat bogs and surrounding swamp woodland;

A (alpicols) – the species restricted to high-mountain habitats situated above the tree line generally.

The range characteristics and habitat preferences of the moth species determined by analysis of the surveys concerning Central-European fauna (Macek et al., 2007, 2008; Nowacki, 1998, et al.).

The following original formula applied to the characteristic of ecogeographic structure of the moth fauna in each case:

#P #T #N #S #MT #BM: #U #M #X #H #TF #A,

– the part in species composition, % (a single species with the part < 0.5% marked +); P – Polyzonal, T – Temperate, N – Nemoral (both with Nemoral-Montane), S – Steppe, MT – Mediterranean, BM – Boreomontane (both with Boreal and Alpine) species; U – ubiquists, M – mesophiles, X – xerothermophiles, H – hygrophiles (both with hygrothermophiles), TF – tyrfophiles (if present), A – alpicols (if present).

RESULTS AND DISCUSSIONS

There are 534 moth species belonging to outlined taxa found in investigated area during 2007–2010. The checklist contains 16 species of *Drepanoidea*, 39 – *Bombycoidea* and 479 – *Noctuoidea* species (Table 2). The most richness is characteristic for *Noctuidae* family with its 335 species. It is worth to note that the 42 moth species (*marked with asterisk* *) are found for the first time in the Ukrainian Carpathian region (Geryak, 2010; Geryak, Bidychak, 2009; Lyashenko, 2009a). From other side, there are only about 10 species formerly known from investigated area which have not confirmed at the present (Geryak, 2010; et al.). There are *Saturnia spini* (Denis and Schiffermueller, 1775), *Thaumetopoea processionea* (Linnaeus, 1758), *Hyphantria cunea* (Drury, 1773), *Orgyia recens* (Huebner, 1819), *Grammodes stolida* (Fabricius, 1775), *Cucullia argentea* (Hufnagel, 1766), *Anarta dianthi* (Tauscher, 1809), *Actebia praecox* (Linnaeus, 1758), *Dichagyris candelisequa* (Denis & Schiffermueller, 1775). Another few formerly uncertain species there were found recently but apart from our research (Nowacki, Bidychak, 2009; Nowacki et al., 2010): *Callopistria latreillei* (Duponchel, 1827), *Episema glaucina* (Esper, 1798), *Chersotis multangula* (Huebner, 1803).

#	TAXA TAXA		1			DS B			0			1	I	EC	HG
		Beregszasz	Akli Hegy	Czorna Hora	Kireshi	Mala Uholka	Kuzij	Rakhiv	Keveliv	Ust-Hoverla	Czorna Tysa	Pozhezhevsk a	Pip Ivan		
	DREPANOIDEA														
	THYATIRIDAE														
1	Thyatira batis	+	+	+	+	+	+	+	+	+	+			Т	M3
2	Habrosyne pyritoides	+	+	+	+	+	+	+	+	+	+			Т	M2
3	Tethea ocularis	+	+	+	+	+	+	+						Т	M2
4	Tethea or	+	+	+	+	+	+	+	+	+	+			Т	M3
5	Tetheella fluctuosa				+	+	+	+	+	+	+			Т	H2
6	Ochropacha duplaris	+		+	+	+	+	+	+	+				Т	H2
7	Cymatophorina diluta	+	+	+	+		+							Ν	X3
8	Polyploca ridens	+	+	+		+	+							Ν	X3
9	Achlya flavicornis							+	+	+				Т	M3
	DREPANIDAE														
10	Falcaria lacertinaria			+	+	+	+	+	+	+	+			Т	M3
11	Watsonalla binaria	+	+	+	+	+	+							Ν	X2
12	Watsonalla cultraria					+	+	+	+	+				NM	M3
13	Drepana curvatula	+	+	+	+	+	+	+	+	+	+			Т	H2
14	Drepana falcataria	+	+	+	+	+	+	+	+	+	+			Т	M3
15	Sabra harpagula	+	+	+	+	+	+	+	+	+	+			Т	M3
16	Cilix glaucata	+	+	+	+	+	+	+	+	+	+			Ν	X2
	BOMBICOIDEA														
	LASIOCAMPIDAE														
17	Poecilocampa populi	+	+	+	+	+	+	+	+	+	+			Т	M2
18	Trichiura crataegi	+	+	+	+	+	+	+	+	+	+	+	+	Т	M2
19	Malacosoma neustria	+	+	+	+	+	+	+	+					Т	M2
20	Eriogaster lanestris	+	+	+										Т	X2
21	Eriogaster catax	+		+	+									Ν	X2
22	Lasiocampa trifolii				+		+	+						Ν	X1
23	Lasiocampa quercus			+				+				+	+	Т	M2
	Macrothylacia rubi	+	+	+	+	+	+	+	+	+	+	+	+	Т	M2
25	Euthrix potatoria			+	+	+	+	+	+					Т	H2
26	Cosmotriche lobulina							+	+	+	+	+		BM	M3
27	Gastropacha quercifolia	+	+	+	+	+	+	+						Т	X2
28	Gastropacha populifolia	+		+	+		+	+						T	H2
29	Phyllodesma ilicifolia	-					<u> </u>	+						T	H2
30	Phyllodesma tremulifolia						+	+						N	M2
31	Dendrolimus pini						+	+	+	+	+	+		B	M3
32	Odonestis pruni	+	+	+	+	+	+	+	+	+	+	-		T	M2

Table 2: Checklist of the moth species found in investigated area

22	LEMONIIDAE													T	M 1
33	Lemonia dumi				+									Т	M1
2.4	ENDROMIDIDAE														1.60
34	Endromis versicolora					+	+	+	+	+				Т	M3
	SATURNIIDAE														2.50
35	Aglia tau				+	+	+	+	+	+				NM	M3
36	Saturnia pyri	+	+	+	+									MT	X2
37	Saturnia pavonia					+						+		Т	M2
38	Saturnia pavoniella *	+	+	+	+									MT	X2
	SPHINGIDAE														
39	Agrius convolvuli	+	+	+	+	+	+	+	+	+	+	+	+	MT	U
40	Acherontia atropos			+				+				+		MT	U
41	Sphinx ligustri	+	+		+		+							Т	M2
42	Hyloicus pinastri					+	+	+	+	+	+			Т	M3
43	Marumba quercus *		+											MT	X3
44	Mimas tiliae	+	+	+	+	+	+	+	+	+	+			Т	M3
45	Smerinthus ocellata	+	+	+	+	+	+	+	+	+	+			Т	M2
46	Laothoe populi	+	+	+	+	+	+	+	+	+	+			Т	M2
47	Hemaris fuciformis						+	+	+	+				Т	M2
48	Hemaris tityus			+	+	+	+	+						Т	M1
49	Macroglossum	+	+	+	+	+	+	+	+	+	+	+	+	Р	U
	stellatarum														
50	Proserpinus proserpina	+	+	+	+			+						Ν	M2
51	Hyles euphorbiae	+	+	+	+		+	+						Т	X1
52	Hyles galii	+	+	+	+	+	+	+	+	+	+	+	+	Т	M2
53	Hyles livornica	+	+									+		MT	U
54	Deilephila elpenor	+	+	+	+	+	+	+	+	+	+	+	+	Т	M2
55	Deilephila porcellus	+	+	+	+	+	+	+	+					Ν	M2
	NOCTUOIDEA														
	NOTODONTIDAE														
56	Clostera curtula	+	+	+	+	+	+	+	+	+	+			Т	H2
57	Clostera pigra	+	+	+	+	+	+	+	+	+	+			Т	M2
58	Clostera anachoreta				+	+	+	+	+	+	+			Т	M2
59	Clostera anastomosis	+	+	+	+	+	+	+	+	+	+			Т	M2
60	Notodonta dromedarius	+	+	+	+	+	+	+	+	+	+	+		Т	M3
61	Notodonta torva					+	+	+	+	+	+	+		В	H2
62	Notodonta tritophus	+	+	+	+	+	+	+	+					Т	H2
63	Notodonta ziczac	+	+	+	+	+	+	+	+	+	+	+		Т	H2
64	Drymonia dodonaea	+	+	+	+	+	+	+	+	+				N	M3
65	Drymonia ruficornis	+			+	+	+	+	+					N	X3
66	Drymonia obliterata	<u> </u>			-	+	+	+	+	+				NM	M3
67	Drymonia velitaris	1					+							MT	X2
68	Drymonia querna	+	+	+	+		+							MT	X2
69	Pheosia tremula	+	+	+	+	+	+	+	+	+	+	+		Т	M2
07											I.			1	1714

70	Pheosia gnoma	+	+	+	+	+	+	+	+	+	+	+		Т	M3
71	Pterostoma palpina	+	+	+	+	+	+	+	+	+	+	+		Т	M2
72	Ptilophora plumigera	+	+	+	+	+	+	+	+					Т	M3
73	Leucodonta bicoloria					+	+	+	+	+	+			В	M3
74	Ptilodon capucina	+	+	+	+	+	+	+	+	+	+	+		Т	M3
75	Ptilodon cucullina	+	+	+	+	+	+	+	+					Ν	M3
76	Odontosia carmelita					+	+	+	+	+				Т	M3
77	Gluphisia crenata	+	+	+	+	+	+	+						Т	H2
78	Cerura vinula	+		+	+	+	+	+	+	+	+			Т	M2
79	Cerura erminea	+			+	+	+	+	+	+				Т	M2
80	Furcula furcula	+	+	+	+	+	+	+	+	+	+	+		Т	M3
81	Furcula bicuspis				+	+	+	+	+					Т	M3
82	Furcula bifida	+	+	+	+	+	+	+	+	+				Т	M3
83	Phalera bucephala	+	+	+	+	+	+	+	+	+	+			Т	M3
84	Phalera bucephaloides		İ	+		İ	İ					İ	İ	MT	X2
85	Peridea anceps					+	+							Ν	M3
86	Stauropus fagi	+	+	+	+	+	+	+	+	+	+	+		Т	M3
87	Harpyia milhauseri	+	+	+	+	+	+							Ν	M2
88	Dicranura ulmi *	+		+										MT	M3
89	Spatalia argentina	+	+	+	+	+	+							Ν	M3
	NOLIDAE														
90	Meganola albula	+	+	+	+	+	+	+						Т	H2
91	Meganola strigula	+		+	+		+	+						Ν	M3
92	Meganola togatulalis *	+												Ν	M2
93	Nola cucullatella	+	+	+	+	+	+							Ν	X2
94	Nola cicatricalis *	+												Ν	M3
95	Nola confusalis					+	+	+	+	+	+			Т	M2
96	Nola aerugula	+		+	+		+							Т	H2
97	Nola cristatula				+		+							MT	HT
98	Nola chlamitulalis	+		+										S	X1
99	Bena bicolorana	+	+	+	+	+	+							Ν	M3
100	Pseudoips prasinanus	+	+	+	+	+	+	+	+	+	+	+		Т	M3
101	Nycteola revayana	+			+	+	+	+				+		Т	M3
102	Nycteola asiatica	+	+	+	+		+							Т	H2
	Nycteola siculana *	+												Ν	H2
	Earias clorana	+	+	+	+	+	+	+	+	+	+			Т	H2
	Earias vernana *	+												Ν	H2
	ARCTIIDAE														
106	Chelis maculosa	+												S	X1
107	Phragmatobia fuliginosa	+	+	+	+	+	+	+	+	+	+	+		Р	M2
108	Phragmatobia luctifera *	+	+											S	M1
	Parasemia plantaginis		İ			+	İ			+	+	+	+	BM	M2
	Spilosoma lutea	+	+	+	+	+	+	+	+	+	+			Т	M2
111	Spilosoma lubricipeda	+	+	+	+	+	+	+	+	+	+	+		Т	M2
112	Spilosoma urticae	+	+		+	+	+					İ	İ	Т	M2

	Cycnia luctuosa *	+											<u> </u>	S	X1
	Diaphora mendica	+	+	+	+	+	+	+						T	M2
	Diacrisia sannio	+	+	+	+	+	+	+	+	+	+	+		Т	M2
	Rhyparia purpurata	+	+	+										Т	X2
	Pericallia matronula							+						Т	M2
	Arctia caja	+	+	+	+	+	+	+	+					Т	M2
	Arctia villica	+		+										Ν	X2
	Callimorpha dominula				+	+	+	+	+	+	+			Т	M2
121	Euplagia	+	+	+		+	+	+		+				Ν	M2
	quadripunctaria														
122	Nudaria mundana						+		+					NM	M3
	Thumatha senex				+		+	+						Т	H1
	Miltochrista miniata	+	+	+	+	+	+	+	+	+	+	+		Т	M3
125	Cybosia mesomella	+		+	+	+	+	+	+	+	+			Т	M2
	Pelosia muscerda	+	+	+	+	+	+	+	+	+	+			Т	H2
	Pelosia obtusa *	+												Т	H1
	Atolmis rubricollis	+	+	+	+	+	+	+	+	+	+	+		Т	M3
129	Lithosia quadra	+	+	+	+	+	+	+	+	+	+	+		Т	M3
130	Eilema caniola *	+												MT	X1
131	Eilema complana	+	+	+	+	+	+	+	+	+	+			Т	M2
132	Eilema depressa	+		+	+	+	+	+	+	+	+	+		Т	M3
133	Eilema griseola	+			+	+	+	+	+	+	+	+		Т	H2
134	Eilema lurideola	+		+	+	+	+	+	+	+	+	+		Т	M2
135	Eilema lutarella	+	+	+										Т	X1
136	Eilema palliatella *	+	+	+										Ν	X1
137	Eilema pygmaeola *	+	+	+										Ν	X1
138	Eilema sororcula				+	+	+	+	+	+	+	+		Т	M3
139	Setina irrorella	+												Т	M1
	Amata phegea	+	+	+										Ν	X2
	Dysauxes ancilla	+	+	+	+									Ν	X2
	LYMANTRIIDAE														
142	Calliteara pudibunda	+	+	+	+	+	+	+	+	+	+	+	+	Ν	M3
	Orgyia antiqua	+	+	+	+	+	+	+	+	+	+	+	1	Т	M2
144	Euproctis chrysorrhoea	+	+	+	+	+	+	+	+	+	+		1	N	M3
145	Euproctis similis	+		+	+	+	+	+	+	+	+		1	Т	M3
	Arctornis l-nigrum	+	+	+	+	+	+	+	+	+	+		1	Т	M3
147	Leucoma salicis	+		+	+	+	+	+	+	+			1	P	M2
148	Lymantria monacha					+	+	+	+	+	+	+	+	T	M3
149	Lymantria dispar	+	+	+	+	+	+	+	+	+	+			T	M3
/	EREBIDAE													-	
150	Rivula sericealis	+	+	+	+	+	+	+	+	+	+	+		Р	M1
150	Parascotia fuliginaria			-		+	+	+	+	+	+	-		T	M3
151	Hypenodes humidalis				+	-		-	,	_				T	H1
152	Schrankia costaestrigalis	+												P	H2

1.7.4		1	1	1	1	1		1	1	1	1	1	1	ŊŢ	1.0
154	Schrankia taenialis	+												N	M2
155	Eublemma amoena *	+												S	X1
156	Eublemma ostrina *		+											MT	X1
157	Eublemma parva *	+												MT	X1
158	Eublemma purpurina	+	+	+	+	+	+							N	X2
159	Calymma	+												MT	X2
	communimacula														
160	Idia calvaria	+			+	+	+	+						N	H2
161	Simplicia rectalis	+					+							Ν	M2
162	Paracolax tristalis		+	+	+	+	+	+	+					N	M3
163	Macrochilo cribrumalis	+			+									Т	H2
164	Herminia grisealis	+	+	+	+	+	+	+	+	+	+			Т	M2
165	Herminia tarsicrinalis	+	+	+	+	+	+	+	+	+	+			Т	M3
166	Herminia tarsipennalis					+	+	+	+					Т	M2
167	Polypogon strigilata	+		+	+	+	+	+	+	+	+			Т	M3
168	Polypogon tentacularia	+		+	+	+	+	+	+	+	+	+		Т	H2
169	Zanclognatha lunalis	+	+	+	+	+	+	+						Т	X2
170	Pechipogo plumigeralis		+											S	X1
171	Hypena proboscidalis	+	+	+	+	+	+	+	+	+	+	+	+	Т	M3
172	Hypena rostralis	+	+	+	+	+	+	+	+	+	+	+		Т	M2
173	Hypena crassalis					+	+	+	+	+	+	+		Т	M3
174	Hypena obesalis										+	+		BM	H2
175	Colobohyla salicalis	+	+	+	+	+	+	+	+	+				Т	H2
176	Phytometra viridaria	+	+	+	+	+	+	+	+	+	+			Т	H1
177	Trisateles emortualis	+	+	+	+	+	+	+	+					Т	M3
178	Laspeyria flexula	+	+	+	+	+	+	+	+	+	+			Т	M3
179	Scoliopteryx libatrix	+	+	+	+	+	+	+	+	+	+	+	+	Р	U
180	Calyptra thalictri *		-	-	+	-				-				N	M2
181	Lygephila craccae	+	+	+	+	+	+							N	X2
182	Lygephila lusoria		-	-	+	-								S	X1
183	Lygephila pastinum	+		+	+									Ň	X2
184	Lygephila viciae			-		+	+	+	+	+	+			Т	X2
185	Euclidia mi				+		+	+	+					T	M1
186	Euclidia glyphica	+	+	+	+	+	+	+	+	+	+	+		T	M1
187	Catephia alchymista	+												N	X2
188	Minucia lunaris	+	+	+	+	+	+							N	X3
189	Dysgonia algira	+	+	+	1	1								MT	X2
190	Catocala sponsa	+	+	+		+	+	+						N	M3
190	Catocala promissa	+	+	+		+	++	+						N	M3
191	Catocala conversa *		+			т [*]	- T"							MT	X2
192	Catocala nymphagoga *	+	-											MT	X2 X2
193 194	Catocala fulminea	+			5									T	M2
194 195	Catocala hymenaea		+	+	+	+	+	+	+					S	X2
		+	+	+		,	,			,				T T	
196	Catocala fraxini	+		+	+	+	+	+	+	+	+			T T	M3
197	Catocala nupta	+	+	+	+	+	+	+	+	+	+			1	H2

1.0.0	~ · ·	1	1	r		1		r	r						
198	Catocala elocata	+	+	+	+	+	+	+						N	H2
199	Catocala electa				+	+	+	+	+	+	+			Т	H2
	NOCTUIDAE														
	Plusiinae														
200	Abrostola asclepiadis	+	+	+	+	+	+							Т	X2
201	Abrostola tripartita	+	+	+	+	+	+	+	+	+	+	+	+	Т	M2
202	Abrostola triplasia	+	+	+	+	+	+	+	+	+	+	+	+	Т	M2
203	Abrostola agnorista *	+												MT	X2
204	Trichoplusia ni *	+												Р	X1
205	Macdunnoughia confusa	+	+	+	+	+	+	+	+	+	+	+	+	Т	U
206	Diachrysia chrysitis	+	+	+	+	+	+	+	+	+	+	+	+	Т	U
207	Diachrysia stenochrysis	+	+	+	+	+	+	+	+	+	+	+	+	Т	U
208	Diachrysia chryson					+	+	+	+	+	+			BM	H2
209	Diachrysia zosimi				+									Т	H1
210	Euchalcia variabilis						+	+	+	+	+			BM	M2
211	Euchalcia modestoides				+						+			BM	M2
212	Lamprotes c-aureum		+		+									NM	M2
213	Polychrysia moneta						+				+			Т	M2
214	Plusia festucae	+		+	+	+	+	+	+					Т	H1
215	Plusia putnami				+									BM	H1
216	Autographa gamma	+	+	+	+	+	+	+	+	+	+	+	+	Р	U
217	Autographa pulchrina					+	+	+	+	+	+	+	+	BM	H2
218	Autographa buraetica						+	+	+	+	+			BM	H2
219	Autographa jota				+	+	+	+	+	+	+	+		NM	M2
220	Autographa bractea						+	+	+	+	+	+		BM	H2
221	Syngrapha						+	+	+	+	+	+	+	BM	TF
	interrogationis										-	-	-		
	Eustrotiinae														
222	Protodeltote pygarga	+	+	+	+	+	+	+	+	+	+			Т	M2
223	Deltote bankiana	+	+	+	+	+	+	+	+					Т	H1
	Deltote deceptoria	+	+	-	+		+	-	-					Т	M2
225	Deltote uncula	+		+	+		+							T	H1
	Acontiinae			-											
226	Emmelia trabealis	+	+	+	+	+	+							Т	X1
227	Acontia lucida	+		+	+									MT	X1
	Aedia funesta	+	+	+	+	+	+	+						MT	HT
229	Aedia leucomelas	+	+	+										MT	HT
	Pantheinae														
230	Panthea coenobita					+	+	+	+	+	+	+		BM	M3
230	Calocasia coryli	+	+	+	+	+	+	+	+	+	+	+		T	M3
	Dilobinae														1.10
232	Diloba coeruleocephala	+	+	+	+	+	+	+						N	M2
252	Acronictinae		-		-		,								1,12
233	Moma alpium	+	+	+	+	+	+	+	+	+	+			Т	M3
255		Т	Т	Т	Г	Г	Г	Г	Г	Г	Г			1	1413

234	Acronicta alni				+	+	+	+	+	+	+	+		Т	M3
235	Acronicta cuspis	+		+	+	+	+							Т	H2
236	Acronicta psi	+	+	+	+	+	+	+	+	+	+	+		Т	M3
237	Acronicta tridens	+	+	+	+	+	+	+	+					Т	M2
238	Acronicta aceris	+	+	+	+	+	+							Ν	M3
239	Acronicta leporina				+	+	+	+	+	+	+	+		Т	H2
240	Acronicta megacephala	+	+	+	+	+	+	+	+	+	+			Т	M3
241	Acronicta strigosa	+	+	+	+	+	+	+						Т	M2
242	Acronicta menyanthidis										+	+		В	TF
243	Acronicta auricoma	+	+	+	+	+	+	+				+		Т	M2
244	Acronicta euphorbiae	+			+									Т	X2
245	Acronicta rumicis	+	+	+	+	+	+	+	+	+	+	+		Т	M2
246	Simyra albovenosa	+		+	+									Т	H1
247	Craniophora ligustri	+	+	+	+	+	+	+	+	+	+			Т	M2
	Metoponiinae														
248	Panemeria tenebrata	+		+	+	+	+	+	+					Ν	M1
249	Tyta luctuosa	+	+	+	+	+	+							Ν	X1
	Cuculliinae														
250	Cucullia fraudatrix	+		+	+									S	X1
251	Cucullia absinthii	+		+	+									Ν	X1
252	Cucullia artemisiae	+		+	+									Т	X1
253	Cucullia xeranthemi *	+		+										S	X1
254	Cucullia asteris	+												S	X1
255	Cucullia lactucae	+		+	+							+		Т	X1
256	Cucullia pustulata *											+		S	X1
257	Cucullia lucifuga					+	+	+	+	+	+	+		BM	X1
258	Cucullia umbratica	+	+	+	+	+	+	+	+	+		+		Т	M1
259	Cucullia tanaceti	+		+	+									Ν	X1
260	Cucullia chamomillae	+		+	+									Ν	X1
261	Cucullia scrophulariae	+			+									Ν	M2
262	Cucullia gozmanyi *	+												S	X1
263	Cucullia lanceolata				+									S	X1
264	Cucullia lychnitis	+			+									Ν	X1
	Cucullia verbasci	+		+	+					+				Ν	X1
	Cucullia prenanthis					+	+	+	+	+				NM	M2
	Oncocnemidinae														
267	Calophasia lunula	+	+	+	+	+	+							Т	X1
268	Calliergis ramosa			-							+	+		BM	M2
269	Lamprosticta culta		+											MT	X2
	Amphipyrinae														
270	Amphipyra pyramidea	+	+	+	+	+	+	+	+					Т	M3
270	Amphipyra berbera				+	+	+	+	+				+	T	M2
271	Amphipyra perflua	+		+	+	+	+	+	+	+	+			T	M3
	Amphipyra livida	+	-	Т	+	Г	+	Г	Г	Г	Г			T	M2
	Amphipyra tragopoginis	+	<u> </u>	+	+	+	+	+	+	+	+	+		T	M2
214	Amphipyra iragopoginis	+		+	+	+	+	+	+	+	+	+		1	IVIZ

275	Amphipyra tetra *	+												S	X2
	Psaphidinae														
276	Asteroscopus sphinx	+	+	+	+	+	+	+						Ν	M2
277	Asteroscopus syriacus *	+												S	X2
278	Brachionycha													Т	M2
278	nubeculosa	+			+	+	+	+	+	+				1	IVIZ
279	Valeria oleagina	+	+	+										MT	X2
280	Allophyes oxyacanthae	+		+	+	+	+	+	+					Ν	M2
	Heliothinae														
281	Schinia scutosa	+		+	+		+							MT	X1
282	Heliothis viriplaca	+	+	+	+	+	+	+	+	+	+	+		Р	X1
283	Heliothis maritima	+	+	+	+		+							Р	X1
284	Heliothis peltigera	+		+	+									MT	X1
285	Heliothis nubigera			+										MT	X1
286	Helicoverpa armigera	+	+	+	+		+					+	+	MT	U
287	Periphanes delphinii		+											MT	X1
288	Pyrrhia umbra	+	+	+	+		+	+				+	+	Р	U
	Condicinae														
289	Acosmetia caliginosa	+	+	+	+									S	HT
290	Eucarta amethystina	+	+	+	+	+	+	+						S	HT
291	Eucarta virgo	+	+	+	+		+	+						S	HT
	Eriopinae														
292	Callopistria juventina	+	+	+	+	+	+	+	+	+				Ν	M3
	Bryophilinae														
293	Cryphia fraudatricula	+	+	+	+		+							S	X2
294	Cryphia receptricula	+												MT	X1
295	Cryphia algae	+	+	+	+									Ν	M3
296	Cryphia felina *	+												Ν	X1
	Xyleninae														
297	Pseudeustrotia	+	+	+	+	+	+	+	+	+	+			Т	M2
	candidula														
298	Elaphria venustula	+	+	+	+	+	+	+	+					Т	X2
299	Spodoptera exigua	+												MT	U
300	Caradrina morpheus			+	+	+	+	+	+	+				Т	H2
301	Caradrina kadenii	+		+										MT	X1
302	Paradrina clavipalpis	+		+	+	+	+	+	+	+		+		Т	M1
303	Paradrina selini										+			Ν	M2
304	Hoplodrina ambigua	+	+	+	+	+	+	+	+			+	+	Т	M2
305	Hoplodrina blanda	+	+	+	+	+	+	+	+					Т	X2
306	Hoplodrina octogenaria	+	+	+	+	+	+	+	+	+	+			Т	M2
307	Hoplodrina respersa						+	+						Ν	X2
308	Hoplodrina superstes	+	+	+										MT	X2
309	Rusina ferruginea	+	+	+	+	+	+	+	+	+	+			Т	M2
310	Charanyca trigrammica	+	+	+	+	+	+	+	+	+	+			Ν	M2

311 C															
511 0	hilodes maritimus				+									Т	H1
312 At	thetis gluteosa	+	+	+	+									S	X1
313 At	thetis furvula	+	+	+	+									S	X1
314 H	ydrillula pallustris								+					Т	H1
315 Pr	roxenus lepigone	+		+	+									S	X1
316 Er	nargia paleacea	+		+	+	+	+	+	+					Т	M3
317 Ip	vimorpha retusa	+		+	+	+	+	+	+	+	+			Т	H2
318 Ip	vimorpha subtusa	+			+	+	+	+	+					Т	H2
319 Co	osmia affinis	+					+							Т	H2
320 Ce	osmia diffinis	+		+										Ν	H2
321 Ce	osmia pyralina	+	+	+	+	+	+	+	+	+	+			Т	M3
	osmia trapezina	+	+	+	+	+	+	+	+	+	+	+		Т	M3
323 D	icycla oo *	+												Ν	X3
324 At	tethmia centrago *	+												Ν	M2
325 M	lesogona acetosellae	+			+		+	+						Ν	X2
326 M	lesogona oxalina				+									Т	H2
327 D	ipterygia scabriuscula	+	+	+	+	+	+	+	+	+	+	+		Т	M2
328 M	formo maura						+							Ν	H2
329 Tr	rachea atriplicis	+	+	+	+	+	+	+	+	+	+			Т	M2
	olyphaenis sericata	+	+	+										MT	X2
331 TV	halpophila matura	+		+	+	+	+	+	+	+				Ν	M2
	ctinotia polyodon	+	+	+	+	+	+	+	+	+	+	+		Т	M2
333 Ac	ctinotia radiosa *		+											MT	X2
334 C	hloantha hyperici	+	+	+	+									Ν	X1
	yppa rectilinea					+	+	+	+	+	+	+		В	H2
	hlogophora meticulosa	+	+	+	+	+	+	+	+	+	+	+	+	Р	U
337 PA	hlogophora scita					+	+	+	+	+	+			NM	M3
	uplexia lucipara	+		+	+	+	+	+	+	+	+	+		Т	M2
339 Ap	pamea monoglypha	+	+	+	+	+	+	+	+	+	+	+	+	Т	M1
340 Ap	pamea syriaca tallosi	+	+	+										MT	X1
341 Ap	pamea lithoxylaea	+			+	+	+	+						Т	X1
342 Ap	pamea crenata				+	+	+	+	+	+	+	+		Т	M2
343 Ap	pamea epomidion						+	+						Ν	M3
344 Ap	pamea lateritia					+		+	+	+	+	+		Т	M1
345 Ap	pamea furva *	+												Т	X1
346 Ap	pamea maillardi											+		Α	А
347 Ap	pamea rubrirena										+	+		BM	M2
0.40	pamea illyria *											+		BM	M2
348 Ap						+	+	+	+	+	+	+		Т	M2
	pamea remissa												1		
349 Ap	pamea remissa pamea anceps	+	+	+	+		+							Т	X2
$\begin{array}{c c} 349 & A_{l} \\ 350 & A_{l} \end{array}$		++	+++	++	++	+	++	+	+	+	+	+		T T	X2 M1
$\begin{array}{c ccccccccccccccccccccccccccccccccccc$	pamea anceps					+++		++++	+	+	+	+			
349 Ap 350 Ap 351 Ap 352 Ap	pamea anceps pamea sordens						+		+	+	+	+		Т	M1
349 Aµ 350 Aµ 351 Aµ 352 Aµ 353 Aµ	pamea anceps pamea sordens pamea scolopacina	+	+		+	+	+++	+	+	+ +	+ +			T T	M1 M3

156

250														т	TT
356	Oligia latruncula	+	+	+	+	+	+	+	+	+	+	+		T	U
357	Mesoligia furuncula	+	+	+	+	+	+	+						T	M2
358	Mesapamea secalis	+		+	+	+	+	+	+					N	M2
359	Mesapamea didyma	+		+	+	+	+	+	+			+		N	M2
360	Photedes captiuncula											+		BM	M2
361	Photedes minima	+	+		+									Т	H1
362	Luperina testacea	+			+	+	+							Ν	X1
363	Luperina zollikoferi	+												S	X1
364	Amphipoea oculea	+				+	+	+	+					Т	H1
365	Amphipoea fucosa	+		+	+	+	+	+	+	+	+			Т	H1
366	Hydraecia micacea	+		+	+	+	+	+	+					Т	H1
367	Hydraecia ultima				+		+	+						В	H2
368	Hydraecia petasitis					+	+	+	+					BM	H2
369	Gortyna flavago	+			+		+							Т	H1
370	Helotropha leucostigma	+			+		+	+	+					В	H1
371	Calamia tridens	+		+										Т	X1
372	Chortodes pygmina	+			+		+	+						Т	H1
373	Chortodes extrema	+	+	+										Т	X2
374	Chortodes fluxa	+	+	+	+		+	+						Т	H2
375	Oria musculosa *	+												MT	X1
376	Nonagria typhae	+			+	+	+	+						Т	H1
377	Rhizedra lutosa	+			+		+	+						В	H1
378	Archanara algae	+												Ν	H1
379	Archanara geminipuncta				+									Ν	H1
380	Archanara neurica *	+												Ν	H1
381	Archanara sparganii	+			+		+	+						Т	H1
382	Arenostola	+												В	H1
	phragmitidis*														
383	Episema tersa *	+												S	X1
384	Brachylomia viminalis				+	+	+	+	+	+	+	+	+	BM	H2
385	Parastichtis suspecta	+		+	+		+							Т	M2
386	Parastichtis ypsillon	+				+	+	+	+					Т	H2
387	Atypha pulmonaris	+			+	+	+	+	+			+		N	H2
388	Xanthia togata	+		+	+	+	+	+	+	+	+			B	H2
389	Cirrhia gilvago	+		-	-									N	X3
390	Cirrhia icteritia	+	+	+	+	+	+	+	+	+	+	+		T	H2
391	Cirrhia ocellaris	+		+	+		+							N	M2
392	Tiliacea citrago	+	+	+		+	+	+	+					N	X3
393	Tiliacea aurago	+	+	+		+	+	+	+	+				N	M3
394	Tiliacea sulphurago		·	·		+	+							MT	X2
395	Agrochola circellaris	+	+	+	+	+	+	+	+	+	+	+		Т	M3
396	Agrochola lychnidis *	+	+	+		,			,	,				N	M3
397	Agrochola macilenta	+	+	+	+	+	+	+	+	+	+			N	M3
398	Agrochola lota				+	+	+	+	+	+	+			T	H2
570					Г	Г	Г	Г	Г	Г	Г			1	112

r															
399	Agrochola litura	+	+	+	+	+	+	+	+	+	+	+		Ν	M2
400	Agrochola nitida	+		+			+							Ν	X3
401	Agrochola humilis	+	+	+		+	+							MT	X2
402	Agrochola helvola	+	+	+	+	+	+	+	+					Т	M3
403	Agrochola laevis	+	+	+										Ν	X3
404	Conistra erythrocephala	+		+										Ν	M2
405	Conistra ligula	+		+			+							Ν	X2
406	Conistra rubiginea	+	+	+	+	+	+	+	+					Ν	M2
407	Conistra rubiginosa	+	+	+	+									Ν	M2
408	Conistra vaccinii	+	+	+	+	+	+	+	+	+	+	+		Т	M2
409	Lithophane furcifera	+			+	+	+							Т	H2
410	Lithophane ornitopus	+	+	+	+	+	+	+						Ν	M2
411	Lithophane socia	+		+	+	+	+	+	+					Т	M2
412	Lithophane consocia	+			+	+	+	+	+	+	+	+		BM	H2
413	Lithomoia solidaginis										+	+		BM	TF
414	Xylena exsoleta	+												Т	M2
415	Xylena vetusta				+									Т	H2
416	Eupsilia transversa	+	+	+	+	+	+	+	+	+	+	+		Т	M3
417	Griposia aprilina	+	+	+		+	+							Ν	X3
418	Dichonia aeruginea *	+												MT	X2
419	Dichonia convergens	+	+	+										MT	X3
420	Dryobotodes eremita	+		+										Ν	X3
421	Antitype chi	+		+										Т	X2
422	Ammoconia caecimacula	+		+	+	+	+	+						Ν	M2
423	Aporophyla lutulenta	+		+	+									S	X1
424	Mniotype adusta					+	+	+	+	+	+	+	+	BM	H2
425	Mniotype satura	+		+	+	+	+	+	+	+	+			Т	M3
	Hadeninae														
426	Panolis flammea								+					Т	M3
427	Dioszeghyana schmidti *	+												MT	X2
428	Orthosia cerasi	+	+	+	+	+	+	+	+	+	+			Ν	M3
429	Orthosia cruda	+	+	+	+	+	+	+	+	+	+			Ν	M3
430	Orthosia gothica	+	+	+	+	+	+	+	+	+	+	+		Р	U
431	Orthosia gracilis	+	+	+	+	+	+	+						Т	H2
432	Orthosia incerta	+	+	+	+	+	+	+	+	+	+	+		Т	M3
433	Orthosia miniosa	+	+	+										Ν	M2
434	Orthosia opima	+	+	+	+	+								Т	M2
435	Orthosia populeti	+	+	+	+		+	+	+	+				Т	H2
436	Anorthoa munda	+	+	+	+	+	+	+	+	+				Т	M3
437	Egira conspicillaris	+	+	+	+	+	+	+	+	+				Ν	M2
438	Tholera cespitis	+		+	+	+	+	+	+					Т	M1
439	Tholera decimalis	+	+	+	+	+	+	+	+	+	+			Т	M1
440	Cerapteryx graminis					+	+	+	+	+	+	+		В	M1
441	Anarta trifolii	+	+	+	+	+	+	+	+				L	Т	X1
442	Polia bombycina	+			+	+	+	+	+	+	+	+		Т	M2

443	Polia hepatica							+	+	+	+	+		Т	M2
444	Polia nebulosa	+	+	+	+	+	$^+$	+	+	+	+	+		Т	M2
445	Pachetra sagittigera					+	+	+						Т	X2
446	Lacanobia aliena						+	+						S	X2
447	Lacanobia contigua	+	+	+	+	+	+	+	+	+	+			Т	M3
448	Lacanobia oleracea	+	+	+	+	+	+	+	+	+	+			Т	M1
449	Lacanobia splendens	+			+		+	+						Т	H2
450	Lacanobia suasa	+	+	+	+	+	+	+	+	+	+			Т	M2
451	Lacanobia thalassina	+	+	+	+	+	+	+	+	+	+	+		Т	M3
452	Lacanobia w-latinum	+	+	+	+	+	+	+	+	+	+	+		Т	X2
453	Melanchra persicariae	+	+	+	+	+	+	+	+	+	+	+		Т	M2
454	Ceramica pisi					+	+	+	+	+	+	+		Т	M1
455	Papestra biren											+		BM	H2
456	Mamestra brassicae	+	+	+	+	+	+	+	+	+	+	+	+	Т	U
457	Hada plebeja	+	+	+	+	+	+	+	+	+	+	+		Т	H2
458	Sideridis reticulatus	+		+	+		+							Ν	X2
459	Sideridis rivularis	+	+	+	+	+	+	+	+	+		+		Т	X1
460	Sideridis turbida	+		+										Т	X1
461	Conisania luteago	+	+	+	+	+	+	+						Т	X1
462	Hecatera bicolorata	+	+	+	+							+		Т	X1
463	Hecatera dysodea	+	+	+	+									Ν	X1
464	Hadena albimacula *	+												Ν	X1
465	Hadena capsincola	+		+	+		+							Т	M2
466	Hadena compta	+		+	+							+		Т	X1
467	Hadena confusa	+		+	+		+	+						Т	M1
468	Hadena filograna *	+												Ν	X1
469	Hadena irregularis	+												N	X1
470	Hadena perplexa	+	+	+	+		+	+		+				Т	X1
471	Mythimna albipuncta	+	+	+	+	+	+	+	+	+	+	+	+	Т	M1
472	Mythimna conigera	+		+	+	+	+	+	+	+	+	+		Т	M1
473	Mythimna ferrago	+	+	+	+	+	+	+	+	+	+	+	+	Т	M1
474	Mythimna impura	+	-		+						-	-	-	Т	H1
475	Mythimna l-album	+	+	+	+	+	+	+	+	+				N	H1
476	Mythimna pallens	+	+	+	+	+	+	+	+	+	+	+		Т	M1
	Mythimna pudorina	+	+	+	+									T	H1
-	Mythimna straminea	+			+									T	H1
479	Mythimna turca	+	+	+	+	+	+	+	+	+	+			T	M2
480	Mythimna unipuncta *	+												MT	U
481	Mythimna vitellina	+	+	+	+	+	+	+	+	+	+	+	+	MT	U
482	Leucania comma		<u> </u>		-	+	+	+	+	+	+	+	+	BM	H1
483	Leucania obsoleta	+			+	<u> </u>		,	,	,	1	1	1	T	H1
484	Lasionycta imbecilla				-		+	+			+			BM	H2
485	Lasionycta proxima							,			1	+		BM	X2
486	Senta flammea				+							1		B	H1
100	senia juninea	1	L	I	<u>'</u>	I	I	I	I	I				<u>, </u>	***

	Noctuinae														
487	Peridroma saucia												+	Р	U
488	Dichagyris flammatra	-						+				+	+	MT	X1
489	Euxoa birivia							1			+	1	-	A	A
490	Euxoa tritici	+									1			N	X1
491	Agrotis bigramma	+												N	X1 X1
492	Agrotis cinerea					+	+	+						N	X1
493	Agrotis clavis	+		+	+	+	+	1						T	X1 X1
494	Agrotis exclamationis	+	+	+	+	+	+	+	+	+	+	+	+	P	U
495	Agrotis ipsilon	+	+	+	+	+	+	+	+	+	+	+	+	P	U
496	Agrotis segetum	+	+	+	+	+	+	+	+	+	+	+	+	P	U
497	Axylia putris	+	+	+	+	+	+	+	+	+	+	+	· ·	P	M1
498	Ochropleura plecta	+	+	+	+	+	+	+	+	+	+	+		P	M1
499	Diarsia brunnea	+		+	+	+	+	+	+	+	+	+	+	T	M2
500	Diarsia dahlii	- ·	<u> </u>	· ·	· ·		+	+				+	· ·	B	H2
501	Diarsia florida		<u> </u>	<u> </u>	<u> </u>	+	+	+	+	+	+	+	<u> </u>	BM	H2
502	Diarsia mendica			<u> </u>	<u> </u>		+	+	+	+	+	+	<u> </u>	BM	M2
502	Diarsia rubi	+			+	+	+	+	+	+				B	H2
505	Cerastis rubricosa	+	+	+	+	+	+	+	+	+	+			T	M1
505	Cerastis leucographa	+			+	+	+	+	+					T	M2
506	Paradiarsia punicea	· ·			+									B	H1
507	Lycophotia porphyrea										+			B	TF
508	<i>Rhyacia simulans</i>			<u> </u>	<u> </u>							+	<u> </u>	T	X1
509	<i>Rhyacia lucipeta</i>			<u> </u>	<u> </u>								+	MT	X1
510	Chersotis rectangula			<u> </u>	<u> </u>								+	BM	X2
511	Noctua comes	+	+	+	+		+						-	N	M2
512	Noctua fimbriata	+	+	+	+	+	+	+	+	+	+	+	+	Т	M2
513	Noctua interposita	+	+	+	+	+	+	+	+	+	+	+	+	N	M2
514	Noctua janthe	+	+	+	+	+	+					+		N	M2
515	Noctua janthina	+	+	+	+	+	+					+		N	M2
516	Noctua orbona	+	+	+	+									N	M2
517	Noctua pronuba	+	+	+	+	+	+	+	+	+	+	+	+	Р	U
518	Epilecta linogrisea	+		+										Ν	X1
519	Spaelotis ravida	+												Т	X1
520	Dpigena polygona	+												Т	X1
521	Eurois occulta				+	+	+	+	+	+	+	+		BM	M2
522	Graphiphora augur	+			+		+	+			+			В	M2
523	Anaplectoides prasina				+	+	+	+	+	+	+	+	+	Т	M2
524	Xestia baja	+		+	+	+	+	+	+	+	+	+	+	Т	M2
525	Xestia c-nigrum	+	+	+	+	+	+	+	+	+	+	+	+	P	U
526	Xestia collina			-	-							+	-	BM	M2
520 527	Xestia ditrapezium	+	<u> </u>	+	+	+	+	+	+	+	+		<u> </u>	T	M2
528	Xestia stigmatica			<u> </u>	<u> </u>	+	+	+	+					N	M2
529	Xestia sexstrigata	+	<u> </u>	<u> </u>	<u> </u>							+	<u> </u>	N	M2
530	Xestia triangulum	+			+	+	+	+	+					T	M2

531	Xestia xanthographa	+	+	+	+	+	+					Ν	M2
532	Eugraphe sigma	+		+	+	+	+	+	+	+		Т	M2
533	Eugnorisma depuncta					+	+	+				Т	M2
534	Naenia typica	+		+		+						Т	H1

Ecogeographic structure of regional moth fauna presented further (Table 3). There is Temperate EC dominate with 265 species and a share of about 50% in total species amount. The next dominating Nemoral EC consist 116 species or 22% in total amount. These two complexes are forming "standard" Middle-European ecogeographic block. Following ECs have not exceeding a part of 10%: Mediterranean (46 species, 8.6%), Boreomontane (31, 5.8%), Steppe (27, 5.1%), Polyzonal (21, 3.9%), Boreal (18, 3.4%), Nemoral-Montane (8, 1.5%) and Alpine (2 species, < 1%).

Among HGs seminemoral mesophiles (M2) prevailing with its 138 species and 26% in total amount. There are totally 253 mesophile species or 47% in amount, 144 xerothermophiles with 27%, 107 hygrophiles with 20% and 24 ubiquists with almost 5% accordingly. The strictly specialized and sthenotopic tyrfophiles (TF) or alpicols (A) are presented by few species only.

The general ecogeographic structure of regional moth fauna looks as:

4P 50T 23N 5S 9MT 10BM: 4U 47M 27S 20H 1TF +A.

The species diversity is richest in mixed lowland & hilly terrain of Transcarpathia within *Querceta robori-petraeae* vegetation belts. There are 417 species occur totally at the points situated on volcanic hills of Bereg Uplands (Beregszasz), Czorna Hora and Klenova Hora (Akli Hegy), and 83 of them is found only there.

Table 5. Leogeographic structure of the more range of the structure of the more range of the structure of the more range of the structure of t															
		SPECIES NUMBER BY THE POINTS													
CATEGORY	Beregszasz	Akli Hegy	Czorna Hora	Kireshi	Mala Uholka	Kuzij	Rakhiv	Keveliv	Ust-Hoverla	Czorna Tysa	Pozhezhevsk a	Pip Ivan	Total		
	Ecogeographic complexes (ECs)														
Α	Ι	I	_	I	I	I	_	-	I	1	1	I	2		
В	7	1	1	9	7	13	13	8	7	9	7	Ι	18		
BM	1	Ι	-	5	12	17	18	17	17	23	23	7	31		
Т	214	143	184	223	200	223	209	182	151	136	85	22	265		
Ν	103	55	78	69	54	69	46	28	17	11	8	2	116		
NM	-	1	-	3	6	7	6	7	6	2	1	-	8		
S	22	9	12	11	1	4	3	-	I	-	1	I	27		
MT	32	22	23	11	5	10	5	2	2	2	6	5	46		
Р	20	17	18	18	16	18	17	16	16	15	16	11	21		
]	Habita	nt grou	ıps (H	Gs)							
U	22	20	20	19	17	19	19	17	17	17	21	18	24		
M1	20	14	19	21	21	22	23	21	18	16	15	3	26		

Table 3: Ecogeographic structure of the moth fauna in investigated area

M2	105	72	89	107	100	112	103	87	72	70	50	15	138
M3	64	54	64	64	78	82	79	75	65	54	27	3	89
X1	63	22	40	35	12	17	11	4	5	2	9	2	76
X2	43	30	34	22	15	24	11	5	3	3	2	1	55
X3	12	8	9	3	5	7	2	2			Ι		13
H1	25	5	9	29	9	18	15	11	4	4	1	1	36
H2	40	18	27	44	42	55	50	37	31	28	19	3	65
HT	5	5	5	5	2	4	3				Ι		6
TF	-	-	-	_	-	1	1	1	1	4	3	1	4
Α	-	-	-	_	_	_	_	_	_	1	1	_	2
Total	399	248	316	349	301	361	317	260	216	199	148	47	534

The richest fauna is characteristic to **Beregszasz** point, where 399 species found: 5P 54T 26N 6S 8MT 2BM: 6U 47M 30X 18H.

There is largest amount of Mediterranean and Steppe species (totally 54) among all points as well as Nemoral species (103) revealed. It is associated with location of the point, which situated on xeric stony hill covered by Pannonic oak woods with *Quercus petraea* (Kish et al., 2006) or scrub and dry grassy clearings mosaics, and opened onto Transcarpathian plain. The unexpectedly high part of hygrophiles (70 species) as well as presence of Boreal elements (7 species) here is caused by the proximity of surrounding humid plain with lowland oak woods and damp meadows. There are 45 species found only at this point during our investigations, and most of them are Mediterranean, Steppe or Nemoral xerothermophiles. Also there 35 of 42 newly found in Ukrainian Carpathian region moth species occur.

The species composition found at another points **Akli Hegy** and **Czorna Hora** seems like much poor (248 and 316 species accordingly), but it caused generally by unavailability of stationary catching with light traps there. At the same time, ecogeographic structure of species composition at these points is similar to the previous:

Akli Hegy – 7P 58T 23N 4S 9MT +BM: 8U 56M 24X 11H;

Czorna Hora – 6P 58T 25N 4S 7MT +BM: 6U 54M 26X 13H.

These points have more xeric environments and it marks up on nearly absence of Boreal species as well as lower parts of hygrophiles in the structure in comparison with Beregszasz point.

There are interesting finds at both of points occurred. The Akli Hegy is the only known locality of Mediterranean hawkmoth *Marumba quercus* (Denis and Schiffermueller, 1775) in western region of Ukraine, where it found at the first time at 2009. There are number of rare xerothermophile *Noctuoidea* species found recently: *Eublemma ostrina* (Huebner, 1808), *Pechipogo plumigeralis* (Huebner, 1825), *Catocala conversa* (Esper, 1787), *Lamprosticta culta* (Denis and Schiffermueller, 1775), *Periphanes delphinii* (Linnaeus, 1758), *Actinotia radiosa* (Esper, 1804) at Akli Hegy (Geryak, 2010); *Callopistria latreillei, Episema glaucina, Chersotis multangula* at Czorna Hora (Nowacki, Bidychak, 2009; Nowacki et al., 2010).

The volcanic hills of Transcarpathian Lowland is famous by its unique as for Ukrainian Carpathians Submediterranean (Pannonic) wood vegetation with participation of *Quercus cerris, Q. dalechampii, Q. polycarpa, Fraxinus ornus, Tilia tomentosa, Staphylea pinnata, Cornus mas, Ligustrum vulgare* etc. (Kish et al., 2006; Stoyko, 2009). There are last plots of Pannonic xeric grasslands in Transcarpathia remained on some these hills. Most of specific Mediterranean or Steppe moth species are associated with its formations, but their

future survival both with unique ecosystems here is rather doubtful. Some present kinds of human activity in this area have been causing a serious threat for regional biodiversity at the close perspective. It is concerning to open mining (especially at Bereg Uplands) which has further continue, rapid oak woods cutting, recently activated re-mastering of xeric slopes for commodity vineyards, burnings of dried vegetation etc.

Another investigated point within *Querceta robori-petraeae* vegetation belts is **Kireshi** or famous Valley of Narcissi. There are humid to wet meadows in combination with alluvial *Salix* or other shrubs and remnants of oak woods presented. The humid environmental conditions determine significantly ecogeographic structure of the moth fauna:

5P 64T 21N 3S 3MT 4BM: 5U 55M 17X 22H.

There are rare hygrophile *Noctuoidea* species found, such as *Diachrysia zosimi* (Huebner, 1822), *Plusia putnami* (Grote, 1873), *Archanara geminipuncta* (Haworth, 1809), *Xylena vetusta* (Huebner, 1813), *Senta flammea* (Curtis, 1828), *Paradiarsia punicea* (Huebner, 1803), which not occurred elsewhere in investigated area. It is right also for Nemoral mesophile *Calyptra thalictri* (Borkhausen, 1790). However, there are many xerothermophile moth species characteristic to most dry and warm Transcarpathian localities occur. There are *Eriogaster lanestris* (Linnaeus, 1758), *E. catax* (Linnaeus, 1758), *Saturnia pyri* (Denis & Schiffermueller, 1775), *S. pavoniella* (Scopoli, 1763), *Drymonia querna* (Denis & Schiffermueller, 1775), *Dysauxes ancilla* (Linnaeus, 1767), *Cucullia lychnitis* (Rambur, 1833), *Heliothis peltigera* (Denis & Schiffermueller, 1775) as well as rare Steppe species *Lygephila lusoria* (Linnaeus, 1758), *Cucullia lanceolata* (Villers, 1789). Thus, unique combination of hygrophile and xerothermophile elements of diverse biogeographic origin has result as very rich moth fauna with 349 species found totally.

Following three points are representing lower parts of *Fageta sylvaticae* vegetation belts. **Mala Uholka** point situated closely to famous Uholka massif of virgin beech forest, but the species diversity of its moth fauna is much poor than in almost woodless Kireshi site.

There are 301 species found and ecogeographical structure of its composition is rather "standard":

5P 66T 20N +S 2MT 6BM: 6U 66M 10X 18H.

There are not any species occurred only at this point, but Boreomontane species (12) become to consist a visible part in the structure as well as parts of Mediterranean or Steppe species (totally 6) is decreasing considerably in comparison with localities of *Querceta robori-petraeae* vegetation belts. The low habitat diversity of the site which presented by mesophile beech forest with its clearings and margins at general is rather most important cause of relatively mediocre character of local moth fauna.

Unlike of Mala Uholka the **Kuzij** is most interesting by the moth fauna among the points situated within *Fageta sylvaticae* vegetation belts. It situated near Tisa River Valley at the western foothills of Marmarosh Mts, which are rising rapidly from 350 to 1090 m altitude at this place. It is the zone of sharply defined transition between Upper Tisa Depression with *Querceta robori-petraeae* vegetation and higher mountain massifs of Interior Carpathians with *Fageta sylvaticae* and *Piceeta abietis* vegetation belts. The mountains of Marmarosh built with hard metamorphic rocks and have rapid stony slopes. These features as well as complicated relief with barrens of carbonate rocks cause mosaic pattern of distribution of the habitats and vegetation communities with its rich biodiversity. As an example of that diversity, there is unique fact of occurrence of *Quercetum petraeae* forest community at the Tempa Mt near 1000 m altitude known (Stoyko, 2009).

The Kuzij point surrounded by rapid slopes of the same named stream valley, which covered by plentiful broadleaf forest of *Fagus sylvatica* with participation of *Quercus robur*, *Carpinus betulus*, *Acer pseudoplatanus*, *Fraxinus excelsior* and *Tilia cordata*. There are open mesophile grassy clearings and margins as well as fragments of the damp riverside woods and coppice of *Alnus glutinosa*, *A. incana* and *Ulmus laevis* in immediate environs.

There are 361 species moth species in species composition, and it is largest amount found among the points within *Fageta sylvaticae* vegetation belts:

5P 62T 21N 1S 3MT 8BM: 5U 60M 13X 21H +TF.

As it seen, the species structure has more diverse character than that it is at Mala Uholka point. This richness and diversity caused, on the one hand, by availability of damp woodland habitats, which attract many hygrophile species. As result, there is largest amount of nemoral hygrophiles among all of investigation points (55) and almost largest - of hygrophiles generally (77). On the other hand, near Tisa River Valley playing a role of ecological corridor by which Mediterranean, Steppe or other xerothermophile species have to penetrate into cooler mountain terrains. Thus there are 10 Mediterranean, 4 Steppe and 48 generally xerothermophile species found at Kuzij in comparison with 5, 1 and 32 such species accordingly at Mala Uholka point. Another characteristic feature of this site is large amount of Boreal and Boreomontane species (totally 30), which is caused both by local environmental conditions (situation in the damp and relatively cool valley) and biogeographic influence of near higher mountain terrains. It is worth to note, that the biogeographic barrier effect also sharply defined at the site. For example, there are few xerothermophile moth species characteristic to Transcarpathian Lowland localities occurred at the near vicinity of Kuzij - the Luh village, which situated at open to Upper Tisa Depression SW foothills of the same mountain massif, but never found at Kuzij: Saturnia pyri, Lamprosticta culta, Agrochola laevis (Huebner, 1803), Dryobotodes eremita (Fabricius, 1775).

The species diversity of moth fauna at the **Rakhiv** point is less rich than at Kuzij. The point has similar environmental surrounding but it situated at 50 m higher vertically by Tisa River and after the series of its sharp meanders within strict and squeezed by mountains valley. The climatic conditions there are also cooler than at Kuzij site.

There are 317 moth species found:

5P 66T 16N 1S 2MT 10BM: 6U 65M 8X 21H +TF.

There is considerable decrease of the parts and amounts both of Nemoral and xerothermophile elements becomes – from 76 and 48 species at Kuzij to 52 and 24 at Rakhiv accordingly. It is associated probably both with climatic condition changes and the lesser availability for the species penetrating from Upper Tisa Depression, which caused by the valley relief. It looks like the next biogeographic barrier becomes through mentioned 50 m altitude rise.

There are two rare in Ukrainian Carpathians Temperate species caught only at this point: *Phyllodesma ilicifolia* (Linnaeus, 1758) and *Pericallia matronula* (Linnaeus, 1758).

Another 2 points **Keveliv** and **Ust-Hoverla** situated also in Tisa or Bila Tisa river valleys within *Fageta sylvaticae* vegetation belts but at much higher altitudes (585 and 650 m accordingly). There are 260 moth species found at Keveliv as well as 216 at Ust-Hoverla points: Keveliv – 6P 70T 13N 1MT 10BM: 7U 70M 4X 18H +TF;

Ust-Hoverla - 7P 70T 11N 1MT 11BM: 8U 72M 4X 16H +TF.

There is seen that the species diversity became decreasing rapidly with altitude rise. The Steppe and hygrothermophile species are absent totally at these points, and single Mediterranean species occur. There are small number of mostly Temperate xerothermophiles penetrates into these mountain terrains, but the parts and amounts of Nemoral elements in species compositions decreased at 1.5-2 times in comparison with Rakhiv point.

The **Czorna Tysa** point presents another qualitative change in the structure of moth species composition. Despite it situated ultimately within *Fageta sylvaticae* vegetation belts by its average altitude intervals (Stoyko, 2009), there are belts descended at this site because of situation in cold and almost closed for warm SW air masses valley in uppers of Tisa River, between Svydovets and Gorgany Mts. Thus, there is vegetation of *Piceeta abietis* belts dominate as well as *Picea abies* in surrounding forest communities. There are also damp meadows and riverside coppice of *Alnus incana* and *Salix spp*. presented near the point.

There are 199 moth species found:

8P 68T 7N 1MT 17BM: 9U 70M 3X 16H 2TF 1A.

There are Nemoral species decreasing naturally, and a few of Mediterranean are widespread migrants, such as *Agrius convolvuli* (Linnaeus, 1758) or *Mythimna vitellina* (Huebner, 1808). But there is largest amount of Boreoalpine, in wider sense (B+BM+A), species (33) among all of investigation points, as well as all 4 tyrfophiles occurring in Upper Tisa River Basin found. There are such specific Boreomontane species as *Cosmotriche lobulina* (Denis & Schiffermueller, 1775), *Parasemia plantaginis* (Linnaeus, 1758), *Syngrapha interrogationis* (Linnaeus, 1758), *Acronicta menyanthidis* (Esper, 1789), *Cucullia lucifuga* (Denis & Schiffermueller, 1775), *Calliergis ramosa* (Esper, 1786), *Apamea rubrirena* (Treitschke, 1825), *Lithomoia solidaginis* (Huebner, 1803) characteristic to *Piceeta abietis* both with Subalpine vegetation belts. The Boreal tyrfophile species *Lycophotia porphyrea* (Denis and Schiffermueller, 1775) both with Alpine *Euxoa birivia* (Denis and Schiffermueller, 1775) found only at this point.

The moth species composition has furthermore decrease through the rising up to the tree line. There are 148 species found at **Pozhezhevska** point, which situated at the border of *Piceeta abietis* and *Pineta mugi / Prata subalpina* vegetation belts:

11P 57T 6N 1S 4MT 21BM: 14U 62M 7X 14H 2TF 1A.

There are largest parts in the species composition both Temperate and Polyzonal ECs consist (101 species or 68% totally), but next richest are Boreal and Boreomontane ECs with its 31 species totally (including single rare Alpine species *Apamea maillardi* (Geyer, 1834). Most of species are characteristic for *Piceeta abietis* belt generally, but there are some interesting finds occur. The continental Steppe species *Cucullia pustulata* (Eversmann, 1848) [= *fraterna* auct.] was found there at 2007 at the first time in Ukrainian Carpathians, as well as Boreomontane *Apamea illyria* (Freyer, 1846) at 2008 (Geryak, Bidychak, 2009).

The point is interesting by its situation on the migratory way through highest chains of Carpathians. There are Mediterranean vagrants such as *Acherontia atropos* (Linnaeus, 1758) or *Hyles livornica* (Esper, 1780) occur during its migrations to north. The last mentioned species observed there in number near 100 individuals during a few night hours in August 2007. There are another Mediterranean migrants or xerothermophiles of other origin registered, which not occurred generally in the lower mountain terrains: *Cucullia lactucae* (Denis and Schiffermueller, 1775), *Heliciverpa armigera* (Huebner, 1808), *Dichagyris flammatra* (Denis and Schiffermueller, 1775), *Rhyacia simulans* (Hufnagel, 1766) etc. (Geryak, Bidychak, 2009). It looks like peculiar biogeographic inversion, where some xerothermophile species occur in the cold high mountain terrains more often than in the lower and warmer areas.

The last considered point is **Pip Ivan** situated near the border of Subalpine and Alpine belt of Marmarosh Mts. Actually, there was not a single point because of investigations were

carrying out with mobile light trap and screen within wider vertical scale from 1600 to 1850 m altitude or even higher (Geryak, Bidychak, 2009). There were moth fauna naturally poor with 47 species found only:

23P 47T 4N 11MT 15BM: 38U 45M 6X 9H 2TF.

The most of those species are Polyzonal and Temperate ubiquists or other widespread elements, including few Mediterranean migrants. Most interesting find there was Boreomontane xerophile (or xeromontane) species *Chersotis rectangula* (Denis and Schiffermueller, 1775) which not found in the region elsewhere (Geryak, Bidychak, 2009). At the same time, the absence of Alpine species there is common for Ukrainian Carpathians fact. The question of its potential distribution is still remains opened (Kanarskyi, 2009).

CONCLUSIONS

1. There are 534 moth species found in investigated area during the research, including 16 species of *Drepanoidea*, 39 - Bombycoidea and 479 - Noctuoidea. The row of recent finds of new for the regional fauna moth species shows that its composition not ascertained completely at present.

2. The species richness of moth fauna is not decreasing gradually with altitude rise. Its amounts by the localities remain near the same (about 300-400 species) within lower parts of *Fageta sylvaticae* vegetation belts as it is in lowland *Querceta robori-petraeae* belts up to 450 m approximately. This limit is evidently coincident with an average upper limit of relatively common forest communities containing *Quercus* sp. in Upper Tisa River Basin. After the species richness decreases rapidly to about 210–260 species in the higher parts of *Fageta sylvaticae* belts and further to 150–200 species within *Piceeta abietis* belts. There are near 100 species for Subalpine and less than 50 species for Alpine belts localities characteristic.

3. The general trend in changes of ecogeographic structure of the moth species composition in the way to rise up by altitude consists in the decrease of the parts and amounts of mostly xerothermophile Mediterranean, Steppe and Nemoral species as well as parts of Boreal or Boreomontane species increase. However, these changes have not strictly determined by altitude, because local environmental conditions such as habitat diversity, microclimate or physical barriers might have much significant role in the species distribution.

4. The most original elements in the moth species composition with large number of rare and locally distributed species are characteristic to the sites within *Querceta roboripetraeae* vegetation belt, where there are lot of Nemoral, Steppe, Mediterranean both xerothermophile and hygrophile species. These elements are more or less gradually diminishing by altitude rise, and the "standard" widespread Temperate or Nemoral mesophiles become prevailing. The original features of the species composition within upper *Fageta sylvaticae* and *Piceeta abietis* vegetation belts are supported by generally not very numerous Boreal or Boreomontane species as well as thermophile species penetrating from the lower terrains. The species composition of high mountain sites situated above the tree line is most "primitive" and it consists of Polyzonal and Temperate ubiquists or other widespread elements mainly, including few Mediterranean migrants.

5. There is not visible impoverishment of the general species diversity within investigated area determined in about 100-year retrospective, but some kinds of human activity, especially open mining or oak woods cutting in Transcarpathian Lowland and its volcanic hills, causing serious threat for regional diversity of moth fauna as well as unique xeric or floodplain woodland and grassland ecosystems. These habitats need protection at the first turn.

AKNOWLEDGEMENTS

The authors wish to thank the all who were assisting us at the field research.

We especially grateful for the kind assistance or participation in collecting work to following people: Dmytro Sukhariuk, Vasyl Pokyn'chereda and Mykhailo Mojsiuk (CBR, Rakhiv); Ivan Yarema, Sergij Verbytskyi and Omelyan Gapchuk (Institute of Geophysics NAS of Ukraine, Lviv); Yurii Holobin (Biological Station of IEC, Vorokhta); Pavlo Savytskyi, Mykhailo Gomba, Svitlana and Leonid Pokrytiuk (Beregovo).

AUTHORITY NOTES

The conception of the paper as well as methodological processing and generalization of presented materials belong principally to Yu.Kanarskyi. The particular interpretations with analysis of diverse ecological and faunal aspects of the species are authorities of Yu. Geryak (*Noctuoidea*) and E.Lyashenko (*Drepanoidea* and *Bombycoidea*) mainly. The materials are collecting in the framework of common field research with all authors. All original zoological materials of *Noctuoidea* are processing by Yu.Geryak.

REFERENCES

- 1. D. J. Carter, B. Hargreaves, 1987 Raupen und Schmetterlinge Europas und ihre Futterpflanzen. Hamburg & Berlin, Parey: 1-292
- A. F. Emelyanov, 1974 Predlozhenija po klassifikatsii i nomenklature arealov [The proposals to the classification and nomenclature of distribution ranges]. Entomological Survey, Vol. 53 (3): 497-522 (in Russian)
- 3. M. Fibiger, 1990 Noctuidae Europaea. Vol. 1. Noctuinae I. Sorø, Entomological press: 1-208
- 4. M. Fibiger, 1993 Noctuidae Europaea. Vol. 2. Noctuinae II. Sorø, Entomological press: 1-230
- 5. M. Fibiger, 1997 Noctuidae Europaea. Vol. 3. Noctuinae III. Sorø, Entomological press: 1-418
- M. Fibiger, H. Hacker, 2004 Systematic List of the Noctuoidea of Europe (Notodontidae, Nolidae, Arctiidae, Lymantriidae, Erebidae, Micronoctuidae and Noctuidae), Esperiana, Bd.11: 83-172
- 7. M. Fibiger, H. Hacker, 2007 Noctuidae Europaea. Vol. 9. Amphipyrinae, Condicinae, Eriopinae, Xyleninae. Sorø, Entomological press: 1-410
- M. Fibiger, L. Ronkay, A. Steiner, A. Zilli, 2009 Noctuidae Europaea. Vol. 11. Pantheinae, Dilobinae, Acronictinae, Eustrotiinae, Nolinae, Bagisarinae, Acontiinae, Metoponinae, Heliothinae and Bryophilinae. Sorø, Entomological press: 1-504
- M. Fibiger, L. Ronkay, J. L. Yela, A. Zilli, 2010 Noctuidae Europaea. Vol. 12. Rivulinae Phytometrinae and Micronoctuidae, including Supplement to Noctuidae Europaeae, vols 1-11. Sorø, Entomological press: 1-451
- Yu. Geryak, 2010 Luskokryli nadrodyny Noctuoidea (Insecta, Lepidoptera) Zakarpat'skoi oblasti [The Noctuoids (Insecta, Lepidoptera) of Transcarpathian region]. Scientific Bulletin of Uzhgorod University (Ser. Biology), vol.29: 126-139 (in Ukrainian)
- Yu. Geryak, R. Bidychak, 2009 Luskokryli noktuoidnoho kompleksu (Insecta, Lepidoptera, Noctuoidea) vysokohirya Ukrainskykh Karpat [The moths of Noctuoid complex (Insecta, Lepidoptera, Noctuoidea) of the high-mountain areas of Ukrainian Carpathians]. Bulletin of Vasyl Stefanyk Precarpathian National University (Ser. Biology), Ivano-Frankivsk, vol.14: 39-57 (in Ukrainian)
- 12. Yu. Geryak, Yu. Kanarskyi, 2008 Pro rezultaty doslidzhen' luskokrylykh (Lepidoptera) provedenykh na terytorii KBZ u 2008 r. [To the results of investigations of the Lepidoptera which are carried out in CBR at 2008]. Chronicle of Nature of the Carpathian Biosphere Reserve, Rakhiv, Vol. 31: 221-239 (in Ukrainian)
- B. Goater, L. Ronkay, M. Fibiger, 2003 Noctuidae Europaea. Vol. 10. Catocalinae & Plusiinae. Sorø, Entomological press, 2003: 1-452

- H. Hacker, L. Ronkay, M. Hreblay, 2002 Noctuidae Europaea Vol. 4. Hadeninae I. Sorø, Entomological press, 2002: 1-419
- Yu. Kanarskyi, 2009 Poshyrennya alpijskoho kompleksu dennykh luskokrylykh (Lepidoptera, Diurna) v Ukrainskykh Karpatakh [The distribution of the butterflies (Lepidoptera, Diurna) of Alpine complex in Ukrainian Carpathians]. Proceedings of State Museum of Natural History, Lviv, vol.25: 171-176 (in Ukrainian)
- 16. R. Kish, E. Andrik, V. Mirutenko, 2006 Habitats of Natura 2000 in the Transcarpathian Lowland, Uzhgorod, Art Line: 1-64
- O. L. Kryzhanovskii, 2002 Sostav i rasprostranenije entomofaun zemnovo shara [The composition and distribution of entomofauns of the globe]. Moscow, Soc. Sci. Issues M : 1-237 (in Russian)
- O. Kudrna, 1986 Aspects of the conservation of butterflies in Europe. Butterflies of Europe, Wiesbaden, Aula-Werlag, vol. 8: 1-323
- 19. E. Lyashenko, 2009a Pro pershu znakhidku novoho ridkisnoho vydu pavynoochky maloi pivdennoi (Lepidoptera, Saturniidae) v Ukraini [To the first find of the novel rare species Southern Small Emperor Moth (Lepidoptera, Saturniidae) in Ukraine]. Proc. of Intern. confer., devoted to 20th anniv. of "Sinevir" NNP (Sinevir, Oct.1-3, 2009): 123-124 (in Ukrainian)
- E. Lyashenko, 2009b Vydovyj sklad, chyselnist' ta biotopichnyj rozpodil brazhnykiv (Lepidoptera, Sphingidae) Zakarpats'koi obl. [The species composition, number and habitat distribution of the Hawkmoths (Lepidoptera, Sphingidae) in Transcarpathion region]. Scien. Bulletin of Uzhgorod University (Series Biology), vol.25: 167-170 (in Ukrainian)
- J. Macek, J. Dvorak, L.Traxler, V. Cervenka, 2007 Motyli a housenky stredni Evropy. Nocní motyli I [The butterflies, moths and caterpillars of Central Europe. Moths I], Praha, Academia: 1-376 (in Czech)
- 22. J. Macek, J. Dvorak, L.Traxler, V. Cervenka, 2008 Motyli a housenky stredni Evropy. Nocní motyli II muroviti [The butterflies, moths and caterpillars of Central Europe. Moths II the Noctuids], Praha, Academia: 1-492 (in Czech)
- 23. K. Novak (ed), 1969 Metody sberu a preparace hmyzu [The methods of collecting and preparation of the insects], Praha, Academia: 1-244 (in Czech)
- 24. J. Nowacki, 1998 The Noctuids (Lepidoptera, Noctuidae) of Central Europe, Bratislava: 1-551
- 25. J. Nowacki, R. Bidychak, 2009 The Noctuid moths (Lepidoptera, Noctuidae) new and rare for the fauna of Zakarpatie, Ukraine. Polish journal of entomology, Bydgoszcz, Vol. 78: 319-322.
- J. Nowacki, R. Bidychak, K. Palka, 2010 Callopistria latreillei (Duponchel, 1827) new for Ukraine fauna and several rare species of noctuid moths (Lepidoptera, Noctuidae). Polish journal of entomology, Bydgoszcz, Vol. 79: 77-80.
- 27. G. Ronkay, L. Ronkay, 1994 Noctuidae Europaea Vol. 6. Cuculliinae I. Sorø, Entomological press: 1-282
- G. Ronkay, L. Ronkay, 1995 Noctuidae Europaea Vol 7. Cuculliinae II. Sorø, Entomological press: 1-224
- 29. S. M. Stoyko, 2009 Oak forests of the Ukrainian Carpathians: Ecological Peculiarities, Restoration, Conservation, Lviv: 1-220 (in Ukrainian)
- 30. A. Zilli, L. Ronkay, M. Fibiger, 2005 Noctuidae Europaea Vol. 8. Apameini. Sorø, Entomological press: 1-323

AUTUMN DIET AND TROPHIC RELATIONS OF JUVENILE BROWN TROUT (SALMO TRUTTA), RAINBOW TROUT (ONCORHYNCHUS MYKISS) AND EUROPEAN GRAYLING (THYMALLUS THYMALLUS) IN THE SHIPOT RIVER (UKRAINE)

Svitlana KRUZHYLINA* and Alexander DIDENKO*

* Institute of Fisheries of the National Academy of Agrarian Sciences of Ukraine, Obukhivska Str. 135, 03164 Kiev, Ukraine, sveta_kru@ukr.net

KEYWORDS: Salmo trutta, Oncorhynchus mykiss, Thymallus thymallus, diet composition, prey selection, diet overlap

ABSTRACT

Native brown trout (*Salmo trutta*), European grayling (*Thymallus thymallus*) and nonnative rainbow trout (*Oncorhynchus mykiss*) coexist in some rivers of the Ukrainian Carpathians. Their diet and trophic relationship were studied for the Shipot River, which is located in the Transcarpathian region of Ukraine. All species consumed mainly insect larvae. The most important prey both by number and biomass in brown trout and European grayling diets were Ephemeroptera and Trichoptera larvae, while Chironomidae and Ephemeroptera larvae were more abundant in rainbow trout diet. There is a possibility of competition among these salmonids as biomass of prey invertebrates in the river is relatively low (9.5 g/m²). The highest Shorygin's diet overlap indices were observed between brown trout and European grayling (65.5%), and they were slightly lower between rainbow trout and European grayling (60.0%), and rainbow and brown trout (58.5%). Ephemeroptera larvae were responsible for the highest diet overlap between brown trout with European grayling (26.7) and brown trout with rainbow trout (21.5).

RESUMEN: La dieta en el otoño y relaciones tróficas de juveniles de la trucha marrón (Salmo trutta), trucha arco iris (Oncorhynchus mykiss), y el tímalo europeo (Thymallus thymallus) en el río Shipot, Ucrania.

La trucha nativa marrón (Salmo trutta), el tímalo europeo (Thymallus thymallus) y la trucha no nativa arco iris (Oncorhynchus mykiss) coexisten en algunos ríos de los Cárpatos ucranianos. Su dieta y sus relaciones tróficas fueron estudiadas para el río Shipot, que se encuentra en la región de Transcarpacia de Ucrania. Todas las especies consumen principalmente larvas de insectos. Las presas más importantes, tanto por el número y la biomasa en las truchas marrones y tímalo europeas fueron las larvas de Ephemeroptera y Trichoptera, mientras que los Chironomidae y las larvas de Ephemeroptera fueron más abundantes en la dieta de la trucha arco iris. Hay la posibilidad de competencia entre los salmónidos, ya que la biomasa de los invertebrados presa en el río es relativamente baja (9,5 g/m2). El mayor traslape de las dietas del índices Shorygin se observó entre la trucha y el tímalo Europeo (65,5%), y fue ligeramente inferior entre la trucha arco iris y el tímalo Europeo (60,0%), y la trucha arco iris y trucha marrón (58,5%). Las larvas de Ephemeroptera fueron los responsables del traslape más alto de la dieta entre la trucha marrón con el tímalo Europeo (26,7) y la trucha marrón con la trucha arco iris (21,5).

REZUMAT: Dieta de toamn i rela iile trofice ale juvenililor de p str v indigen (*Salmo trutta*), p str v curcubeu (*Oncorhynchus mykiss*) i lipan (*Thymallus thymallus*) din râul ipot (Ucraina).

Speciile autohtone p str v indigen (*Salmo trutta*) i lipan (*Thymallus thymallus*) convie uiesc în câteva râuri carpatice cu p str vul curcubeu alohton (*Oncorhynchus mykiss*). Dieta lor i rela iile trofice au fost studiate în râul ipot din regiunea transcarpatic a Ucrainei. Toate speciile se hr nesc cu larve de insecte. Prada principal , atât ca num r cât i ca biomas , a p str vului indigen i a lipanului este constituit din larve de Ephemeroptere i de Trichoptere, pe când Chironomidele i Ephemeropterele sunt mai abundente în dieta p str vului curcubeu. Exist posibilitatea unei competi ii între cele trei salmonide, inând cont c biomasa nevertebratelor prad din râu este relativ mic (9.5 g/m²). Cele mai mari valori ale indicelui de suprapunere a dietei al lui Shorygin au fost observate între p str vul indigen i lipan (65.5%) i între p str vii indigen i curcubeu (58.5%). Larvele de Ephemeroptere au fost responsabile pentru cea mai mare parte a suprapunerii dietelor între p str vul indigen i lipan (26.7%) i între p str vii indigeni i curcubeu (21.5%).

INTRODUCTION

Transcarpathian watercourses within Ukraine include about 9400 rivers and streams of total length of more than 19000 km (Shmidt, 1978). These watercourses, which belong to the Tisza River basin, are unique ecosystems with the highest diversity of fish species in Ukraine, and contain populations of three native salmoniformes (brown trout, Salmo trutta L., 1758; Danube salmon, Hucho hucho L., 1758; and European grayling, Thymallus thymallus L., 1758). Historically, salmonids were abundant in the Transcarpathian region in the beginning of the 20th century, when brown trout were commercially harvested from rivers at rates of 21 to 110 kg/km annually (Protasov, 1948). From the 1940s, stocks of Transcarpathian salmonids catastrophically declined because of negative anthropogenic effects on local ecosystems. These effects included alteration of hydrological, chemical, and hydrobiological regimes through hydrotechnical building, timber rafting, water pollution, and over-fishing; which altered typical salmonid biotopes (Movchan, 2000). Currently, two species (Danube salmon and European grayling) are listed as endangered in the Red Book of Ukraine, which is an official State document established for documenting rare and endangered species of animals and plants that exist within the territory of Ukraine. Brown trout is widespread in many Transcarpathian rivers; however, its stocks are at a very low level in the majority of watercourses.

Rainbow trout, *Oncorhynchus mykiss* (Walbaum, 1792), which are native to North America, were first introduced in Carpathian rivers of Ukraine at the end of the 19th century (Pavlov, 1980). This was followed by several subsequent introductions with the goal of increasing fish productivity. Currently, rainbow trout are the most common cultured species at specialized trout farms, which within Ukraine are traditionally located mainly in the Carpathian region. As these farms usually discharge water into nearby watercourses, cultured fish can escape into the wild, where they can threaten local fish stocks (Oscoz, 2005). Rainbow trout were also artificially stocked in a number of Transcarpathian rivers by local angler organizations for recreational fly fishing. Natural reproduction of rainbow trout has not been observed in streams of the Ukrainian Carpathians but stocked and escaped can affect native fish populations through predation and competition for food or space (Lucas, 2008).

Thus, for effective fisheries management of Carpathian rivers and conservation of native species, knowledge of interactions between native and non-native fishes is important. Factors that significantly affect fish survival and propagation, are feeding conditions and trophic relationships.

Many studies have examined feeding of stream salmonids including brown trout, rainbow trout, and European grayling (Evsin and Ivanov, 1979, Zadorina, 1988, Kara and Alp, 2005, Oscoz et al., 2005, Kukuła and Bylak, 2007). According to these studies, food of these fishes consists of insect larvae and pupae, among which the most important are Trichoptera, Ephemeroptera, Simuliidae, Coleoptera, Plecoptera, Chironomidae, and terrestrial species. Their diet often significantly overlaps, which can result in strained trophic relationships between them at low biomasses of food organisms. No studies have examined feeding and food relationships of salmonids in streams of the Ukrainian Carpathians. The goal of our study was to investigate diet and trophic relationships of co-existing native brown trout and European grayling and non-native rainbow trout in a Transcarpathian river.

MATERIAL AND METHODS

This study was conducted in September 2009 in the Shipot River (48° 44' N, 25° 50' E), which is a 18 km long tributary of the Tur'ya River (Tisza River basin, Transcarpathian region, Western Ukraine) (Fig. 1). This is a typical mountain watercourse, containing boulder-cobble substrates and a stream channel with alternate riffle-pool habitats. The investigated stream reach had a mean depth of 36 cm and a mean wetted-width of 5 m. The current velocity was 1.8 m/s, water temperature 10°C. There was a fish farm in the middle stretch of the Shipot River, where farmed fish (mainly rainbow trout of different age groups) frequently escape into the watercourse.

Fish were collected in a 150-m long river reach after a mass kill caused by a highvoltage AC electrofishing device deployed by poachers. This incident occurred during the night and was reported to the local fish protection inspection unit. All seized fish were identified, measured to the nearest mm (fork length), weighed to the nearest g, and stomachs removed and preserved in a 4% formalin solution. Stomach content analysis was performed in the laboratory under stereoscopic microscope (4.8x - 36x magnification). Prey items were sorted and identified to the lowest possible taxonomic level as well as counted and weighed by groups on an electronic analytical balance with an accuracy of 0.001 g.

Simultaneously with fish collection, zoobenthos was sampled for determination of its qualitative and quantitative composition. Invertebrates were collected using a Surber sampler $(25 \times 25 \text{ cm} \text{ frame size}; 0.25 \text{ mm mesh size})$. The sampler was deployed according to requirements of the EU standard (EN 28 265: 1994). Ten samples were collected randomly on the same 150 m reach of the stream and preserved in a 4% formalin solution until examination. Analysis of aquatic invertebrates was performed using the same methods as stomach content analysis.

Mean percent compositions of prey items by number and by weight were calculated for each fish species. In total, 38 stomachs of three species were processed. For characterizing fish feeding intensity, the gut fullness index (GFI ($^{\circ}/_{ooo}$) = [prey weight / fish weight] × 1000) was used (Windell, 1971). The Fulton condition factor was calculated according to formula: C = (W/L³) × 10,000 (Anderson, 1996).



Figure 1: Location of the Shipot River and sampling point.

In order to estimate selection of prey organisms by fishes, the Ivlev's selectivity index (Ivlev, 1955) was used:

$$=\frac{\mathbf{r}_{i}-\mathbf{p}_{i}}{\mathbf{r}_{i}+\mathbf{p}_{i}}$$
, where

 r_i – percent of prey i weight in the stomach contents;

 p_i – percent of prey i weight in the sample of invertebrates from the environment. Diet overlap (DO) was calculated according to the Shorygin (1952) formula:

$$DO = \sum_{i=1}^{n} \min(p_{ij}, p_{ik}), \text{ where }$$

p – portion of *i* of *n* prey species (by weight) in two compared fish species *j* and *k*. This index ranges from 0% (no overlap) to 100% (complete overlap). Total diet overlap index was considered significant, if DO 40% (Ross, 1986).

RESULTS

Five fish species, including three salmonids: brown trout (n=15), European grayling (n=12), and rainbow trout (n=11) were collected on the sampling site. Brown trout (8-13 cm) and rainbow trout (8-11 cm) were represented only by young-of-the-year, while there were several age groups (0+ - 1+) of European grayling (11-16 cm). Other species, which were collected at this location, included Carpathian barbel (*Barbus carpathicus* Kotlik, Tsigenopoulos, Rab et Berrebi, 2002) (n=57) and Siberian sculpin (*Cottus poecilopus* Heckel, 1837) (n=4).

Major prey organisms in the brown trout diet were aquatic insect larvae, which composed 93% by number (range 83% to 100%) and 73% by weight (range 54% to 95%) of the total stomach content.. Terrestrial insects and Gammaridae comprised insignificant portions of the diet. Among insect larvae, Ephemeroptera (52% by number and 42% by weight) and Trichoptera (15% by number and 19% by weight) dominated in the stomach contents. Chironomidae larva (22%) comprised a significant proportion by number of the brown trout stomach content, while they made up a much lower percentage by weight (9%). The portion of other insects in brown trout diets did not exceed 3% by number and 2% by weight (Table 1).

Dray organisma	Fish species						
Prey organisms	Brown trout	Rainbow trout	European grayling				
Oligochaeta	0 / 0	0 / 0	0.2 / 0.1				
All insects:	94.2 / 75.3	99.7 / 95.1	99.3 / 84.8				
Aquatic insect larvae	93.3 / 72.7	97.2 / 91.1	95.8 / 80.3				
Odonata	0.2 / 0.2	0 / 0	0 / 0				
Ephemeroptera	52.4 / 41.6	28.0 / 33.4	40.8 / 28.7				
Plecoptera	0.4 / 0.3	0.5 / 2.3	1.4 / 1.8				
Coleoptera	0.4 / 0.6	0 / 0	0.8 / 1.0				
Trichoptera	15.0 / 19.2	10.0 / 19.6	26.5 / 36.1				
Diptera larvae (Simuliidae)	2.9 / 1.8	1.1 / 1.1	1.1 / 0.7				
Chironomidae	22.0 / 9.0	57.6 / 34.7	25.2 / 12.0				
Terrestrial insects	0.9 / 2.6	2.5 / 4.0	3.5 / 4.5				
Plecoptera	0 / 0	0 / 0	1.2 / 0.1				
Simuliidae	0.9 / 2.6	2.5 / 4.0	2.3 / 4.4				
Crustacea (Gammaridae)	5.8 / 4.4	0.3 / 0.8	1.7 / 1.0				
Digested remains	0.0 / 20.3	0.0 / 4.1	0.0 / 14.2				

Table 1: Diets of brown trout, rainbow trout, and European grayling in the Shipot River. September, 2009 (% by number / % by weight).

Ephemeroptera larvae in the stomach content by weight were mainly represented by *Centroptilum* sp. (the part of which in the brown trout diet ranged from 0 to 59%, or 27.1% on average), *Ecdyonurus* sp. (0-8%, 2.3% on average), and *Chitonophora* sp. (0-17%, 6.6% on average), while Trichoptera larvae were represented mainly by *Hydropsyche pellucidula* (0–50\%, 19.2% on average).

Gut fullness indices of individual specimens ranged from 45.6 / to 141.0 / (93,1 / on average). The Fulton condition factor was from 1.2 to 1.4. Weight of the stomach contents fluctuated from 41 mg to 266 mg (118 mg on average) and depended on individual fish size and weight.

Rainbow trout also consumed mainly aquatic insect larvae, which on average composed 97% by number (range 92% to 100%) and 91% by weight (range 83% to 98%) in the stomach content. Terrestrial insects and Gammaridae did not contribute significantly to rainbow trout feeding. Among aquatic insect larvae, dominant preys were Chironomidae (58% by number and 35% by weight) and Ephemeroptera (28% by number and 33% by weight), Trichoptera larvae were less important (10% by number and 20% by weight), and other insect larvae contributed only a small portion (Table 1).

Ephemeroptera larvae in the rainbow trout gut content by weight were mainly represented by *Centroptilum* sp. (1-19%, 9.3% on average), *Chitonophora* sp. (4-12%, 8.4%) on average), and *Heptagenia* sp. (0-16%, 4.6%) on average), while Trichoptera larvae were represented by *Hydropsyche pellucidula* (14–30\%, 19.6\%) on average).

Rainbow trout feeding intensity was significantly higher than that of brown trout. Gut fullness indices ranged from 529.4 / to 1244.1 / (876.7 / on average). The Fulton condition factor varied from 1.1 to 1.7. The stomach content weight ranged from 450 to 2115 mg (1080 mg on average) and significantly depended on individual fish size and weight.

European grayling consumed mainly aquatic insect larvae, which on average composed 96% by number (range 93% to 100%) and 80% by weight (range 66% to 90%). Terrestrial insects and Gammaridae also were not significant in the diet of this species. Dominant preys of European grayling were Trichoptera larvae (27% by number and 36% by weight) and Ephemeroptera larvae (41% by number and 29% by weight). Chironomidae larvae comprised 12% of the diet by weight, but 25% of the diet by number. Other insects comprised a much lower portion of the diet (Table 1).

Main Trichoptera larvae species in the European grayling stomach content by weight were *Hydropsyche pellucidula* (8–59% by biomass), *Sericostoma* sp. (0–6%, 1.1% on average), *Rhyacophila* sp. (0–8%, 1.5% on average), and *Potamophylax* sp. (0–3%, 0.6% on average). Among Ephemeroptera larvae, *Centroptilum* sp. (2-45%, 20.8% on average), *Chitonophora* sp. (0–2%, 0.2% on average), *Heptagenia* sp. (0–1%, 0.2% on average), and *Ecdyonurus* sp. (0–1%, 0.1% on average) were observed.

Feeding intensity of European grayling was higher than brown trout but significantly lower than rainbow trout. Gut fullness indices ranged from 126.9 / to 286.7 / and averaged 215.5 /. The Fulton condition factor was from 0.9 to 1.1. The stomach content weight of European grayling ranged from 197 mg to 1053 mg (451 on average) and depended on individual fish size and weight.

Plecoptera larvae were insignificant in the diet of the studied fishes. In stomach contents of brown trout they were represented by *Leuctra* sp. (0-1%) by weight); in rainbow trout by *Perla* sp. (1-8%) and *Leuctra* sp. (0-1%); and in European grayling by *Perla* sp. (0-6%), *Leuctra* sp. (0-1%), and *Perloides* sp. (0-0,4%). Terrestrial insects in stomachs of all studied fishes were represented mainly by Simuliidae, while Crustaceans by Gammaridae (0-6%; 0-2%; 0-5%, respectively for brown trout, rainbow trout, and European grayling by weight). In addition, Coleoptera larvae were observed in insignificant quantities in stomachs of brown trout and European grayling, while Odonata larvae were found in the brown trout stomach content only (Table 1).

In general, percent occurrence of Coleoptera and Trichoptera larvae in stomach contents of the studied fishes by weight was higher than their percent occurrence by number and vice versa for Chironomidae larvae.

The percent occurrence of Ephemeroptera larvae (33%) and Gammaridae (0.8%) in the stomach content of rainbow trout by weight were higher than those by number (28% and 0.3%, respectively) in contrast to the percente occurrence of these prey items in the stomach contents

of brown trout and European grayling, where their percent occurrence was lower by weight but higher by number. This indicated that rainbow trout selected larger specimens of these prey organisms than other two fish species.

The biomass of invertebrates in the Shipot River in autumn of 2009 was 9.5 g/m² at an abundance of 4430 individuals/m². By number, the most abundant were Chironomidae larvae, which composed 38% of all organisms. By biomass, the most important were Diptera larvae and Gammaridae, which composed respectively 33% and 22% of the total invertebrate biomass (Table 2). Diptera larvae included mainly *Atherix* sp. (15%) and Simuliidae species (12%).

Table 2:	Biomass	and	abundance	of	aquatic	invertebrates	in	the	Shipot	River.
September, 2009.										

				Group	of aquati	c inverte	brates			
Biological characteristics	Oligochaeta	All insects	Ephemeroptera larvae	Plecoptera larvae	Coleoptera larvae	Trichoptera larvae	Tipulidae larvae, Simuliidae larvae	Chironomidae larvae	Crustacea (Gammaridae)	Total
Abundance, ind./m ²	64	4048	576	672	64	688	368	1680	320	4432
Biomass, g/m ²	0.032	7.424	0.880	0.688	0.096	1.296	3.120	1.344	2.048	9.504
Abundance, %	1.4	91.4	13.0	15.2	1.5	15.5	8.3	37.9	7.2	100.0
Biomass, %	0.3	78.1	9.3	7.2	1	13.7	32.8	14.1	21.6	100.0

According to the estimated selectivity indices, the most preferred prey were *Centroptilum* sp. (0.90-0.96) and *Hydropsyche pellucidula* larvae (0.85-0.89), which were positively selected by all fishes. Brown and rainbow trout also selected *Chitonophora* sp. (0.63 and 0.70, respectively); rainbow trout also selected *Heptagenia* sp. (0.59) and Chironomidae larvae (0,42); while *Perla* sp. was selected by rainbow trout and European grayling (0.16 and 0.31, respectively) (Table 3). Alternatively, all studied fishes avoided Plecoptera and Simuliidae larvae as well as Gammaridae, while brown trout and European grayling also avoided Chironomidae larvae to some degree (Table 3).

2009.	•		
Prey organisms	Brown trout	Rainbow trout	European grayling
Oligochaeta	-1	-1	-0.63
Ephemeroptera	0.64	0.57	0.51
larvae	0.04	0.37	0.51
Centroptilum sp.	0.96	0.90	0.95
Chitonophora sp.	0.63	0.70	-0.70
Heptagenia sp.	-1	0.59	-0.75
Plecoptera larvae	-0.92	-0.52	-0.61
<i>Perla</i> sp.	-1	0.31	0.16
Leuctra sp.		-0.91	-0.90 -0.91

Table 3: Ivlev's selectivity indices of three salmonids in the Shipot River. September

Coleoptera larvae	-0.23	-1	0.01
Trichoptera larvae	0.17	0.18	0.45
Hydropsyche pellucidula	0.85	0.86	0.89
Sericostoma sp.	-1	-1	-0.11
Rhyacophila sp.	-1	-1	-0.92
Potamophylax sp.	-1	-1	-0.84
Simuliidae larvae	-0.75	-0.83	-0.90
Chironomidae larvae	-0.22	0.42	-0.08
Gammaridae	-0.66	-0.93	-0.91

176 S. Kruzhylina and A. Didenko – Salmo trutta, Oncorhynchus mykiss and Thymallus thymallus diet (169 ~ 182)

When comparing the stomach content composition of the studied fishes with the composition of available prey in the river, fish diet by weight was significantly dependent on abundance of invertebrates in the habitat (Fig. 2). Only percent occurrence of Plecoptera larvae in the diet of the studied fishes was significantly lower than their abundance in the river. Percent occurrence of individual prey organisms by weight in rainbow trout diet was correlated to their biomass in the river (r=0.76, p=0.028). However, no similar correlation was observed for brown trout and European grayling (r=0.23, p>0.1 and 0.35, p>0.1, respectively).

The correlation was somewhat higher between the percent occurrence of prey organisms in the diet by number and their abundance in the river: r=0.88 (p=0.04) for rainbow trout, r=0.40 (p>0.1) for brown trout, and r=0.55 (p>0.1) for European grayling.

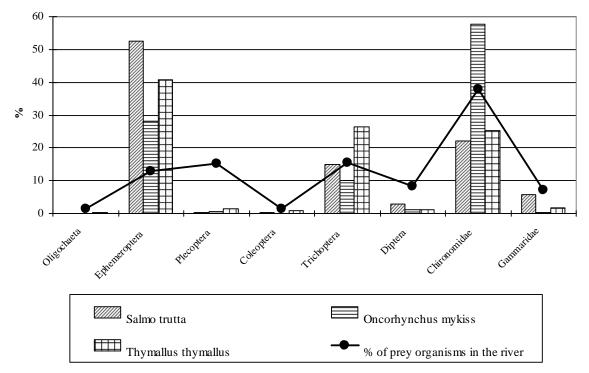


Figure 2: Relationship between the diet composition of three salmonids (% by number) and abundance of prey organisms in the river (ind./m²).

The highest total diet overlap indices in the Shipot River in autumn were observed between brown trout and European grayling, and they were somewhat lower between rainbow trout and European grayling and between brown and rainbow trout (Table 4). Ephemeroptera larvae were responsible for the highest diet overlap between brown trout with European grayling (26.7) and brown trout with rainbow trout (21.5), and specifically diet overlap of individual Ephemeroptera species were 20.8 and 9.3 for *Centroptilum* sp. and 0.3 and 6.6 for *Chitonophora* sp., respectively. Significant diet overlap of Trichoptera larvae between brown trout and European grayling (19.2); rainbow trout and European grayling (19.6); and brown trout and rainbow trout (19.2) also occurred. Diet overlap of Chironomidae larvae were 9.0 when comparing brown trout with rainbow trout and 12.0 when comparing rainbow trout with European grayling. There was insignificant overlap of diet consisting of terrestrial insects (Similiidae) (2.5 to 4.0). There was also very low overlap in diet consisting of Plecoptera, Simuliidae, and Gammarus sp. (0.3–1.7).

Parameters	Brown trout × Rainbow trout	Brown trout × European grayling	Rainbow trout × European grayling
Total DO index	58.5	65.5	60.0
DO index by: Ephemeroptera larvae	21.5	26.7	17.2
Trichoptera larvae	19.2	19.2	19.6
Simuliidae	2.5	2.5	4.0
Chironomidae larvae	9.0	9.0	12.0
Digested remains	4.1	6.1	4.1

Table 4: Diet overlap indices between three salmonids in the Shipot River. September, 2009.

DISCUSSION

All studied fishes consumed mainly aquatic insect larvae. The most important component in brown trout diet was Ephemeroptera larvae; in European grayling diet, Trichoptera larvae; and in rainbow trout, Chironomidae larvae. The total percent occurrence of aquatic insects in the rainbow trout diet was higher (97% by number and 91% by weight) than that in the other species.

Similar values for brown trout diet were obtained for the Çatak Stream in Turkey (Çetinkaya, 1999), where 58.3% of stomach contents by number were Ephemeroptera larvae. A somewhat different situation was observed in other Turkish rivers (Kara and Alp, 2005), where Ephemeroptera larvae in brown trout diet composed on average 15.8% by weight, while the dominant group was Plecoptera larvae (25.7% by weight); however, Gammaridae were significant prey organisms in September according to the Index of Relative Importance (80%). In New Zealand (McLennan and MacMillan, 1984) and Irish rivers (Lehane et al., 2001), the dominant prey in brown trout diet by number were Trichoptera and Ephemeroptera larvae, followed by Plecoptera, Coleoptera, and Diptera larvae. Percent occurrence of terrestrial insects and Gammaridae was insignificant, which is similar to our results. Differences in the

diet of brown trout inhabiting different regions has already shown to be related mainly to the food base composition of rivers, as this fish feeds on the most accessible prey organisms (Lagarrigue et al., 2002).

An important component of the rainbow trout diet in a New Zealand study was Ephemeroptera larvae, which was 28.4% by number on average for the year and from 4% to 20% during autumn (McLennan and MacMillan, 1984). While this finding was similar to our results (i.e., 28% Ephemeroptera), we observed significant differences in Chironomidae larvae number in the rainbow trout stomach content, which in the Shipot River was 58%, while the percent of all Diptera (including Chironomidae) was only 1.9-2.2% in the autumn period in the New Zealand study (McLennan and MacMillan, 1984). However, according to Oscoz et al. (2005), Chironomidae larvae were a relatively significant component of the age-1 rainbow trout stomach contents in the Urederra River in Spain.

The main components of the European grayling diet by number in the Shipot River were Ephemeroptera (41%) and Trichoptera (27%) larvae. This is different from its diet in the Krušnice River, Croatia (Beciraj et al., 2008), where this species fed mainly on Gammarus sp, which composed 33.5% to 61.5% of the stomach content by number. In Croatia, diet of European grayling < 23 cm, consisted of Gammarus (33.6% by number), and Trichoptera and Ephemeroptera larvae (16.1% and 12.2%, respectively by number). The most abundant of the Trichoptera larvae were Leptocerus sp. (8.76%) and Hydropsyche sp. (3.56%), and of the Ephemeroptera larvae, Baetis sp. (6.85%) and Ephemerella s . (6.39%). In the Shipot River, only Hydropsyche sp. were observed, which represented from 2% to 40% of the total number of prey organisms in the stomach content but only 1% in the river, while Gammarus sp. represented only 1.7% in the stomach content but 21.5% in the river. Plecoptera larva did not play significant role in the European grayling diet: 1.4% in the Shipot River (Ukraine) and 1.5% in the Krušnice River (Croatia).

Significance of terrestrial insects in diets of the studied fishes varies in different studies and different regions (Zadorina, 1988, McLennan and MacMillan, 1984, Lagarrigue et al., 2002, Kara and Alp, 2005, Kukuła and Bylak, 2007). In general, the percent occurrence of these prey organisms did not exceed 9% by number both for the year and for different months, which corresponds to our results. However, in the Pulonga River on the Kola Peninsula (Russia) during summer, terrestrial insects composed from 44% to 89% by number of the brown trout stomach content (Evsin and Ivanov, 1979). This can be explained by a much higher abundance of terrestrial insects (Diptera) in the Russian North in summer in comparison with the Carpathian region. Gut fullness indices (GFI) of brown trout in the Pulonga River were also much higher (108.5-344.9 /) (Evsin and Ivanov, 1979) than those in the Shipot River (45.6–141.0 /). Similar low GFI values, which varied from 75 / (September) to (February), were observed in Turkish rivers where the percentage occurrence of 170 / terrestrial insects in brown trout diet was also low (Kara and Alp, 2005). The highest GFI values in the Shipot River were observed for rainbow trout (529.4–124.1 /), indicating that this introduced fish fed much more intensively than native brown trout and European grayling.

According to many studies (Hayes and Jowett, 1994; Lagarrigue et al., 2002; Oscoz et al., 2005), stream salmonids consume the most accessible and visible prey organisms, which drift with the current. However, benthic invertebrates can be also found in diets of these fish (Amundsen et al., 1999; Lagarrigue et al., 2002), especially in small trout (Fleituch and Amirowicz, 2005). Based on the estimated Ivlev's selectivity indices, both trout species and European grayling in the Shipot River actively selected Ephemeroptera larvae (0.51–0.64) and Trichoptera larvae (0.2–0.5). In the Wołosaty Stream, which is located in Polish Carpathians,

brown trout weighing <80 g also selected Trichoptera larvae (0.11), but did not select Ephemeroptera larvae (-1) (Kukuła and Bylak 2007). Such a difference can be explained by higher abundance of Ephemeroptera larvae in the Shipot River (576 ind./m²) than in the Wołosaty Stream (242 ind./m²). Thus, the preferred prey organisms of the studied fishes in the Shipot River were Ephemeroptera and Trichoptera larvae represented mainly by *Centroptilum* sp., *Hydropsyche pellucidula* and others (Table 3), which were actively selected by fishes even at their low abundance and biomass in the river. Rainbow trout also selected Chironomidae larvae (0.42), which were avoided by brown trout and European grayling. Chironmidae larvae were also avoided by brown trout in the Wołosaty Stream in Poland despite their high density in the stream (Kukuła and Bylak, 2007).

According to our results, the studied fishes in the Shipot River avoided Oligochaeta (-1 - -1.63), Plecoptera larvae (-0.52 - -0.92), Coleoptera larvae (-1 - 0.01), and Simuliidae larvae (Diptera) (-0.75 - -0.90), which is consistent with data obtained for brown trout in a Polish stream (Kukuła and Bylak, 2007). Possibly, the small sizes of the above-mentioned organisms, their low energetic value, and the difficulty fish have in accessing these invertebrates, which usually hide under the substratum, make them a less desirable prey (Ware, 1973, Rincón and Lobón-Cerviá, 1999, Oscoz et al., 2005). In general, the presence of either prey organism in the fish diet significantly depends on their presence and abundance in the river (Fig. 2).

Fish growth in Carpathian watercourses occurs mainly during the summer, when biomass of prey organisms in rivers and presence of terrestrial insects largely satisfies dietary needs of fish. But growth also continues during the autumn and a decrease of prey abundance could cause competition among the fishes we studied as a result of significant overlap of their diet. Total diet overlap indices between the studied species were high enough (59-60) for this to be probable. The highest diet overlap values were associated with Ephemeroptera and Trichoptera larvae, the biomass of which in the Shipot River was relatively low (0.88 and 3.12 g/m², respectively). At the same time, diet overlap between two native species was somewhat higher than that between the non-native and native salmonids.

Thus, the background of low biomass of prey organisms (9.5 g/m^2) , high diet overlap values between the studied fishes, low gut fullness indices and high feeding intensity of rainbow trout indicate the possibility of food competition between this introduced species and native salmonids. However, this may not occur because of low abundance of these fishes in the Shipot River. The density of salmonids in other rivers of the Ukrainian Carpathians is even lower.

Food competition among native salmonids and non-native fishes might affect abundance and wellbeing of native fishes in Carpathian rivers. Therefore, a more detailed study of this matter that can contribute to restoration and conservation of biodiversity in this unique natural complex is vitally needed.

REFERENCES

- 1. Amundsen P.A., Bergersen R., Huru, H. and Heggberget T.G., 1999 Diel feeding rhythms and daily food consumption of juvenile Atlantic salmon in the River Alta, northern Norway, Journal of Fish Biology, 54: 58-71.
- Anderson R.O. and Neumann R.M. 1996 Length, weight, and associated structural indices, in: Murphy, B.R. and Willis D.W. (eds), Fisheries Techniques., 2nd edition, American Fisheries Society, Bethesda, Maryland, 447-482.
- 3. Be iraj A., Ivanc A., Piria M. and Deki R., 2008 Sastav prehrane lipljena Thymallus thymallus L., iz rijeke Krušnice. Ribarstvo. 66: 105–118. (in Croatian).
- Çetinkaya O., 1999 Investigations of some biological properties of brown trout (Salmo trutta Dum., 1858) living the Çatak Stream (Tigris River, Turkey), Istanbul University Journal of Aquatic Products. 13: 111-122.
- 5. Evsin, V.N. and Ivanov, N.O., 1979 Pitanie foreli Salmo trutta L. v reke Pulonga (Kol'skiy poluostrov) (Feeding of the trout Salmo trutta L. in the Pulonga River (Kola Peninsula) in summer), Voprosy Ikhtiologii, 19 (6): 1098–1104. (In Russian)
- 6. Fleituch T. and Amirowicz A., 2005 Stream habitats, benthic macroinvertebrates, lotic fish and their relationships: a multi-scale approach, Polish Journal of Ecology, 53: 81-95.
- 7. Hayes, J.W. and Jowett, I.G., 1994 Microhabitat models of large drift feeding brown trout in three New Zealand Rivers, North American Journal of Fisheries Management, 14: 710-725.
- 8. Ivlev V.S., 1955 Eksperimental'naya ekologiya pitaniya ryb (Experimental ecology of fish feeding). Pischepromizdat, Moscow, 253 pp. (in Russian)
- Kara S. and Alp A., 2005 Feeding habits and diet composition of brown trout (Salmo trutta) in the upper streams of River Ceyhan and River Euphrates in Turkey, Turkish Journal of Veterinary and Animal Sciences, 29: 417–428.
- Kukuła K. and Bylak A. 2007 Struktura pokarmu pstr ga potokowego Salmo trutta m. fario L. w potoku Wołosaty (bies zczady zachodnie), Roczniki Bieszczadzkie, 15: 231–241. (in Polish)
- Lagarrigue T., Cereghino R., Lim P., Reyes-Marchant P., Chappaz R., Lavandier P. and Belaud A., 2002 – Diel and seasonal variations in brown trout (Salmo trutta) feeding patterns and relationship with invertebrate drift under natural and hydropeaking conditions in a mountain stream. Aquatic Living Resources, 15: 129-137.
- 12. Lehane B.M., Walsh B., Giller P.S. and O'Halloran J., 2001 The influence of small-scale variation in habitat on winter trout distribution and diet in an afforested catchment, Aquatic Ecology, 61: 61–71.
- 13. Lucas M.C., 2008 Food interrelationships between brown trout, Salmo trutta L., and rainbow trout, Oncorhynchus mykiss (Walbaum), in a small put-and-take stillwater fishery, Aquaculture Research, 24(3): 355–364.
- McLennan J.A. and MacMillan B.W.H., 1984 The food of rainbow and brown trout in the Mohaka and other rivers of Hawke's Bay, New Zealand, New Zealand Journal of Marine and Freshwater Research, 18: 143–158.
- 15. Movchan Y.V. 2000 Sovremennyi vidovoi sostav kruglorotyh i ryb basseina reki Tisa v predelah Ukrainy (Current species composition of cyclostomes and fishes of the Tisza River basin within Ukraine). Voprosy Ikhtiolgii, 40(1): 121–123. (In Russian)
- Oscoz J., Leunda P.M., Campos F., Escala M.C., García-Fresca C. and Miranda R. 2005 Spring diet composition of rainbow trout, Oncorhynchus mykiss (Walbaum, 1792) in the Urederra River (Spain), Annales de Limnologie – International Journal of Limnology, 41: 27– 34.
- 17. Pavlov P.I. 1980 Fauna Ukrainy. Ryby (Fauna of Ukraine. Fishes). Vol. 8, Issue 1. Naukova Dumka, Kiev, 352 pp. (In Ukrainian).

- Protasov A.A., 1948 Sostoyanie syr'evyh zapasov ruch'evoi i raduzhnoi foreli v rekah Zakarpatskoi oblasti (The state of stocks brown and rainbow trout in rivers on the Transcarpathian region). Report of the Research Institute of Pond and Lake-River Fisheries, Lviv, 52 pp. (In Russian).
- 19. Rincón P.A. and Lobón-Cerviá J. 1999 Prey-size selection by brown trout (Salmo trutta L.) in a stream in northern Spain, Canadian Journal of Zoology, 77: 755–765.
- 20. Ross S.T. 1986 Resource partitioning in fish assemblage: a review of field study, Copeia, 2: 352–388.
- Shorygin A.A. 1952 Pitanie i pishchevye vzaimootnosheniya ryb Kaspiiskogo morya (Feeding and feeding relationships of the Caspian Sea fishes). Pischepromizdat, Moscow, 268 pp. (In Russian)
- 22. Shmidt T.S. (Ed.), 1978 Resursy poverhnostnyh vod Ukrainy (Resources of surface waters of Ukraine), Vol. 6., Issue 1, Gidrometeoizdat, Leningrad, 490 p. (in Russian)
- 23. Ware D.M., 1973 Risk of epibenthic prey to predation by rainbow trout (Salmo gairdneri), Journal of the Fisheries Research Board of Canada, 30: 787–797.
- 24. Windell J.T., 1971 Food analysis and rate of digestion, in: Ricker, W.E., ed. Methods for assessment of fish production in freshwaters, Blackwell, Oxford, 15–226.
- Zadorina V.M., 1988 Znachenie vzroslyh nasekomyh v potanii molodi lososevyh (Significance of adult insects in feeding of juvenile salmonids), Voprosy Ikhtiologii, 28(2): 259–265 (In Russian)

182 S. Kruzhylina and A. Didenko – Salmo trutta, Oncorhynchus mykiss and Thymallus thymallus diet (169 ~ 182)

BROWN BEAR'S PREFERENCES IN USE OF DIFFERENT HABITATS OF THE CARPATHIAN BIOSPHERE RESERVE

Yaroslav DOVHANYCH *

* Institute of Ecology of the Carpathians NAS of Ukraine, Kozelnytska Street 4, Lviv, 79026, Ukraine, ykanarsky@gmail.net

KEYWORDS: brown bear, habitats preferences, forests composition, Carpathian Biosphere Reserve, Ukrainian Carpathians.

ABSTRACT

In the paper analysis of biotopical preferences of the brown bear according to stand composition, age classes and density of forests is made. Bear demonstrates the same commitment to middle dense old forests regardless of seasons and species composition of forests. The deciduous forests are more attractive for a bear than conifers because seeds of deciduous species (especially beech) are an important food that provides bears a successful hibernation. Therefore when the ecological network which meets the needs of a bear is designed, special attention should be given to such forests. Grasslands are also important for bear because herbaceous vegetation is very important part of its diet.

ZUSAMMENFASSUNG: Die Nutzungspräferenz verschiedener Lebensräume des Braunbären im Gebiet des Karpaten Biosphärenreservats (Ukraine).

Die Arbeit umfasst eine Analyse der Lebensraumpräferenzen des Braunbären in Bezug auf Bestandszusammensetzung, Altersklassen und Walddichte. Der Bär zeigt die gleiche Vorliebe zu alten Wäldern mittlerer Dichte unabhängig von Jahreszeit und Artenzusammensetzung des Waldes. Die Laubwälder sind für den Braunbären attraktiver als Nadelwälder dank der Samen der Laubwaldarten (insbesondere Buche), die für ihn eine wichtige Nahrungsquelle darstellen und ihm eine erfolgreiche Überwinterung ermöglichen. Daher muss diesen Wäldern, wenn das geplante ökologische Netzwerk die Ansprüche des Braunbären berücksichtigt, eine spezielle Aufmerksamkeit geschenkt werden. Das Grünland ist ebenfalls wichtig für den Braunbären, da die Krautvegetation einen wichtigen Teil seiner Nahrung darstellt.

REZUMAT: Preferin ele ursului brun pentru habitatele pe care le frecventeaz .

In aceasta lucrare sunt prezentate preferintele ursului brun in conformitate cu categoriile de varsta si densitatea padurilor. Ursul se comporta la fel in padurile cu densitate medie, indiferent de anotimp si de speciile care compun padurea. Padurile de foioase sunt mult mai atractive pentru urs decat cele de conifere pentru ca semintele speciilor de foioase (in special fagul) sunt o hrana importanta, care asigura ursilor o buna hibernare. De aceea, cand este proiectata o retea ecologica care se confrunta cu necesitatile unui urs, trebuie sa se acorde o atentie speciala acestui tip de padure. Pasunile sunt de asemenea importante pentru urs pentru ca vegetatia erbacee este o parte importanta a dietei sale.

INTRODUCTION

Brown bear it is a species which demands vast areas of relatively good conserved wilderness for its dwelling. The current levels of road construction, the development of tourist centers and human activities in habitats used by brown bear has resulted in the fragmentation of suitable habitats and therefore increased the likelihood of human-animal conflicts. Existing protected areas owing to their relatively small area and disconnection can not ensure preservation of this species. To provide successful migrations from one to another natural plot and decrease likelihood of conflicts with people, ecological corridors which connect protected areas should be created. Such ecological corridors are obligatory element of ecological networks. We must know preferences of brown bear in use of habitats if we want to project ecological network which takes into account its biotopical demands (, 2004, 2010; Ondrus & Adamec, 2009).

MATERIAL AND METHODS

This paper considers how bears use the habitats in the territory of the Carpathian Biosphere Reserve. Since the ecological representativeness of the reserve for the Carpathian region is high enough, analysis of environmental preferences of brown bear in its territory, in our opinion, must also be sufficiently representative for the Carpathian region.

The main method used in the paper was to analyze the places where bears residence was registered in different massifs of the Carpathian Biosphere Reserve in different seasons of the year. 576 registrations of bears residence made in 9 years of observations (2003-2011) were analyzed. Places of residence were connected to forest stratums, which were analyzed using the existing forest valuation descriptions.

Location of bears residence we conventionally divided into three groups: according to species composition, age and density (the latter two groups apply only to forests). According stands composition we identified the following habitats:

- Coniferous monodominant forests (one coniferous species is dominated, others form less than 10% in stands);
- Coniferous polydominant forests (several coniferous species are dominant);
- Coniferous forests with a touch of deciduous species (portion of deciduous species is less then 10%);
- Mixed forests with prevalence of coniferous species (portion of coniferous species is more then 50%);
- Mixed forests with prevalence of deciduous species (portion of deciduous species is more then 50%);
- Deciduous monodominant forests (one deciduous species is dominated, others form less than 10% in stands);
- Deciduous polydominant forests (several deciduous species are dominant);

- Deciduous forests with a touch of coniferous species (portion of coniferous species is less then 10%);
- Grasslands.

Forests where bears residence was registered we arbitrarily divided into 3 groups according age:

- Young age classes 2-3;
- Mature age classes 4-6;
- Old age classes 7-8.

Forests where bears residence was registered we arbitrarily divided into 3 groups according density:

- Sparse density 0,2-0,4;
- Middle dense– density 0,5-0,7;

Dense – density 0,8-1,0.

RESULTS

Below there are the results of the analysis for the places, where bears was registered, according to forest composition, age classes and density for the whole territory of the Carpathian Biosphere Reserve (Figures 1-3), as well as for its separate massifs (Tables 1, 2) and by seasons (Tables 3, 4) for the period of 2003-2011.

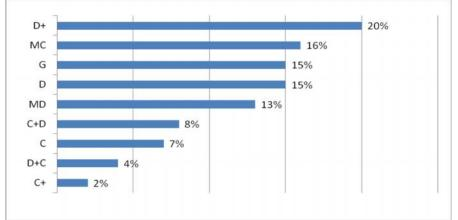
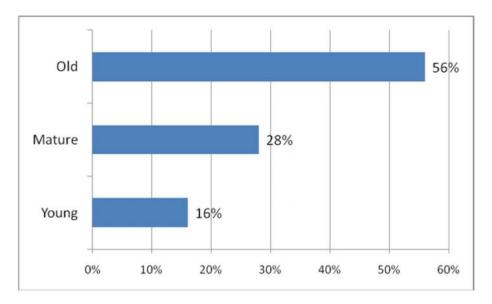
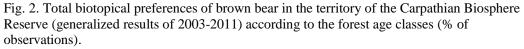


Fig. 1. Total biotopical preferences of brown bear in the territory of the Carpathian Biosphere Reserve (generalized results of 2003-2011) according to the stand composition (% of observations). Convention: D+ – deciduous polydominant; MC – mixed with prevalence of coniferous species; G – grasslands; D – deciduous monodominant; MD – mixed with prevalence of deciduous species; C+D – coniferous with a touch of deciduous species; C – coniferous monodominant; D+C – deciduous with a touch of coniferous species; C+ – coniferous polydominant.





Convention: Young – age classes 2-3; Mature – age classes 4-6; Old – age classes 7-8.

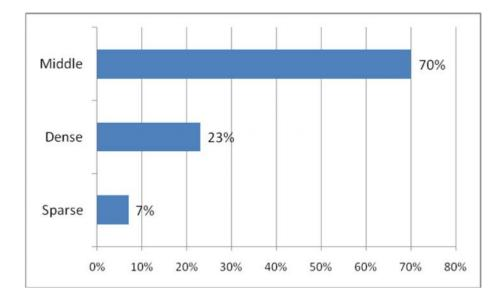


Fig. 3. Total biotopical preferences of brown bear in the territory of the Carpathian Biosphere Reserve (generalized results of 2003-2011) according to the forest density (% of observations). Convention: Sparse – density 0,2-0,4; Middle dense – density 0,5-0,7; Dense – density 0,8-1,0.

Massifs* of CBR		0		Stand	compositi (%)	ion**			
	D	D+	D+C	MD	Ć	C+	C+D	MC	G
Mr N=136	1	1	2	16	14	1	12	34	19
Ch N=174	5	2	2	17	12	5	17	25	15
Sv N=79	5	34	11	25	1	-	3	6	15
Uh-Sh N=187	38	45	4	2	1	-	-	-	10

Table 1. Biotopical preferences of brown bear in the separate massifs of the Carpathian Biosphere Reserve according to the stand composition in the period of 2003-2011.

*Mr – Maramorosh; Sv – Svydovets; Ch – Chornohora; Uh-Sh – Uholka-Shyrokyi Luh.

** **D** – deciduous monodominant; **D**+ – deciduous polydominant; **D**+**C** – deciduous with a touch of coniferous species; **MD** – mixed with prevalence of deciduous species; **C** – coniferous monodominant; **C**+ – coniferous polydominant; **C**+**D** – coniferous with a touch of deciduous species; **MC** – mixed with prevalence of coniferous species; **G** – grasslands.

		,				
Massifs*		Age			Density	
of CBR		(%)			(%)	
	Young	Mature	Old	Sparse	Middle	Dense
Mr N=136	9	32	59	19	68	13
Ch N=174	37	20	43	1	68	31
Sv N=79	27	35	38	7	59	34
Uh-Sh N=187	2	23	75	1	81	18

Table 2. Biotopical preferences of brown bear in the separate massifs of the Carpathian Biosphere Reserve according to the age classes and density in the period of 2003-2011.

Mr** – Maramorosh; **Sv** – Svydovets; **Ch** – Chornohora; **Uh-Sh** – Uholka-Shyrokyi Luh. *Young** – age classes 2-3; **Mature** – age classes 4-6; **Old** – age classes 7-8

*** Sparse - density 0,2-0,4; Middle - density 0,5-0,7; Dense - density 0,8-1,0

Seasons		Stand composition*							
					(%)				
	D	D+	D+C	MD	С	C+	C+D	MC	G
Winter N=131	15	20	3	14	10	2	9	16	11
Spring N=104	10	15	4	16	9	3	3	18	12
Summer N=111	2	11	3	13	10	1	9	22	19
Autumn N=230	19	28	5	10	4	1	5	2	16

Table 3. Seasonal biotopical preferences of brown bear in the whole territory of the Carpathian Biosphere Reserve according to the stand composition in the period of 2003-2011.

* **D** – deciduous monoprepotent; **D**+ – deciduous polydominant; **D**+**C** – deciduous with a touch of coniferous species; **MD** – mixed with prevalence of deciduous species; **C** – coniferous monodominant; **C**+ – coniferous polydominant; **C**+**D** – coniferous with a touch of deciduous species; **MC** – mixed with prevalence of coniferous species; **G** – grasslands.

Table 4. Seasonal biotopical preferences of brown bear in the whole territory of the Carpathian Biosphere Reserve according to the age classes and forest density in the period of 2003-2011

Seasons		Age* (%)		Density** (%)			
	Young	Mature	Old	Sparse	Middle	Dense	
Winter N=117	21	27	52	6	65	29	
Spring N=92	13	36	51	12	61	27	
Summer N=90	16	34	50	9	64	27	
Autumn N=195	13	23	64	4	79	17	

*Young – age classes 2-3; Mature – age classes 4-6; Old – age classes 7-8

** Sparse – density 0,2-0,4; Middle – density 0,5-0,7; Dense – density 0,8-1,0

DISCUSSIONS

If you take the whole territory of the Carpathian Biosphere Reserve with all its environmental diversity, the most visited bear habitats were old deciduous polydominant forests (Fig. 1). A little bit less frequently visited are mixed forests with prevalence of conifers, monodominant deciduous (beech) forests and mixed forests with prevalence of deciduous species, and also grasslands. The least attractive for bears were coniferous forests. The low percentage of bear residence in deciduous forests with touch of conifers is due not so much of their attractiveness for this species, but their small share in the woodlands of the reserve.

In old forests bears residence was recorded twice as often as in the mature forests and as 4 times more often than in young woodlands (Fig. 2). As for density, the bears residence was much often registered in middle dense forests, less - in the dense and very rare - in sparse forests (Fig. 3).

Analysis of habitat use of bears in different massifs of the reserve showed (Table 1), that the higher proportion of conifers in the massif the more important for bear are grasslands. In massifs where conifers are dominated (Maramorosh and Chornohora) most of the meetings of bears was recorded in mixed forests. In massifs dominated by deciduous forests (Uholka-Shyrokyi Luh and Svydovets), the largest share of registrations of bears residence accounted for polydominant deciduous forests.

In all massifs bears were most often recorded in old forests and rarely - in the young stands (Table 2). Similarly, in all massifs bears preferred middle dense forests; rarely are they recorded in dense forests and least likely - in sparse woodlands (Table 2).

Seasonal analysis of biotopical preferences of the bear showed (Table 3), that in winter, spring and summer seasons the greatest importance for the bear are mixed forests with predominance of deciduous species and polydominant deciduous forests. Mixed forests with predominance of conifers are important in spring and summer as habitats adjacent to the mountain meadows which are important pastures for the bear during this period. In autumn importance of deciduous forests is markedly increasing for bear. This is due to fruiting of deciduous species; their seeds are an important food for bears before hibernation.

In all seasons the residence of the bears in the old forests recorded significantly more often than in mature forests and much more frequently than in young stands (Table 4). As for density, the bears residence in all seasons most often recorded in middle dense forests, much less - in dense and considerably less - in sparse woodlands (Table 4).

CONCLUSIONS

Bear demonstrates the same commitment to middle dense old forests regardless of seasons and species composition of forests. These forests are main habitat where this species lives.

As for species composition of forests, the deciduous forests are more attractive for a bear than conifers because seeds of deciduous species (especially beech) are an important food that provides bears a successful hibernation. Therefore when the ecological network which meets the needs of a bear is designed, special attention should be given to such forests.

Grasslands are also important for bear because herbaceous vegetation is very important part of its diet. Therefore, meadows, forest glades and clear cuttings should be a mandatory element of ecological network, which among other functions should also ensure conservation of the bear. Especially large proportion of grasslands should be in the areas where coniferous forests are dominated.

REFERENCES

- Dovhanych Y. O. Condition of large carnivores populations in the Carpathians and increasing role of the Carpathian Biosphere Reserve in their preservation // Proc/ of the State Nat. Hist. Museum – Lviv, 2004. – 20. – P. 51-58. (In Ukr.)
- 2. Dovhanych Y. O. Role of Carpathian protected areas in conservation of large carnivores // Protected areas: functioning, monitoring, protection. Proceedings of international conf. devoted 30th anniversary of Carpathian National Nature Park. Yaremche, 2010. P. 46-48. (In Ukr.)
- 3. Slobodyan A. A. Changes of brown bear natural habitats and number in Ukrainian Carpathians // Bears Ecology. Novosibirsk, Nauka, 1987. P. 12-18. (In Rus.)
- 4. Slobodyan A. A. Ukraine // Bears (Edited by Vaisfeld M. A., Chestin I. E.) Moscow: Nauka, 1993. P. 67-91. (In Rus.)
- Tikhonov A. N. Taxonomy, biology and ecology of brown bear of mountains of the USSR // Bears Ecology. – Novosibirsk: Nauka, 1987. – P. 6-12. (In Rus.)
- 6. Turyanyn I. I. Fur-hunting mammals and game birds of the Carpathians. Uzghorod: Carpaty, 1975. 176 p. (In Ukr.)
- Ondrus S., & Adamec M. Ecological networks to maintain populations of large carnivores // Large carnivores in the Alps and Carpathians. – Alparc, 2009. – P. 10

MARAMURESH/MARAMURE REGION STAKEHOLDERS FOR NATURE CONSERVATION MANAGEMENT: STRATEGIC PLANNING

Bohdan PROTS *, Phyllis RACHLER ** and Taras YAMELYNETS ***

* State Museum of Natural History, NAS of Ukraine, Teatralna Street 18, Lviv 79008, Ukraine, bohdan.prots@gmail.com
** Danube-Carpathian Programme, Ottakriger Street 114-116, 1160 Vienna, Austria, prachler@wwfdcp.org
*** Ivan Franko National University of Lviv, 41 Doroshenka Str., Lviv 79000; taras.yamelynets@gmail.com

KEYWORDS: nature conservation management, stakeholders agreement, Maramuresh transboundary region, Ukrainian and Romanian Carpathians

ABSTRACT

The article presents the results of the UA-RO transboundary Maramuresh region stakeholder meeting (2010), which had a main objective to start strategic planning together for the transboundary wider Maramuresh region and to evaluate what has been done so far and look for future cooperation possibilities between stakeholders. The results of previous transboundary work, conservation targets and threats for the region have been agreed. The Conceptual Model on threats and targets of the Maramuresh transboundary region (UA-RO) has been developed. The future vision and strategic development have been discussed. The stakeholders' evaluation has been presented. In general, since 2010 it was no substantial breakthrough on implementation of strategic planning with involvement of majority of main stakeholders; however certain steps have been realized on protected areas support, small scaled nature conservation efforts and general analysis of transboundary activities. The main obstacles prohibiting substantial improvement of practical cooperation between government authorities and civil society actors (NGOs, local stakeholders) are different approaches to biodiversity management and landscape use and very often a lack of willingness to identify common goals. In some cases it is also a lack of capacity both in governmental as well as nongovernmental organizations. Certain improvement on transboundary nature conservation activities in Maramuresh is highly needed due to exceptional value of the region for whole Carpathians and increasing amount of threats, which leading to the degradation of the region's natural heritage.

RÉSUMÉ: Les acteurs dans la gestion de la conservation de la nature dans la région de Maramures: planning stratégique.

L'article présente les résultats de la réunion de 2010 des acteurs de la région transfrontalière UA-RO de Maramures, ayant eu comme objectifs principaux le démarrage du planning stratégique commun pour la région transfrontalière élargie de Maramures, l'évaluation des résultats obtenus jusque là, ainsi que la recherche des possibilités de coopération ultérieure des acteurs impliques. Les résultats des travaux transfrontaliers précédants, les objectifs de conservation et les menaces pour la région ont été établies par le quorum des participants. De même, a été développé un Modèle Conceptuel pour les objectifs

et les menaces de la région transfrontalière UA-RO de Maramures. La vision future et le développement stratégique de la région ont été abordes et ont été présentées les évaluations des participants. Généralement, en 2010 il n'y a pas eu de réalisation majeure dans l'implémentation du planning stratégique avec la participation de la majorité des grands acteurs de la région; néanmoins certaines étapes ont été franchies concernant le soutien des zones protégées, des efforts de conservation à petite échelle ainsi qu'une analyse générale des activités transfrontalières. Les principaux obstacles empêchant une amélioration visible des pratiques de coopération entre les autorités gouvernementales et les acteurs de la société civile (ONG et acteurs locaux) sont les approches différentes de la gestion de la biodiversité et de l'usage du paysage mais aussi, un grand nombre des fois, le manque de volonté dans l'identification des objectifs communs. Dans certains cas il s'ajoute le manque de capacité au niveau gouvernemental ainsi qu'au niveau des ONG. Sont particulièrement nécessaires les améliorations des activités de conservation de la nature au niveau transfrontalier en Maramures autant à cause de la valeur exceptionnelle de la région pour les Carpates dans leur ensemble qu'à cause du nombre croissant des menaces pour cette région, menant à la dégradation de plus en plus accentuée du patrimoine naturel régional.

REZUMAT: Actorii managementului conserv rii naturii din regiunea MaramureȘului: planificare strategic .

Articolul prezint rezultatele reuniunii actorilor din regiunea transfrontalier românoucraininian a Maramuresului din 2010, care a avut ca obiective principale demararea planific rii strategice comune pentru regiunea transfrontalier 1 rgit a Maramureșului, evaluarea a ceea ce s-a f cut pân în acel moment precum Si c utarea de posibilit ti de cooperare ulterioar între participanți. Rezultatele lucr rilor transfrontaliere precedente, țintele de conservare Si amenint rile pentru regiune au fost stabilite de comun acord. S-a dezvoltat un Model Conceptual pentru țintele și ameninț rile din regiunea transfrontalier (UA-RO) a Maramureşului. S-a discutat viziunea viitoare şi dezvoltarea strategic a regiunii şi s-au prezentat evalu rile p rtilor implicate. În general, din 2010 nu a existat o realizare substantial asupra implement rii planific rii strategice cu implicarea majorit tii actorilor mari din regiune; cu toate acestea s-au realizat anumite etape cu privire la sprijinul ariilor protejate, eforturi conservationiste la scar mic Si o analiz general a activit tilor transfrontaliere. Principalele obstacole împiedicând o îmbun t țire substanțial a practicilor de cooperare între autorit țile guvernamentale și actorii societ ții civile (ONG-uri, actori locali) sunt abord rile diferite ale managementului biodiversit tii Si a utiliz rii peisajului Si de multe ori lipsa de voint în identificarea obiectivelor comune. În unele cazuri la acestea se adaug lipsa de capacitate atât la nivel guvernamental cât si la nivelul organizatiilor neguvernamentale. Se simte acut nevoia pentru anumite îmbun t țiri ale activit ților de conservare a naturii la nivel transfrontalier în Maramureş atât din pricina valorii excepționale a regiunii pentru întreg piesajul carpatic cât și din pricina acumul rii sporite a amenint rilor la adresa acestei zone ducând la degradarea tot mai accentuat a patrimoniului natural regional.

INTRODUCTION

The Carpathian region is rich in biodiversity and is considered one of the most important global repositories of natural wealth, recognized for example by the Carpathian governments with the signing of the Convention of Biological Diversity (CBD) as well as the Convention for the Protection and Sustainable Development of the Carpathians. WWF has identified the Carpathians as one of 200 ecoregions globally outstanding for their biodiversity. The Carpathians represent one of Europe's last great wilderness areas - a bastion for large carnivores, with over half of the continent's populations of bears, wolves and lynx, and home to the greatest remaining reserves of old growth forests. Together with extraordinarily rich semi-natural habitats such as mountain pastures and hay meadows, created over centuries of traditional land management, the region's biodiversity is unsurpassed in Europe. However, Carpathian ecosystems and wildlife are under serious threat from a number of pressures resulting from changing land use and unregulated human impact, driven in large part by increasing integration of the region into the global economy. Illegal logging, poaching, uncontrolled livestock grazing, agriculture and infrastructure development are leading to the degradation of the region's exceptional natural heritage. Measures to address these threats, including effective controls as well as efforts to channel socio-economic development in a sustainable manner, are limited and hampered by scarce resources, capacity and technical expertise.

WWF established the WWF Danube-Carpathian Programme Office (WWF-DCPO) in 1998 to coordinate and lead the global conservation organisation's efforts to protect the twin ecoregions. WWF's work is based on solid scientific studies and close cooperation and coordination with relevant institutions. In the late 1990s, WWF-DCPO initiated the Carpathian Ecoregion Initiative, a platform of some 50 NGOs, scientific institutes and protected area managers dedicated to the protection and sustainable use of the Carpathians. With WWF's support and leadership, the Carpathian Ecoregion Initiative published in 2001 "The Status of the Carpathians", a groundbreaking report that for the first time approached the Carpathians as a discrete ecoregion, and covered not only the status of biodiversity in the region but also a range of socioeconomic pressures. The document provided an important basis for the Danube-Carpathian Summit, organised by WWF-DCPO in cooperation with the Romanian government in 2001, which brought together leaders and heads of state from all 18 Danube and Carpathian countries to discuss the protection of and sustainable development of the twin ecoregions. It was at this summit that development of the Carpathian Convention was initiated. WWF-DCPO has been closely involved in development of the Carpathian Convention and has actively supported the establishment of the Carpathian Network of Protected Areas under the Convention's aegis. In 2006, WWF-DCPO initiated a 5-year programme to support Protected Areas across the Carpathians. It also draws on WWF-DCPO's considerable experience promoting effective management of protected areas as well as sustainable forest management across the region. WWF-DCPO has been the leading force for introduction of FSC certification of sustainable forestry in the region, providing support for the development of national FSC standards and working groups in Ukraine, Romania, Slovakia and Poland as well as support e.g. for certification of over 1 million ha of state forests in Romania.

In recent years, WWF-DCPO has begun focusing its work in the Carpathians around the landscapes of the Eastern Carpathians and Upper Tisza river basin, including the area of Maramures in northern Romania and the two Ukrainian focal areas for this project. In Maramures, we have worked with regional and local officials as well as other stakeholders to develop a plan for strategic development of the area, which we are now pushing forward with a range of integrated activities focused on sustainable agriculture and forestry, development of tourism and local products as well as development of payments for ecosystem services.

The current article is based on the report of the UA-RO transboundary Maramuresh stakeholder meeting, which was arranged in Rachiv, Ukraine at 22-24th of March 2010 (organizer: WWF-DCPO).

MEETING OBJECTIVES

Main objective: Start strategic planning together for the transboundary wider Maramuresh region.

Secondary Objective: To evaluate what has been done so far and look for future cooperation possibilities between stakeholders.

ATTENDANCE

The meeting was organized by WWF-DCPO (project UA0004.3.). The total number of participants was 29 covering transboundary protected areas staff, local/international NGOs, government authorities and research institutions.

SCOPE OF THE REGION:

The map of the wider Maramuresh Transboundary region (UA-RO) is presented in Fig.1. The scope of the region has been identified at the meeting with all stakeholders taking into account as historical boundary as well as the modern development of the transboundary areas and the ecological network structure.

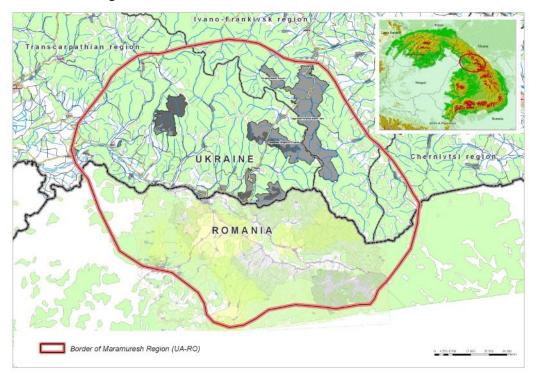


Fig. 1. The map of the Maramuresh Transboundary region (UA-RO).

KEY OUTPUTS:

1. BACKGROUND on WORK DONE so far

Why is this region important?

Because of:

- Biodiversity hotspots (UNESCO Heritage sites, endemics and rare species hotspots, large areas of old growth forests, High Conservation Value Forests - HCVFs)
- Untouched landscapes (concentration of protected areas)
- Cultural and historical identity (Ethical and Spiritual Wilderness, European Africa, Hutsul, ethnographic diversity, traditional agriculture)
- Special benefits: Environmental Services (soil, water, air, quietness etc, Tisza and Prut catchments importance (water resource))
- Important resource for environmental education
- Recreation destination

The Region represents the uniqueness of the Carpathians.

Main challenge is to sustain and protect ecological, cultural and social authentic values of the Maramuresh region of the Carpathians.

Work that has been done to date by WWF:

- Collected biodiversity data to use them for establishment of protected areas
- Development of principles of sustainable tourism, sustainable forest management, improving capacity for protected area, strengthening civil society and community development
- Developed High Conservation Value Forests (HCVFs) Toolkits (UA and RO)
- Identified Maramuresh HCV Forests
- Developed model of Ecological Network
- Developed Carpathian Biodiversity System
- Natura 2000/Introduction of EU standards (for Romanian part)
- Maramuresh: economic example of small subsistence farms (for Romanian part)
- Farmers loans (for Romanian part)
- Sustainable forest management: Help with Forest management plans, credible forest certification

What has been done so far - Input Stakeholders:

- Transboundary project by Carpathian Biosphere Reserve,
- Improvement of flood protection in Ukraine and Romanian part of the Tisza,
- Improved local ecological network,
- Project on Chamoix,
- Establishing N2000 Sites on Isar river valley
- Starting small business on ecological tourism
- EU boarder cooperation processes with Ukraine on monitoring water biodiversity
- International exchanges for Greenway project

- Contribution to medicinal tourism
- Development of tourist information centres
- Map of protected areas in the region (incl. RO and UA), tourist guide exists too
- Establishment of resource centre and ecotourism centre in Yaremche town
- Improved ecological/environmental education work

Carpathian Biosphere Reserve working on eco-tourism project

2. WHY TRANSBOUNDARY WORK?

Benefits of transboundary work (as seen by Stakeholders):

- Work together with Romanian stakeholders on transboundary problems such as pollution problems on Tisza and tributaries
- Finding help/exchange of ideas for specific problems (for example, Rakhiv city council need help in solving waste dump- problem)
- Creation of transboundary tourism activities, maybe even concept?
- Exchange ideas for sustainable development
- Sharing data (on biodiversity, nature conservation etc)
- Political pressure for better railway connection and border passes
- Bringing successful projects (combining conservation and economic development) from one side of the border to the other- knowledge exchange of what works well
- To do conservation on Border area and generate income in local communities on both sides
- Improved transboundary cooperation and communication

Ideas for future cooperation developed by Stakeholders during the meeting:

- Carpathian Biosphere Reserve to provide areas of high mountain grassland for possible grassland demonstration project which might be attractive to tourists
- Reforestation on galleries/riverine forests along the Tisza
- Working on protection of valuable forests in transboundary area
- Narcissus valley: sort of festival; to join festival from Romanian side
- 3 days trips for Tisza meetings with Romanian colleagues eco educational activities, exchange of knowledge
- Beech and Spruce-fur forest has extraordinary international conservation potential. 2 kinds of opportunities for cooperation with University of Vermont:
 Reforestation projects that could be funded by joint implementation agreements with European nations

- Avoid deforestation process, funded by joint implementation and global carbon market

3. PLANNING for a COMMON TRANSBOUNDARY STRATEGY

Introduction to WWFs Project Management Standards

The scheme of WWF"s Conservation Project/Programme Cycle is presented in Fig.2

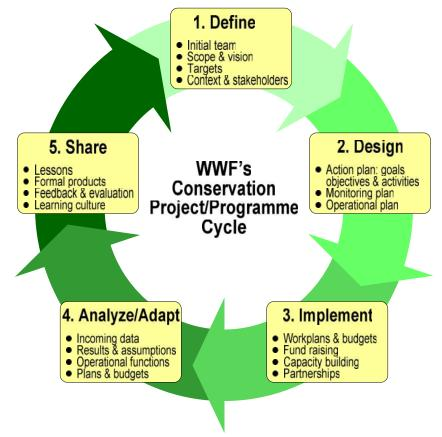


Fig.2. WWF's Conservation Project/Programme Cycle

Defining Conservation targets for the Transboundary Area

Note: Stakeholders were asked to focus on transboundary aspect: either geographically or a target that is relevant for both side because of future cooperation, knowledge or data exchange. A conservation target is, per definition, the key feature of the environment we want to conserve: an ecosystem, species or ecological process

3.1 CONSERVATION TARGETS for the transboundary region

The follow conservation targets for Maramuresh region have been identified:

- **Riverine/Floodplain forests**: endangered for clear cut, Forest ecosystems in river basin (main threats: logging, cutting causing floods), riparian ecosystems
- HCV grasslands : Alpine meadows: common values, preservation of endemic species

- Large Carnivores: (main threats: habitat fragmentation)
- HCVForests: important for ecological functions includes Old growth forests
- **Endangered species:** golden eagle, black grouse, bats, Danube salmon, European Mink: endangered by poaching
- **Ecological connectivity:** corridors, links between nature protection and other priority sites on both sides of the border
- Wetlands: Hydrological network/ Tisza ecosystem, main threat pollution

3.2 THREATS related to Conservation Targets

Tisza ecosystem:

Pollution: Hard waste, nutrients, pollution from mines (heavy metals) Habitat destruction Erosion Gravel extractions Land use changes, Hydropower infrastructure, bank enforcement – Habitat destruction (hydrology changes, flood regime changes) Unsustainable/illegal methods of fishing

High Conservation Value Forests (HCVFs):

Logging Fragmentation Bark beetle invasions Historical land use changes Forest fires Gaps and disparity in legislation Landscape scale conversion to secondary spruce and beech plantations

High Conservation Value (HCV) grasslands:

Rich biodiversity of natural meadows Climate change (temperate forest climbs up) Destruction of habitat by human (fire, trampling, unsustainable tourism) -cultural meadows: -abandonment: lack of grazing, mowing - Intensification Historical overgrazing (erosion)

Species/Connectivity:

Landscape Fragmentation/Destruction Disruption of food web Human wildlife conflict Poaching Pollution Geopolitical barriers

3.3 CONCEPTUAL MODEL

Conservation Targets and their threats were pulled together in a Draft Conceptual Model, which shows a simplified situational analysis of the regions most important Conservation Priorities. See Conceptual Model in Fig. 3.

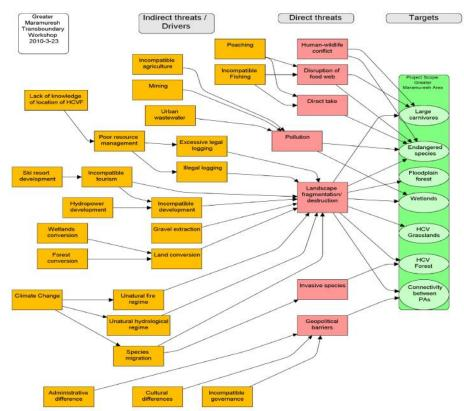


Fig.3. Conceptual Model on threats and targets of the Maramuresh transboundary region (UA-RO)

3.4 VISION

Brainstorm Vision:

- Ecologically pure Tisza river, clean water and abundance of fish
- Effective utilisation (without excessive pressure on nature) and balanced use of natural resources
- Ecological network developed, corridors connected
- Maintaining traditional ways of Livelihoods
- Appropriate legislation and effective enforcement
- Natural dynamics are maintained
- Rich biodiversity
- Living standards

- Resilient to future change
- High level of ecological culture
- Developed agricultural and eco-tourism

Draft Vision statement:

Possible version 1:

Maramuresh becomes a landscape dominated by nature, a wild matrix in which humans are not exceeding the carrying capacity of the area. Conservation and restoration of ecological processes, species and genetic diversity will produce a level of their situation before the 18th century.

Possible version 2:

Ecologically sustained Tisza river ecosystem with rich biodiversity, maintained natural processes and resilient to global challenge where humans find their space as part of this ecosystem

3.5 STRATEGIES

Strategies Brainstorm: Strategies in Bold were most voted for

- Explore participation in Carbon Markets (relates to HCV forest, restoration of floodplain forest)
- Harmonization of the legislation transboundary
- Ecological Education for local people, starting from schools/children gardens
- Law enforcement
- Development and stakeholder agreement for local and regional ecological network
- Create green peace affiliates
- Establishment of new protected areas
- Identifying HCV Forest and HCV grasslands
- Restoration of natural floodplain ecosystem to keep natural dynamics (natural water regime)
- Joint Management plan for the bordering areas Common understanding of the management
- Combined management for water management on the Tisza
- Development of transboundary touristic approach?
- Strategic Development of a transboundary Network: Action Plan for Upper Tisza: Establish clear map with natural priorities, Gap analysis of existing protected areas, holistic landscape approach and where we need corridors (for ecological network), then management at regional level, vision on how we can work together
- Preservation of traditional cultural values
- Build water treatment plants in each village/city
- Better control for industrial waste
- Better separate collection of waste in settlements
- Promote the use of Sustainable forestry practices

Most Votes:

To create a join management plan for the region

Management plan would address biological and socioeconomic issues, but not all stakeholders can participate in the process. Not enough experts in the room to discuss this. Barrier to good management is that stakeholders are not consulted. For the sake of the meeting, we decided to discuss:

Broad strategy for Nature Conservation for the region/join management for the transboundary region including the following aspects:

- Biodiversity conservation,
- Resources management,
- culture and tradition
- tourism,
- administrative capacity

3.6 Draft ACTIVITIES

for 2 aspects of the chosen "broad strategy for Nature Conservation for the transboundary region:

<u>A) Broad Strategy for Nature Conservation for Maramuresh Region: Cultural and</u> Traditional Activities :

What: Preserve traditional heritage despite modern traditions

Ethnical- cultural + historical heritage conservation in villages in border zone

Tourism and selling traditional handicrafts as a way to preserve traditions,

Draft (measurable) **Output:** Concept for Ethnical and transboundary cultural tourism as a tool to preserve traditions,

Possible Activities (as brainstormed by participants):

- Festival: more equal distribution of festivals
- Traditional holidays
- Markets
- Joint transboundary Markets
- Master class/schools traditional handicrafts, Atelier, School of crafts to renew all crafts we have: carpets, wood, etc...
- Establish green business support and development: rural tourism, local food, handicrafts. Maramuresh on Romanian side already has a brand in ecotourismpossible development of Maramuresh brand also in Ukraine: transboundary tourism start? Carpathian brand developed at the moment you need to create a demand to be economically sustainable: but you also need education on landscape scale. Train people to do this craft, for development of this work, not to bring tourists to the workshops, but workshops should be placed in the way of the tourists, so e.g. Centre of Europe. Other opinion: If we want promote area as attractive for tourists, we need to develop traditional areas, not just bring traditions into a few tourism centres
- List of Historical monuments- monitor and know the real state
- Promote culture and traditions
- Promotion of multiplication of network of traditional services Networking:

- Places of tourist attraction
- Transboundary list of ecotourism spots/services for the whole region and in both languages. Develop bigger number of such services, Hutsul tradition
- Produce the crafts locally (schools will help), so it is not "made in china" First teach young people and then produce it too on bigger level and market it, continuation needed, green business will help
- Lobbying for 50 km frontier zone (UA)

Risks/Barriers:

- UA visa for Romania hard to obtain
- Not enough successful models of green business?
- If we just promote traditions we can relate to eco-tourism aren't we missing out on other traditional lifestyle worth conservation like: highland sheep farming, traditional forest management?

B) <u>Broad Strategy for Nature Conservation in Maramuresh Region: Biodiversity</u> conservation

Output: Map of regional priority areas including existing PAs and areas that should be protected

Activities:

- 1) Gap analysis (what exists, what doesn't)- responsible for doing this in RO: park administration, in UA: museum of natural history
- 2) Compile biodiversity data layers from existing databases in RO: park admin, in UA: museum of natural history?
- 3) Collect primary data to address gaps- in RO: park admin, in UA: museum on natural history?
- Prioritize areas according to desired criteria (e.g through expert workshop) and/or decision support tools)- RO: park admin, UA: museum on natural history? Risks- Barriers:

Risks- Barriers:

Poor data/lack of data

Lack of cooperation + trust in data sharing

Low capacity

Lack of funding: funding with EU Neighbourhood programme, management administration proposal,

Must clarify which biodiversity features are included, what is the working scale.

3. 7. Thoughts on OBJECTIVES

Related to addressing funding issue:

How much does it cost to create Gap Analysis and compile biodiversity data? You need to consider all the areas to find the important ones

For a gap analysis: get at 2-4 person full time for a year to do this properly to coordinate this, contracting many others: communication and coordination and then one for GIS maps

Coarse filter Gap Analysis: info you have,

Then you can fine filter as you get data and money

We concluded that not the right people were present to discuss further on detailed objectives for the Strategy Output: Map of the priority areas. This has to be done in the future.

3.8 STAKEHOLDER ANALYSIS

Important Stakeholders mentioned by the participants:

- National Forest administration in RO (RNPA): more influence + impacted upon (own park and co finance project)
- State forestry enterprises UA: less influence, less impacted
- Research Institutions: top 2 groups: university, national academy of science, Protected Area (you need to make a group of it).
- Nature conservation office (Government): could provide a complete list of PAs, detailed data, database
- Environmental Agency:
- NGOs: e.g. WWF, Romanian Orthithological Society, Bat research society, Museum of natural science in Bucharest, Natural museum of Sziget,
- Landowners, (public information)
- Hunting and Fishing associations/Hunters
- Farmers
- Touristic structures will be impacted

3.9 RISK ANALYSIS AND RISK MITIGATION

Risk Analysis and Mitigation Strategies for Strategy Output: Map on priority Areas

Risk	Mitigation Strategy
Poor data	budget for primary data collection
	Revalidating data
	Work with Humboldt University on remote sensing
data	
Lack of trust and cooperation	involve them in project planning from beginning to
	build trust and share responsibility
	Partnerships and agreements with superiors
	Buy data outright
Low capacity (staff time and ski	ills) networking and long cooperation to gain all available
	capacity
	Adequate funds to pay researchers and data holders#
Lack of funding	EU Neighbourhood programme proposal
-	Maramuresh Nature Park administration proposal
Lack of funds for co financing	Identify NGOs linked to administration offices to get
	more funds
	Use WWF network to get matching funds

Unclear project plan clarify the project scope and boundaries, which biodiversity features should be included in gap analysis, and the scale of analysis

CONCLUSIONS

Since 2010 it was no substantial breakthrough on implementation of strategic planning with involvement of majority of main stakeholders, however certain steps have been realized like (1) summarizing previous transboundary work for the UA Carpathians; (2) successful WWF UA-RO project application of CBC Programme on bears migration; (3) several small scaled projects on old growth forests, ecological network and wetlands protection; (4) protected areas support, like for Gorgany NR and Carpathian NNP, on capacity building and tourism/ecological education development. The main obstacles prohibiting substantial improvement of practical cooperation between government authorities and civil society actors (NGOs, local stakeholders) are different approaches to biodiversity management and landscape use and very often a lack of willingness to identify common goals. In some cases it is also a lack of capacity both in governmental as well as non-governmental organizations. Long-term initiatives require stable management structure (coordinating organization and partners), and ensuring financial recourses as well as support at the regional, national and international level. The important role of WWF in the region can be identified in terms of preserving natural and cultural values and requires sufficient capacity and skills on communication, facilitation of a dialogue at different level (including stakeholders, NGOs, businesses, PAs etc) and an elaboration and implementation of projects through which ideas and visions can become reality through involving of all identified main stakeholders. Certain improvement on transboundary nature conservation activities in Maramuresh is highly needed due to exceptional value of the region for whole Carpathians and increasing amount of threats, which leading to the degradation of the region's natural heritage.